

 metro transit

# Ride Guide

Effective Sunday, August 23, 2020

(608)266-4466 | [mymetrobus.com](http://mymetrobus.com)

# ROUTE 2 MAP



# ROUTE 2

Weekday

West Transfer Point // North Transfer Point

ROUTE 2

From Route	West Transfer Point	Sheboygan & Eau Claire	University Bay & University	University & Breese	Main & Carroll	Johnson & Ingersoll	Fordem & McGuire	Sherman & Sherman Ter	North Transfer Point	To Route
	W	2	3	4	5	6	7	8	N	
-	5:35	5:41	5:50	5:58	6:08	6:13	-	6:16	6:21	20
51	6:00	6:06	6:15	6:23	6:35	6:42	6:46	-	6:51	21
52	6:30	6:36	6:45	6:53	7:05	7:12	-	7:16	7:21	22
51	7:00	7:06	7:15	7:23	7:35	7:42	7:46	-	7:51	21
52	7:30	7:36	7:45	7:53	8:05	8:12	-	8:16	8:21	22
51	8:00	8:06	8:15	8:23	8:35	8:42	8:46	-	8:51	21
07	8:30	8:36	8:45	8:53	9:05	9:12	-	9:16	9:21	22
51	9:00	9:06	9:15	9:23	9:35	9:42	9:46	-	9:51	21
52	9:30	9:36	9:45	9:53	10:05	10:12	-	10:16	10:21	22
51	10:00	10:06	10:15	10:23	10:35	10:42	10:46	-	10:51	21
52	10:30	10:36	10:45	10:53	11:05	11:12	-	11:16	11:21	22
51	11:00	11:06	11:15	11:23	11:35	11:42	11:46	-	11:51	21
52	11:30	11:36	11:45	11:53	12:05	12:12	-	12:16	12:21	22
51	12:00	12:06	12:15	12:23	12:35	12:42	12:46	-	12:51	21
52	12:30	12:36	12:45	12:53	1:05	1:12	-	1:16	1:21	22
51	1:00	1:06	1:15	1:23	1:35	1:42	1:46	-	1:51	21
52	1:30	1:36	1:45	1:53	2:05	2:12	-	2:16	2:21	22
51	2:00	2:06	2:15	2:23	2:35	2:42	2:46	-	2:51	21
52	2:30	2:36	2:45	2:53	3:05	3:12	-	3:16	3:21	-
51	3:00	3:06	3:15	3:23	3:35	3:42	3:46	-	3:51	21
52	3:30	3:36	3:45	3:53	4:05	4:12	-	4:16	4:21	22
51	4:00	4:06	4:15	4:23	4:35	4:42	4:46	-	4:51	21
52	4:30	4:36	4:45	4:53	5:05	5:12	-	5:16	5:21	22
51	5:00	5:06	5:15	5:23	5:35	5:42	5:46	-	5:51	21
52	5:30	5:36	5:45	5:53	6:05	6:12	-	6:16	6:21	22
51	6:00	6:06	6:15	6:23	6:35	6:42	6:46	-	6:51	21
52	6:30	6:36	6:45	6:53	7:05	7:12	-	7:16	7:21	22
51	7:00	7:06	7:15	7:23	7:35	7:42	7:46	-	7:51	21
52	7:30	7:36	7:45	7:53	8:05	8:12	-	8:16	8:21	22
51	8:00	8:06	8:15	8:23	8:35	8:42	8:46	-	8:51	21
52	8:30	8:36	8:45	8:53	9:05	9:12	-	9:16	9:21	22
51	9:00	9:06	9:15	9:23	9:35	9:42	9:46	-	9:51	21
52	9:30	9:36	9:45	9:53	10:05	10:12	-	10:16	10:21	17
06	10:00	10:05	10:13	10:20	10:31	10:37	10:40	-	10:45	-
52	10:30	10:35	10:43	10:50	11:01	11:07	-	11:10	11:15	-
51	11:00	11:05	11:12	11:18	11:26	-	-	-	-	-

# ROUTE 2

## ROUTE 2

Weekday

North Transfer Point // West Transfer Point

From Route	North Transfer Point	Sherman & Sherman Ter	Fordem & McGuire	Gorham & Ingersoll	Mifflin & Pinckney	University & Park	Highland & University	Sheboygan & Eau Claire	West Transfer Point	To Route
	<b>N</b>	8	7	6	5	4	3	2	<b>W</b>	
22	5:12	-	5:17	5:21	5:27	5:34	5:40	5:52	5:57	52
-	5:42	-	5:47	5:51	5:57	6:04	6:10	6:22	6:27	51
21	6:00	6:06	-	6:10	6:17	6:25	6:32	6:45	6:51	52
21	6:30	-	6:35	6:40	6:47	6:55	7:02	7:15	7:21	51
22	7:00	7:06	-	7:10	7:17	7:25	7:32	7:45	7:51	52
21	7:30	-	7:35	7:40	7:47	7:55	8:02	8:15	8:21	51
22	8:00	8:06	-	8:10	8:17	8:25	8:32	8:45	8:51	52
21	8:30	-	8:35	8:40	8:47	8:55	9:02	9:15	9:21	51
22	9:00	9:06	-	9:10	9:17	9:25	9:32	9:45	9:51	52
21	9:30	-	9:35	9:40	9:47	9:55	10:02	10:15	10:21	51
22	10:00	10:06	-	10:10	10:17	10:25	10:32	10:45	10:51	52
21	10:30	-	10:35	10:40	10:47	10:55	11:02	11:15	11:21	51
22	11:00	11:06	-	11:10	11:17	11:25	11:32	11:45	11:51	52
21	11:30	-	11:35	11:40	11:47	11:55	<b>12:02</b>	<b>12:15</b>	<b>12:21</b>	51
22	<b>12:00</b>	<b>12:06</b>	-	<b>12:10</b>	<b>12:17</b>	<b>12:25</b>	<b>12:32</b>	<b>12:45</b>	<b>12:51</b>	52
21	<b>12:30</b>	-	<b>12:35</b>	<b>12:40</b>	<b>12:47</b>	<b>12:55</b>	<b>1:02</b>	<b>1:15</b>	<b>1:21</b>	51
22	<b>1:00</b>	<b>1:06</b>	-	<b>1:10</b>	<b>1:17</b>	<b>1:25</b>	<b>1:32</b>	<b>1:45</b>	<b>1:51</b>	52
21	<b>1:30</b>	-	<b>1:35</b>	<b>1:40</b>	<b>1:47</b>	<b>1:55</b>	<b>2:02</b>	<b>2:15</b>	<b>2:21</b>	-
-	<b>2:00</b>	<b>2:06</b>	-	<b>2:10</b>	<b>2:17</b>	<b>2:25</b>	<b>2:32</b>	<b>2:45</b>	<b>2:51</b>	52
21	<b>2:30</b>	-	<b>2:35</b>	<b>2:40</b>	<b>2:47</b>	<b>2:55</b>	<b>3:02</b>	<b>3:15</b>	<b>3:21</b>	-
-	<b>3:00</b>	<b>3:06</b>	-	<b>3:10</b>	<b>3:17</b>	<b>3:25</b>	<b>3:32</b>	<b>3:45</b>	<b>3:51</b>	52
-	<b>3:30</b>	-	<b>3:35</b>	<b>3:40</b>	<b>3:47</b>	<b>3:55</b>	<b>4:02</b>	<b>4:15</b>	<b>4:21</b>	51
22	<b>4:00</b>	<b>4:06</b>	-	<b>4:10</b>	<b>4:17</b>	<b>4:25</b>	<b>4:32</b>	<b>4:45</b>	<b>4:51</b>	52
21	<b>4:30</b>	-	<b>4:35</b>	<b>4:40</b>	<b>4:47</b>	<b>4:55</b>	<b>5:02</b>	<b>5:15</b>	<b>5:21</b>	51
22	<b>5:00</b>	<b>5:06</b>	-	<b>5:10</b>	<b>5:17</b>	<b>5:25</b>	<b>5:32</b>	<b>5:45</b>	<b>5:51</b>	52
21	<b>5:30</b>	-	<b>5:35</b>	<b>5:40</b>	<b>5:47</b>	<b>5:55</b>	<b>6:02</b>	<b>6:15</b>	<b>6:21</b>	51
22	<b>6:00</b>	<b>6:06</b>	-	<b>6:10</b>	<b>6:17</b>	<b>6:25</b>	<b>6:32</b>	<b>6:45</b>	<b>6:51</b>	52
21	<b>6:30</b>	-	<b>6:35</b>	<b>6:40</b>	<b>6:47</b>	<b>6:55</b>	<b>7:02</b>	<b>7:15</b>	<b>7:21</b>	51
22	<b>7:00</b>	<b>7:06</b>	-	<b>7:10</b>	<b>7:17</b>	<b>7:25</b>	<b>7:32</b>	<b>7:45</b>	<b>7:51</b>	52
21	<b>7:30</b>	-	<b>7:35</b>	<b>7:40</b>	<b>7:47</b>	<b>7:55</b>	<b>8:02</b>	<b>8:15</b>	<b>8:21</b>	51
22	<b>8:00</b>	<b>8:06</b>	-	<b>8:10</b>	<b>8:17</b>	<b>8:25</b>	<b>8:32</b>	<b>8:45</b>	<b>8:51</b>	52
21	<b>8:30</b>	-	<b>8:35</b>	<b>8:40</b>	<b>8:47</b>	<b>8:55</b>	<b>9:02</b>	<b>9:15</b>	<b>9:21</b>	51
22	<b>9:00</b>	<b>9:06</b>	-	<b>9:10</b>	<b>9:17</b>	<b>9:25</b>	<b>9:32</b>	<b>9:45</b>	<b>9:51</b>	18
21	<b>9:30</b>	-	<b>9:35</b>	<b>9:40</b>	<b>9:47</b>	<b>9:55</b>	<b>10:02</b>	<b>10:15</b>	<b>10:21</b>	51
22	<b>10:00</b>	<b>10:04</b>	-	<b>10:08</b>	<b>10:15</b>	<b>10:22</b>	<b>10:30</b>	<b>10:42</b>	<b>10:47</b>	50
21	<b>10:30</b>	-	<b>10:34</b>	<b>10:38</b>	<b>10:45</b>	<b>10:52</b>	<b>11:00</b>	<b>11:12</b>	<b>11:17</b>	-

# ROUTE 2

Weekend / Holiday

West Transfer Point // North Transfer Point

ROUTE 2

From Route	West Transfer Point	Sheboygan & Eau Claire	University Bay & University	University & Breese	Main & Carroll	Johnson & Ingersoll	Fordem & McGuire	Sherman & Sherman Ter	North Transfer Point	To Route
	<b>W</b>	<b>2</b>	<b>3</b>	<b>4</b>	<b>5</b>	<b>6</b>	<b>7</b>	<b>8</b>	<b>N</b>	
18	6:30	6:36	6:45	6:53	7:05	7:12	-	7:16	7:21	22
51	7:00	7:06	7:15	7:23	7:35	7:42	7:46	-	7:51	21
50	7:30	7:36	7:45	7:53	8:05	8:12	-	8:16	8:21	22
51	8:00	8:06	8:15	8:23	8:35	8:42	8:46	-	8:51	21
50	8:30	8:36	8:45	8:53	9:05	9:12	-	9:16	9:21	22
51	9:00	9:06	9:15	9:23	9:35	9:42	9:46	-	9:51	21
50	9:30	9:36	9:45	9:53	10:05	10:12	-	10:16	10:21	22
51	10:00	10:06	10:15	10:23	10:35	10:42	10:46	-	10:51	21
50	10:30	10:36	10:45	10:53	11:05	11:12	-	11:16	11:21	22
51	11:00	11:06	11:15	11:23	11:35	11:42	11:46	-	11:51	21
50	11:30	11:36	11:45	11:53	12:05	12:12	-	12:16	12:21	22
51	12:00	12:06	12:15	12:23	12:35	12:42	12:46	-	12:51	21
50	12:30	12:36	12:45	12:53	1:05	1:12	-	1:16	1:21	-
51	1:00	1:06	1:15	1:23	1:35	1:42	1:46	-	1:51	21
N	1:30	1:36	1:45	1:53	2:05	2:12	-	2:16	2:21	22
51	2:00	2:06	2:15	2:23	2:35	2:42	2:46	-	2:51	21
50	2:30	2:36	2:45	2:53	3:05	3:12	-	3:16	3:21	-
51	3:00	3:06	3:15	3:23	3:35	3:42	3:46	-	3:51	-
50	3:30	3:36	3:45	3:53	4:05	4:12	-	4:16	4:21	22
51	4:00	4:06	4:15	4:23	4:35	4:42	4:46	-	4:51	21
50	4:30	4:36	4:45	4:53	5:05	5:12	-	5:16	5:21	22
51	5:00	5:06	5:15	5:23	5:35	5:42	5:46	-	5:51	21
50	5:30	5:36	5:45	5:53	6:05	6:12	-	6:16	6:21	22
51	6:00	6:06	6:15	6:23	6:35	6:42	6:46	-	6:51	21
50	6:30	6:36	6:45	6:53	7:05	7:12	-	7:16	7:21	22
51	7:00	7:06	7:15	7:23	7:35	7:42	7:46	-	7:51	21
50	7:30	7:36	7:45	7:53	8:05	8:12	-	8:16	8:21	22
51	8:00	8:06	8:15	8:23	8:35	8:42	8:46	-	8:51	21
50	8:30	8:36	8:45	8:53	9:05	9:12	-	9:16	9:21	22
51	9:00	9:06	9:15	9:23	9:35	9:42	9:46	-	9:51	21
50	9:30	9:36	9:45	9:53	10:05	10:12	-	10:16	10:21	22
51	10:00	10:05	10:13	10:20	10:31	10:37	10:40	-	10:45	-
18	10:30	10:35	10:43	10:50	11:01	11:07	-	11:10	11:15	-
51	11:00	11:05	11:12	11:18	11:26	-	-	-	-	-

Trip is NOT operated on Holidays

# ROUTE 2

## ROUTE 2

Weekend / Holiday

North Transfer Point // West Transfer Point

From Route	North Transfer Point	Sherman & Sherman Ter	Fordem & McGuire	Gorham & Ingersoll	Mifflin & Pinckney	University & Park	Highland & University	Sheboygan & Eau Claire	West Transfer Point	To Route
	N	8	7	6	5	4	3	2	W	
22	6:12	-	6:17	6:21	6:27	6:34	6:40	6:52	6:57	50
21	6:30	-	6:35	6:40	6:47	6:55	7:02	7:15	7:21	51
22	7:00	7:06	-	7:10	7:17	7:25	7:32	7:45	7:51	50
21	7:30	-	7:35	7:40	7:47	7:55	8:02	8:15	8:21	51
22	8:00	8:06	-	8:10	8:17	8:25	8:32	8:45	8:51	50
21	8:30	-	8:35	8:40	8:47	8:55	9:02	9:15	9:21	51
22	9:00	9:06	-	9:10	9:17	9:25	9:32	9:45	9:51	50
21	9:30	-	9:35	9:40	9:47	9:55	10:02	10:15	10:21	51
22	10:00	10:06	-	10:10	10:17	10:25	10:32	10:45	10:51	50
21	10:30	-	10:35	10:40	10:47	10:55	11:02	11:15	11:21	51
22	11:00	11:06	-	11:10	11:17	11:25	11:32	11:45	11:51	50
21	11:30	-	11:35	11:40	11:47	11:55	<b>12:02</b>	<b>12:15</b>	<b>12:21</b>	51
22	<b>12:00</b>	<b>12:06</b>	-	<b>12:10</b>	<b>12:17</b>	<b>12:25</b>	<b>12:32</b>	<b>12:45</b>	<b>12:51</b>	50
21	<b>12:30</b>	-	<b>12:35</b>	<b>12:40</b>	<b>12:47</b>	<b>12:55</b>	1:02	1:15	1:21	51
22	1:00	1:06	-	1:10	1:17	1:25	1:32	1:45	1:51	50
21	1:30	-	1:35	1:40	1:47	1:55	2:02	2:15	2:21	51
22	2:00	2:06	-	2:10	2:17	2:25	2:32	2:45	2:51	50
21	2:30	-	2:35	2:40	2:47	2:55	3:02	3:15	3:21	-
22	3:00	3:06	-	3:10	3:17	3:25	3:32	3:45	3:51	50
-	3:30	-	3:35	3:40	3:47	3:55	4:02	4:15	4:21	51
22	4:00	4:06	-	4:10	4:17	4:25	4:32	4:45	4:51	50
21	4:30	-	4:35	4:40	4:47	4:55	5:02	5:15	5:21	51
22	5:00	5:06	-	5:10	5:17	5:25	5:32	5:45	5:51	50
21	5:30	-	5:35	5:40	5:47	5:55	6:02	6:15	6:21	51
22	6:00	6:06	-	6:10	6:17	6:25	6:32	6:45	6:51	50
21	6:30	-	6:35	6:40	6:47	6:55	7:02	7:15	7:21	51
22	7:00	7:06	-	7:10	7:17	7:25	7:32	7:45	7:51	50
21	7:30	-	7:35	7:40	7:47	7:55	8:02	8:15	8:21	51
22	8:00	8:06	-	8:10	8:17	8:25	8:32	8:45	8:51	50
21	8:30	-	8:35	8:40	8:47	8:55	9:02	9:15	9:21	51
22	9:00	9:06	-	9:10	9:17	9:25	9:32	9:45	9:51	50
21	9:30	-	9:35	9:40	9:47	9:55	10:02	10:15	10:21	18
22	10:00	10:04	-	10:08	10:15	10:22	10:30	10:42	10:47	-
21	10:30	-	10:34	10:38	10:45	10:52	11:00	11:12	11:17	-

Trip is NOT operated on Holidays

# ROUTE 4 MAP



# ROUTE 4

## ROUTE 4

Weekday

South Transfer Point // North Transfer Point

From Route	South Transfer Point	Park & Fish Hatch	Johnson & Park	Main & Carroll	Jenifer & Ingersoll	Winnebago & Atwood	East Wash & Oak	North Transfer Point	To Route
-	5:20	5:26	5:32	5:39	5:44	5:48	5:52	5:57	04
05	6:00	6:07	6:16	6:25	6:32	6:36	6:42	6:50	04
-	6:30	6:37	6:46	6:55	7:02	7:06	7:12	7:20	20
18	7:00	7:07	7:16	7:25	7:32	7:36	7:42	7:50	04
04	7:30	7:37	7:46	7:55	8:02	8:06	8:12	8:20	20
18	8:00	8:07	8:16	8:25	8:32	8:36	8:42	8:50	04
04	8:30	8:37	8:46	8:55	9:02	9:06	9:12	9:20	20
18	9:00	9:07	9:16	9:25	9:32	9:36	9:42	9:50	04
04	9:30	9:37	9:46	9:55	10:02	10:06	10:12	10:20	-
18	10:00	10:07	10:16	10:25	10:32	10:36	10:42	10:50	04
04	10:30	10:37	10:46	10:55	11:02	11:06	11:12	11:20	20
18	11:00	11:07	11:16	11:25	11:32	11:36	11:42	11:50	04
-	11:30	11:37	11:46	11:55	12:02	12:06	12:12	12:20	20
18	12:00	12:07	12:16	12:25	12:32	12:36	12:42	12:50	04
04	12:30	12:37	12:46	12:55	1:02	1:06	1:12	1:20	20
18	1:00	1:07	1:16	1:25	1:32	1:36	1:42	1:50	04
04	1:30	1:37	1:46	1:55	2:02	2:06	2:12	2:20	-
18	2:00	2:07	2:16	2:25	2:32	2:36	2:42	2:50	-
04	2:30	2:37	2:46	2:55	3:02	3:06	3:12	3:20	20
-	3:00	3:07	3:16	3:25	3:32	3:36	3:42	3:50	04
04	3:30	3:37	3:46	3:55	4:02	4:06	4:12	4:20	20
18	4:00	4:07	4:16	4:25	4:32	4:36	4:42	4:50	04
04	4:30	4:37	4:46	4:55	5:02	5:06	5:12	5:20	20
18	5:00	5:07	5:16	5:25	5:32	5:36	5:42	5:50	04
04	5:30	5:37	5:46	5:55	6:02	6:06	6:12	6:20	20
18	6:00	6:07	6:16	6:25	6:32	6:36	6:42	6:50	04
18	7:00	7:07	7:16	7:25	7:32	7:36	7:42	7:50	04
18	8:00	8:07	8:16	8:25	8:32	8:36	8:42	8:50	04
18	9:00	9:07	9:16	9:25	9:32	9:36	9:42	9:50	04
18	10:00	10:06	10:14	10:23	10:29	10:33	10:37	10:42	-



# ROUTE 4

Weekday

North Transfer Point // South Transfer Point

From Route	North Transfer Point	East Wash & Oak	Winnebago & Atwood	Jenifer & Ingersoll	Mifflin & Pinckney	University & Park	Park & Erin	South Transfer Point	To Route
-	5:20	5:26	5:30	5:34	5:40	5:46	5:51	5:56	18
04	6:00	6:06	6:11	6:16	6:25	6:34	6:41	6:50	18
-	6:30	6:36	6:41	6:46	6:55	7:04	7:11	7:20	04
04	7:00	7:06	7:11	7:16	7:25	7:34	7:41	7:50	18
20	7:30	7:36	7:41	7:46	7:55	8:04	8:11	8:20	04
04	8:00	8:06	8:11	8:16	8:25	8:34	8:41	8:50	18
20	8:30	8:36	8:41	8:46	8:55	9:04	9:11	9:20	04
04	9:00	9:06	9:11	9:16	9:25	9:34	9:41	9:50	18
20	9:30	9:36	9:41	9:46	9:55	10:04	10:11	10:20	04
04	10:00	10:06	10:11	10:16	10:25	10:34	10:41	10:50	18
20	10:30	10:36	10:41	10:46	10:55	11:04	11:11	11:20	-
04	11:00	11:06	11:11	11:16	11:25	11:34	11:41	11:50	18
20	11:30	11:36	11:41	11:46	11:55	12:04	12:11	12:20	04
04	12:00	12:06	12:11	12:16	12:25	12:34	12:41	12:50	18
20	12:30	12:36	12:41	12:46	12:55	1:04	1:11	1:20	04
04	1:00	1:06	1:11	1:16	1:25	1:34	1:41	1:50	18
20	1:30	1:36	1:41	1:46	1:55	2:04	2:11	2:20	04
04	2:00	2:06	2:11	2:16	2:25	2:34	2:41	2:50	-
20	2:30	2:36	2:41	2:46	2:55	3:04	3:11	3:20	04
-	3:00	3:06	3:11	3:16	3:25	3:34	3:41	3:50	18
20	3:30	3:36	3:41	3:46	3:55	4:04	4:11	4:20	04
04	4:00	4:06	4:11	4:16	4:25	4:34	4:41	4:50	18
20	4:30	4:36	4:41	4:46	4:55	5:04	5:11	5:20	04
04	5:00	5:06	5:11	5:16	5:25	5:34	5:41	5:50	18
20	5:30	5:36	5:41	5:46	5:55	6:04	6:11	6:20	-
04	6:00	6:06	6:11	6:16	6:25	6:34	6:41	6:50	18
04	7:00	7:06	7:11	7:16	7:25	7:34	7:41	7:50	18
04	8:00	8:06	8:11	8:16	8:25	8:34	8:41	8:50	18
04	9:00	9:06	9:11	9:16	9:25	9:34	9:41	9:50	18
04	10:00	10:05	10:10	10:15	10:24	10:33	10:40	10:49	-

ROUTE 4

# ROUTE 4

## ROUTE 4

Weekend / Holiday

South Transfer Point // North Transfer Point

From Route	South Transfer Point	Park & Fish Hatch	Johnson & Park	Main & Carroll	Jenifer & Ingersoll	Winnebago & Atwood	East Wash & Oak	North Transfer Point	To Route
	<b>S</b>	2	3	<b>4</b>	5	6	7	<b>N</b>	
-	6:11	6:18	6:26	6:34	6:40	6:45	6:50	6:56	04
18	7:00	7:07	7:16	7:25	7:32	7:36	7:42	7:50	04
18	8:00	8:07	8:16	8:25	8:32	8:36	8:42	8:50	04
18	9:00	9:07	9:16	9:25	9:32	9:36	9:42	9:50	04
18	10:00	10:07	10:16	10:25	10:32	10:36	10:42	10:50	04
18	11:00	11:07	11:16	11:25	11:32	11:36	11:42	11:50	04
18	<b>12:00</b>	<b>12:07</b>	<b>12:16</b>	<b>12:25</b>	<b>12:32</b>	<b>12:36</b>	<b>12:42</b>	<b>12:50</b>	04
18	1:00	1:07	1:16	1:25	1:32	1:36	1:42	1:50	04
18	2:00	2:07	2:16	2:25	2:32	2:36	2:42	2:50	04
18	3:00	3:07	3:16	3:25	3:32	3:36	3:42	3:50	-
18	4:00	4:07	4:16	4:25	4:32	4:36	4:42	4:50	04
18	5:00	5:07	5:16	5:25	5:32	5:36	5:42	5:50	04
18	6:00	6:07	6:16	6:25	6:32	6:36	6:42	6:50	04
18	7:00	7:07	7:16	7:25	7:32	7:36	7:42	7:50	04
18	8:00	8:07	8:16	8:25	8:32	8:36	8:42	8:50	04
18	9:00	9:07	9:16	9:25	9:32	9:36	9:42	9:50	20
18	10:00	10:06	10:14	10:23	10:29	10:33	10:37	10:42	-

Trip is NOT operated on Holidays

## ROUTE 4

Weekend / Holiday

North Transfer Point // South Transfer Point

From Route	North Transfer Point	East Wash & Oak	Winnebago & Atwood	Jenifer & Ingersoll	Mifflin & Pinckney	University & Park	Park & Erin	South Transfer Point	To Route
	<b>N</b>	7	6	5	<b>4</b>	3	2	<b>S</b>	
21	6:12	6:17	6:21	6:26	6:34	6:43	6:49	6:56	18
04	7:00	7:06	7:11	7:16	7:25	7:34	7:41	7:50	18
04	8:00	8:06	8:11	8:16	8:25	8:34	8:41	8:50	18
04	9:00	9:06	9:11	9:16	9:25	9:34	9:41	9:50	18
04	10:00	10:06	10:11	10:16	10:25	10:34	10:41	10:50	18
04	11:00	11:06	11:11	11:16	11:25	11:34	11:41	11:50	18
04	<b>12:00</b>	<b>12:06</b>	<b>12:11</b>	<b>12:16</b>	<b>12:25</b>	<b>12:34</b>	<b>12:41</b>	<b>12:50</b>	18
04	1:00	1:06	1:11	1:16	1:25	1:34	1:41	1:50	18
04	2:00	2:06	2:11	2:16	2:25	2:34	2:41	2:50	-
04	3:00	3:06	3:11	3:16	3:25	3:34	3:41	3:50	18
-	4:00	4:06	4:11	4:16	4:25	4:34	4:41	4:50	18
04	5:00	5:06	5:11	5:16	5:25	5:34	5:41	5:50	18
04	6:00	6:06	6:11	6:16	6:25	6:34	6:41	6:50	18
04	7:00	7:06	7:11	7:16	7:25	7:34	7:41	7:50	18
04	8:00	8:06	8:11	8:16	8:25	8:34	8:41	8:50	18
04	9:00	9:06	9:11	9:16	9:25	9:34	9:41	9:50	18
20	10:00	10:05	10:10	10:15	10:24	10:33	10:40	10:49	-

Trip is NOT operated on Holidays

# ROUTE 5 MAP



# ROUTE 5

## ROUTE 5

Weekday

South Transfer Point // East Transfer Point

From Route	South Transfer Point	Park & Fish Hatch	Main & Carroll	Johnson Ingersoll	North & Mifflin	East Transfer Point	To Route
	<b>S</b>	2	3	4	5	<b>E</b>	
-	5:34	5:40	5:50	5:58	6:04	6:10	32
-	6:04	6:10	6:20	6:28	6:34	6:40	39
18	6:30	6:36	6:46	6:54	7:00	7:06	32
05	7:00	7:06	7:16	7:24	7:30	7:36	39
18	7:30	7:36	7:46	7:54	8:00	8:06	32
05	8:00	8:06	8:16	8:24	8:30	8:36	39
18	8:30	8:36	8:46	8:54	9:00	9:06	32
05	9:00	9:06	9:16	9:24	9:30	9:36	39
18	9:30	9:36	9:46	9:54	10:00	10:06	32
05	10:00	10:06	10:16	10:24	10:30	10:36	39
18	10:30	10:36	10:46	10:54	11:00	11:06	32
05	11:00	11:06	11:16	11:24	11:30	11:36	39
18	11:30	11:36	11:46	11:54	<b>12:00</b>	<b>12:06</b>	32
05	<b>12:00</b>	<b>12:06</b>	<b>12:16</b>	<b>12:24</b>	<b>12:30</b>	<b>12:36</b>	39
18	<b>12:30</b>	<b>12:36</b>	<b>12:46</b>	<b>12:54</b>	1:00	1:06	-
05	1:00	1:06	1:16	1:24	1:30	1:36	39
18	1:30	1:36	1:46	1:54	2:00	2:06	32
-	2:00	2:06	2:16	2:24	2:30	2:36	39
18	2:30	2:36	2:46	2:54	3:00	3:06	-
05	3:00	3:06	3:16	3:24	3:30	3:36	39
18	3:30	3:36	3:46	3:54	4:00	4:06	32
05	4:00	4:06	4:16	4:24	4:30	4:36	39
18	4:30	4:36	4:46	4:54	5:00	5:06	32
05	5:00	5:06	5:16	5:24	5:30	5:36	39
18	5:30	5:36	5:46	5:54	6:00	6:06	32
05	6:00	6:05	6:15	6:21	6:27	6:33	-
18	6:30	6:35	6:45	6:51	6:57	7:03	32
18	7:30	7:35	7:45	7:51	7:57	8:03	32
18	8:30	8:35	8:45	8:51	8:57	9:03	32
18	9:30	9:35	9:45	9:51	9:57	10:03	17
30	10:30	10:35	10:45	10:51	10:57	11:03	-
40	10:58	11:03	11:12	-	-	-	-

# ROUTE 5

Weekday

East Transfer Point // South Transfer Point

From Route	East Transfer Point	North & East Wash	Gorham & Ingersoll	Mifflin & Pinckney	Park & Erin	South Transfer Point	To Route
→	<b>E</b>	5	4	3	2	<b>S</b>	→
-	5:25	5:30	5:37	5:42	5:49	5:56	04
-	5:55	6:00	6:07	6:12	6:19	6:26	18
16	6:15	6:21	6:29	6:35	6:44	6:51	05
32	6:45	6:51	6:59	7:05	7:14	7:21	18
39	7:15	7:21	7:29	7:35	7:44	7:51	05
32	7:45	7:51	7:59	8:05	8:14	8:21	18
39	8:15	8:21	8:29	8:35	8:44	8:51	05
32	8:45	8:51	8:59	9:05	9:14	9:21	18
39	9:15	9:21	9:29	9:35	9:44	9:51	05
32	9:45	9:51	9:59	10:05	10:14	10:21	18
-	10:15	10:21	10:29	10:35	10:44	10:51	05
32	10:45	10:51	10:59	11:05	11:14	11:21	18
39	11:15	11:21	11:29	11:35	11:44	11:51	05
32	11:45	11:51	11:59	<b>12:05</b>	<b>12:14</b>	<b>12:21</b>	18
39	<b>12:15</b>	<b>12:21</b>	<b>12:29</b>	<b>12:35</b>	<b>12:44</b>	<b>12:51</b>	05
32	<b>12:45</b>	<b>12:51</b>	<b>12:59</b>	<b>1:05</b>	<b>1:14</b>	<b>1:21</b>	18
39	<b>1:15</b>	<b>1:21</b>	<b>1:29</b>	<b>1:35</b>	<b>1:44</b>	<b>1:51</b>	-
32	<b>1:45</b>	<b>1:51</b>	<b>1:59</b>	<b>2:05</b>	<b>2:14</b>	<b>2:21</b>	18
39	<b>2:15</b>	<b>2:21</b>	<b>2:29</b>	<b>2:35</b>	<b>2:44</b>	<b>2:51</b>	05
32	<b>2:45</b>	<b>2:51</b>	<b>2:59</b>	<b>3:05</b>	<b>3:14</b>	<b>3:21</b>	-
39	<b>3:15</b>	<b>3:21</b>	<b>3:29</b>	<b>3:35</b>	<b>3:44</b>	<b>3:51</b>	05
32	<b>3:45</b>	<b>3:51</b>	<b>3:59</b>	<b>4:05</b>	<b>4:14</b>	<b>4:21</b>	18
39	<b>4:15</b>	<b>4:21</b>	<b>4:29</b>	<b>4:35</b>	<b>4:44</b>	<b>4:51</b>	05
32	<b>4:45</b>	<b>4:51</b>	<b>4:59</b>	<b>5:05</b>	<b>5:14</b>	<b>5:21</b>	18
39	<b>5:15</b>	<b>5:21</b>	<b>5:29</b>	<b>5:35</b>	<b>5:44</b>	<b>5:51</b>	05
32	<b>5:45</b>	<b>5:51</b>	<b>5:59</b>	<b>6:05</b>	<b>6:14</b>	<b>6:21</b>	18
32	<b>6:45</b>	<b>6:51</b>	<b>6:58</b>	<b>7:04</b>	<b>7:11</b>	<b>7:18</b>	18
32	<b>7:45</b>	<b>7:51</b>	<b>7:58</b>	<b>8:04</b>	<b>8:11</b>	<b>8:18</b>	18
32	<b>8:45</b>	<b>8:51</b>	<b>8:58</b>	<b>9:04</b>	<b>9:11</b>	<b>9:18</b>	18
32	<b>9:45</b>	<b>9:51</b>	<b>9:58</b>	<b>10:04</b>	<b>10:11</b>	<b>10:18</b>	18
32	<b>10:45</b>	<b>10:51</b>	<b>10:57</b>	<b>11:03</b>	<b>11:10</b>	<b>11:15</b>	-

ROUTE 5

# ROUTE 5

## ROUTE 5

Weekend / Holiday

South Transfer Point // East Transfer Point

From Route	South Transfer Point	Park & Fish Hatch	Main & Carroll	Johnson Ingersoll	North & Mifflin	East Transfer Point	To Route
	<b>S</b>	2	3	4	5	<b>E</b>	
-	6:04	6:10	6:20	6:28	6:34	6:40	05
40	6:30	6:36	6:46	6:54	7:00	7:06	32
18	7:30	7:36	7:46	7:54	8:00	8:06	32
18	8:30	8:36	8:46	8:54	9:00	9:06	32
18	9:30	9:36	9:46	9:54	10:00	10:06	32
18	10:30	10:36	10:46	10:54	11:00	11:06	32
18	11:30	11:36	11:46	11:54	<b>12:00</b>	<b>12:06</b>	32
18	<b>12:30</b>	<b>12:36</b>	<b>12:46</b>	<b>12:54</b>	<b>1:00</b>	<b>1:06</b>	32
18	<b>1:30</b>	<b>1:36</b>	<b>1:46</b>	<b>1:54</b>	<b>2:00</b>	<b>2:06</b>	32
18	<b>2:30</b>	<b>2:36</b>	<b>2:46</b>	<b>2:54</b>	<b>3:00</b>	<b>3:06</b>	-
18	<b>3:30</b>	<b>3:36</b>	<b>3:46</b>	<b>3:54</b>	<b>4:00</b>	<b>4:06</b>	32
18	<b>4:30</b>	<b>4:36</b>	<b>4:46</b>	<b>4:54</b>	<b>5:00</b>	<b>5:06</b>	32
18	<b>5:30</b>	<b>5:36</b>	<b>5:46</b>	<b>5:54</b>	<b>6:00</b>	<b>6:06</b>	32
18	<b>6:30</b>	<b>6:35</b>	<b>6:45</b>	<b>6:51</b>	<b>6:57</b>	<b>7:03</b>	32
18	<b>7:30</b>	<b>7:35</b>	<b>7:45</b>	<b>7:51</b>	<b>7:57</b>	<b>8:03</b>	32
18	<b>8:30</b>	<b>8:35</b>	<b>8:45</b>	<b>8:51</b>	<b>8:57</b>	<b>9:03</b>	32
18	<b>9:30</b>	<b>9:35</b>	<b>9:45</b>	<b>9:51</b>	<b>9:57</b>	<b>10:03</b>	32
05	<b>10:30</b>	<b>10:35</b>	<b>10:45</b>	<b>10:51</b>	<b>10:57</b>	<b>11:03</b>	-
40	<b>10:58</b>	<b>11:03</b>	<b>11:12</b>	-	-	-	-

## ROUTE 5

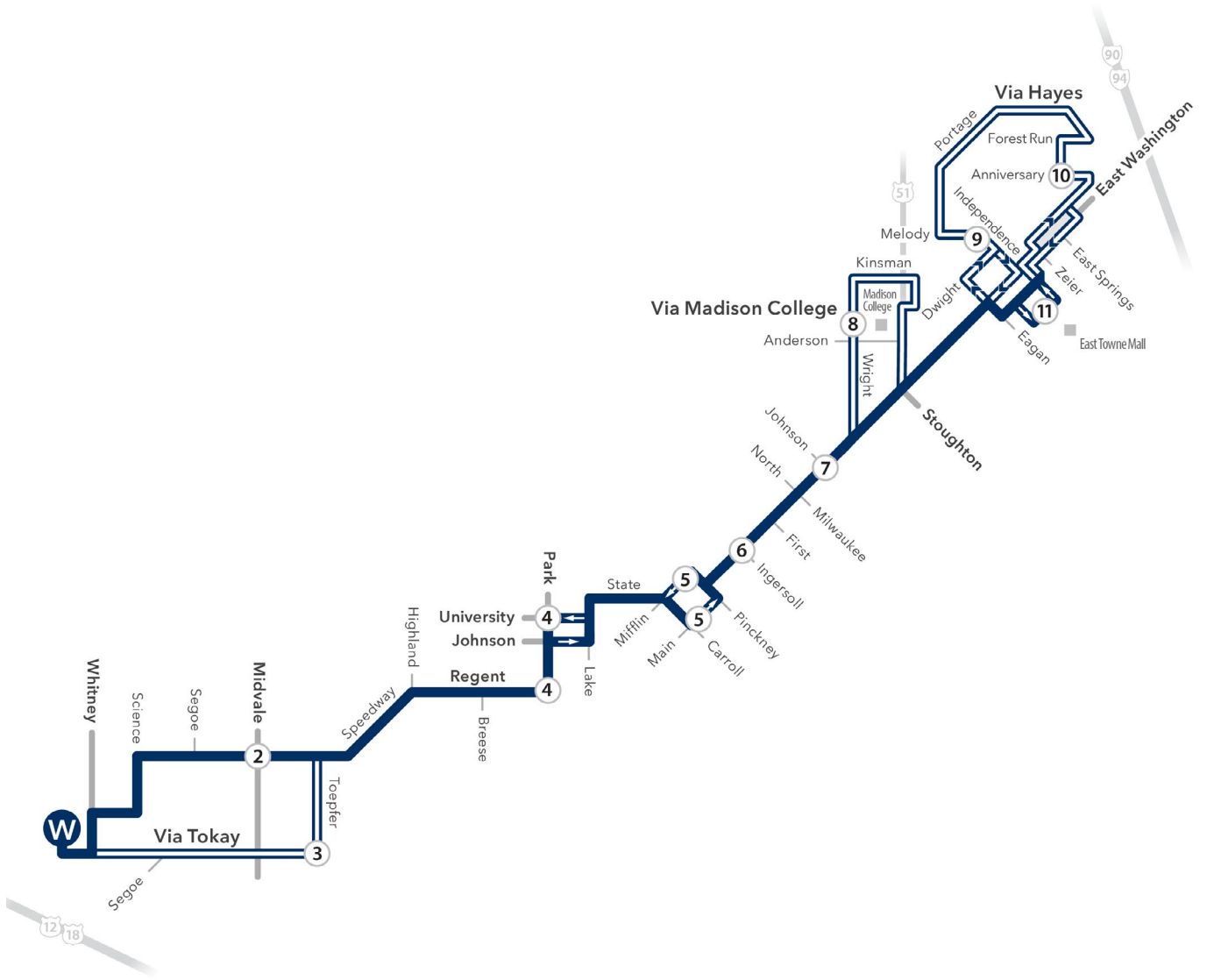
Weekend / Holiday

East Transfer Point // South Transfer Point

From Route	East Transfer Point	North & East Wash	Gorham & Ingersoll	Mifflin & Pinckney	Park & Erin	South Transfer Point	To Route
	<b>E</b>	5	4	3	2	<b>S</b>	
-	-	-	-	6:12	6:20	6:26	18
05	6:45	6:51	6:59	7:05	7:14	7:21	18
32	7:45	7:51	7:59	8:05	8:14	8:21	18
32	8:45	8:51	8:59	9:05	9:14	9:21	18
32	9:45	9:51	9:59	10:05	10:14	10:21	18
32	10:45	10:51	10:59	11:05	11:14	11:21	18
32	11:45	11:51	11:59	<b>12:05</b>	<b>12:14</b>	<b>12:21</b>	18
32	<b>12:45</b>	<b>12:51</b>	<b>12:59</b>	<b>1:05</b>	<b>1:14</b>	<b>1:21</b>	18
-	<b>1:45</b>	<b>1:51</b>	<b>1:59</b>	<b>2:05</b>	<b>2:14</b>	<b>2:21</b>	18
32	<b>2:45</b>	<b>2:51</b>	<b>2:59</b>	<b>3:05</b>	<b>3:14</b>	<b>3:21</b>	-
32	<b>3:45</b>	<b>3:51</b>	<b>3:59</b>	<b>4:05</b>	<b>4:14</b>	<b>4:21</b>	18
32	<b>4:45</b>	<b>4:51</b>	<b>4:59</b>	<b>5:05</b>	<b>5:14</b>	<b>5:21</b>	18
32	<b>5:45</b>	<b>5:51</b>	<b>5:59</b>	<b>6:05</b>	<b>6:14</b>	<b>6:21</b>	18
32	<b>6:45</b>	<b>6:51</b>	<b>6:58</b>	<b>7:04</b>	<b>7:11</b>	<b>7:18</b>	18
32	<b>7:45</b>	<b>7:51</b>	<b>7:58</b>	<b>8:04</b>	<b>8:11</b>	<b>8:18</b>	18
32	<b>8:45</b>	<b>8:51</b>	<b>8:58</b>	<b>9:04</b>	<b>9:11</b>	<b>9:18</b>	18
32	<b>9:45</b>	<b>9:51</b>	<b>9:58</b>	<b>10:04</b>	<b>10:11</b>	<b>10:18</b>	05
32	<b>10:45</b>	<b>10:51</b>	<b>10:57</b>	<b>11:03</b>	<b>11:10</b>	<b>11:15</b>	-

Trip is NOT operated on holidays.

# ROUTE 6 MAP



# ROUTE 6

## ROUTE 6

Weekday

West Transfer Point // East Towne Mall

From Route	West Transfer Point	Mineral Point & Midvale	Toepfer & Tokay	Park & Regent	Main & Carroll	East Wash & Ingersoll	East Wash & Johnson	Wright & Madison College	Melody & Independence	Forest Run & Anniversary	East Towne Mall	To Route
→	<b>W</b>	2	3	4	5	6	7	8	9	10	11	→
-	5:35	5:40	-	5:49	6:01	6:07	6:13	6:22	6:31	6:37	6:42	06
06	6:00	-	6:07	6:15	6:31	6:37	6:43	6:52	-	-	7:02	36
67	6:30	6:35	-	6:45	7:01	7:07	7:13	-	7:24	7:30	7:35	26
67	7:00	-	7:07	7:15	7:31	7:37	7:43	7:52	-	-	8:02	36
67	7:30	7:35	-	7:45	8:01	8:07	8:13	-	8:24	8:30	8:35	26
67	8:00	-	8:07	8:15	8:31	8:37	8:43	8:52	-	-	9:02	36
67	8:30	8:35	-	8:45	9:01	9:07	9:13	-	9:24	9:30	9:35	26
67	9:00	-	9:07	9:15	9:31	9:37	9:43	9:52	-	-	10:02	36
67	9:30	9:35	-	9:45	10:01	10:07	10:13	-	10:24	10:30	10:35	26
67	10:00	-	10:07	10:15	10:31	10:37	10:43	10:52	-	-	11:02	36
67	10:30	10:35	-	10:45	11:01	11:07	11:13	-	11:24	11:30	11:35	26
67	11:00	-	11:07	11:15	11:31	11:37	11:43	11:52	-	-	12:02	36
67	11:30	11:35	-	11:45	12:01	12:07	12:13	-	12:24	12:30	12:35	26
67	12:00	-	12:07	12:15	12:31	12:37	12:43	12:52	-	-	1:02	36
67	12:30	12:35	-	12:45	1:01	1:07	1:13	-	1:24	1:30	1:35	26
67	1:00	-	1:07	1:15	1:31	1:37	1:43	1:52	-	-	2:02	-
-	1:30	1:35	-	1:45	2:01	2:07	2:13	-	2:24	2:30	2:35	26
67	2:00	-	2:07	2:15	2:31	2:37	2:43	2:52	-	-	3:02	-
67	2:30	2:35	-	2:45	3:01	3:07	3:13	-	3:24	3:30	3:35	-
67	3:00	-	3:07	3:15	3:31	3:37	3:43	3:52	-	-	4:02	36
67	3:30	3:35	-	3:45	4:01	4:07	4:13	-	4:24	4:30	4:35	26
67	4:00	-	4:07	4:15	4:31	4:37	4:43	4:52	-	-	5:02	36
67	4:30	4:35	-	4:45	5:01	5:07	5:13	-	5:24	5:30	5:35	26
67	5:00	-	5:07	5:15	5:31	5:37	5:43	5:52	-	-	6:02	36
67	5:30	5:35	-	5:45	6:01	6:07	6:13	-	6:24	6:30	6:35	26
67	6:00	-	6:07	6:15	6:31	6:37	6:43	6:52	-	-	7:02	36
67	6:30	6:35	-	6:45	7:01	7:07	7:13	-	7:24	7:30	7:35	26
67	7:00	-	7:07	7:15	7:31	7:37	7:43	7:52	-	-	8:02	36
67	7:30	7:35	-	7:45	8:01	8:07	8:13	-	8:24	8:30	8:35	26
67	8:00	-	8:07	8:15	8:31	8:37	8:43	8:52	-	-	9:02	36
67	8:30	8:35	-	8:45	9:01	9:07	9:13	-	9:24	9:30	9:35	26
67	9:00	-	9:07	9:15	9:31	9:37	9:43	9:52	-	-	10:02	36
67	9:30	9:35	-	9:45	10:01	10:07	10:13	-	10:24	10:30	10:35	06
67	10:00	-	10:07	10:15	10:25	10:30	10:35	10:40	-	-	10:50	-
67	10:30	10:35	-	10:45	10:55	11:00	11:05	-	11:12	11:18	-	-
67	11:00	-	11:07	11:15	11:25	11:30	-	-	-	-	-	-



# ROUTE 6

Weekday

East Towne Mall // West Transfer Point

ROUTE 6

From Route	East Towne Mall	Forest Run & Anniversary	Melody & Independence	Wright & Madison College	East Wash & Johnson	East Wash & Ingersoll	Mifflin & Pinckney	Park & University	Toepfer & Tokay	Mineral Point & Midvale	West Transfer Point	To Route
→	11	10	9	8	7	6	5	4	3	2	W	→
-	-	5:05	5:10	-	5:19	5:25	5:32	5:40	-	5:51	5:57	06
-	5:33	-	-	5:42	5:48	5:54	6:01	6:09	6:20	-	6:27	67
-	-	5:57	6:03	-	6:14	6:21	6:28	6:36	-	6:48	6:54	67
20	6:25	-	-	6:37	6:44	6:51	6:58	7:06	7:17	-	7:24	67
06	6:52	6:57	7:03	-	7:14	7:21	7:28	7:36	-	7:48	7:54	67
26	7:25	-	-	7:37	7:44	7:51	7:58	8:06	8:17	-	8:24	67
26	7:52	7:57	8:03	-	8:14	8:21	8:28	8:36	-	8:48	8:54	67
26	8:25	-	-	8:37	8:44	8:51	8:58	9:06	9:17	-	9:24	67
26	8:52	8:57	9:03	-	9:14	9:21	9:28	9:36	-	9:48	9:54	67
26	9:25	-	-	9:37	9:44	9:51	9:58	10:06	10:17	-	10:24	67
26	9:52	9:57	10:03	-	10:14	10:21	10:28	10:36	-	10:48	10:54	67
26	10:25	-	-	10:37	10:44	10:51	10:58	11:06	11:17	-	11:24	67
26	10:52	10:57	11:03	-	11:14	11:21	11:28	11:36	-	11:48	11:54	67
26	11:25	-	-	11:37	11:44	11:51	11:58	<b>12:06</b>	<b>12:17</b>	-	<b>12:24</b>	67
26	11:52	11:57	<b>12:03</b>	-	<b>12:14</b>	<b>12:21</b>	<b>12:28</b>	<b>12:36</b>	-	<b>12:48</b>	<b>12:54</b>	67
26	<b>12:25</b>	-	-	<b>12:37</b>	<b>12:44</b>	<b>12:51</b>	<b>12:58</b>	<b>1:06</b>	<b>1:17</b>	-	<b>1:24</b>	67
26	<b>12:52</b>	<b>12:57</b>	<b>1:03</b>	-	<b>1:14</b>	<b>1:21</b>	<b>1:28</b>	<b>1:36</b>	-	<b>1:48</b>	<b>1:54</b>	67
-	<b>1:25</b>	-	-	<b>1:37</b>	<b>1:44</b>	<b>1:51</b>	<b>1:58</b>	<b>2:06</b>	<b>2:17</b>	-	<b>2:24</b>	67
26	<b>1:52</b>	<b>1:57</b>	<b>2:03</b>	-	<b>2:14</b>	<b>2:21</b>	<b>2:28</b>	<b>2:36</b>	-	<b>2:48</b>	<b>2:54</b>	-
-	<b>2:25</b>	-	-	<b>2:37</b>	<b>2:44</b>	<b>2:51</b>	<b>2:58</b>	<b>3:06</b>	<b>3:17</b>	-	<b>3:24</b>	67
26	<b>2:52</b>	<b>2:57</b>	<b>3:03</b>	-	<b>3:14</b>	<b>3:21</b>	<b>3:28</b>	<b>3:36</b>	-	<b>3:48</b>	<b>3:54</b>	67
26	<b>3:25</b>	-	-	<b>3:37</b>	<b>3:44</b>	<b>3:51</b>	<b>3:58</b>	<b>4:06</b>	<b>4:17</b>	-	<b>4:24</b>	67
26	<b>3:52</b>	<b>3:57</b>	<b>4:03</b>	-	<b>4:14</b>	<b>4:21</b>	<b>4:28</b>	<b>4:36</b>	-	<b>4:48</b>	<b>4:54</b>	67
26	<b>4:25</b>	-	-	<b>4:37</b>	<b>4:44</b>	<b>4:51</b>	<b>4:58</b>	<b>5:06</b>	<b>5:17</b>	-	<b>5:24</b>	67
26	<b>4:52</b>	<b>4:57</b>	<b>5:03</b>	-	<b>5:14</b>	<b>5:21</b>	<b>5:28</b>	<b>5:36</b>	-	<b>5:48</b>	<b>5:54</b>	67
26	<b>5:25</b>	-	-	<b>5:37</b>	<b>5:44</b>	<b>5:51</b>	<b>5:58</b>	<b>6:06</b>	<b>6:17</b>	-	<b>6:24</b>	67
26	<b>5:52</b>	<b>5:57</b>	<b>6:03</b>	-	<b>6:14</b>	<b>6:21</b>	<b>6:28</b>	<b>6:36</b>	-	<b>6:48</b>	<b>6:54</b>	67
26	<b>6:25</b>	-	-	<b>6:37</b>	<b>6:44</b>	<b>6:51</b>	<b>6:58</b>	<b>7:06</b>	<b>7:17</b>	-	<b>7:24</b>	67
26	<b>6:52</b>	<b>6:57</b>	<b>7:03</b>	-	<b>7:14</b>	<b>7:21</b>	<b>7:28</b>	<b>7:36</b>	-	<b>7:48</b>	<b>7:54</b>	67
26	<b>7:25</b>	-	-	<b>7:37</b>	<b>7:44</b>	<b>7:51</b>	<b>7:58</b>	<b>8:06</b>	<b>8:17</b>	-	<b>8:24</b>	67
26	<b>7:52</b>	<b>7:57</b>	<b>8:03</b>	-	<b>8:14</b>	<b>8:21</b>	<b>8:28</b>	<b>8:36</b>	-	<b>8:48</b>	<b>8:54</b>	67
26	<b>8:25</b>	-	-	<b>8:37</b>	<b>8:44</b>	<b>8:51</b>	<b>8:58</b>	<b>9:06</b>	<b>9:17</b>	-	<b>9:24</b>	67
26	<b>8:52</b>	<b>8:57</b>	<b>9:03</b>	-	<b>9:14</b>	<b>9:21</b>	<b>9:28</b>	<b>9:36</b>	-	<b>9:48</b>	<b>9:54</b>	02
26	<b>9:25</b>	-	-	<b>9:37</b>	<b>9:44</b>	<b>9:51</b>	<b>9:58</b>	<b>10:06</b>	<b>10:17</b>	-	<b>10:24</b>	67
26	<b>9:52</b>	<b>9:57</b>	<b>10:03</b>	-	<b>10:14</b>	<b>10:21</b>	<b>10:28</b>	<b>10:35</b>	-	<b>10:47</b>	<b>10:53</b>	-
06	<b>10:40</b>	-	-	-	<b>10:51</b>	<b>10:56</b>	<b>11:01</b>	-	-	-	-	-

# ROUTE 6

## ROUTE 6

Weekend / Holiday

West Transfer Point // East Towne Mall

From Route	West Transfer Point	Mineral Point & Midvale	Toepfer & Tokay	Park & Regent	Main & Carroll	East Wash & Ingersoll	East Wash & Johnson	Wright & Madison College	Melody & Independence	Forest Run & Anniversary	East Towne Mall	To Route
→	W	2	3	4	5	6	7	8	9	10	11	→
-	-	-	-	-	6:25	6:31	6:37	6:46	-	-	6:56	20
06	6:30	6:35	-	6:45	7:01	7:07	7:13	-	7:24	7:30	7:35	26
06	7:00	-	7:07	7:15	7:31	7:37	7:43	7:52	-	-	8:02	36
67	7:30	7:35	-	7:45	8:01	8:07	8:13	-	8:24	8:30	8:35	26
67	8:00	-	8:07	8:15	8:31	8:37	8:43	8:52	-	-	9:02	36
67	8:30	8:35	-	8:45	9:01	9:07	9:13	-	9:24	9:30	9:35	26
67	9:00	-	9:07	9:15	9:31	9:37	9:43	9:52	-	-	10:02	36
67	9:30	9:35	-	9:45	10:01	10:07	10:13	-	10:24	10:30	10:35	26
67	10:00	-	10:07	10:15	10:31	10:37	10:43	10:52	-	-	11:02	36
67	10:30	10:35	-	10:45	11:01	11:07	11:13	-	11:24	11:30	11:35	26
67	11:00	-	11:07	11:15	11:31	11:37	11:43	11:52	-	-	12:02	36
67	11:30	11:35	-	11:45	12:01	12:07	12:13	-	12:24	12:30	12:35	26
67	12:00	-	12:07	12:15	12:31	12:37	12:43	12:52	-	-	1:02	36
67	12:30	12:35	-	12:45	1:01	1:07	1:13	-	1:24	1:30	1:35	26
67	1:00	-	1:07	1:15	1:31	1:37	1:43	1:52	-	-	2:02	-
-	1:30	1:35	-	1:45	2:01	2:07	2:13	-	2:24	2:30	2:35	26
67	2:00	-	2:07	2:15	2:31	2:37	2:43	2:52	-	-	3:02	-
67	2:30	2:35	-	2:45	3:01	3:07	3:13	-	3:24	3:30	3:35	-
67	3:00	-	3:07	3:15	3:31	3:37	3:43	3:52	-	-	4:02	36
67	3:30	3:35	-	3:45	4:01	4:07	4:13	-	4:24	4:30	4:35	26
67	4:00	-	4:07	4:15	4:31	4:37	4:43	4:52	-	-	5:02	36
67	4:30	4:35	-	4:45	5:01	5:07	5:13	-	5:24	5:30	5:35	26
67	5:00	-	5:07	5:15	5:31	5:37	5:43	5:52	-	-	6:02	36
67	5:30	5:35	-	5:45	6:01	6:07	6:13	-	6:24	6:30	6:35	26
67	6:00	-	6:07	6:15	6:31	6:37	6:43	6:52	-	-	7:02	36
67	6:30	6:35	-	6:45	7:01	7:07	7:13	-	7:24	7:30	7:35	26
67	7:00	-	7:07	7:15	7:31	7:37	7:43	7:52	-	-	8:02	36
67	7:30	7:35	-	7:45	8:01	8:07	8:13	-	8:24	8:30	8:35	26
67	8:00	-	8:07	8:15	8:31	8:37	8:43	8:52	-	-	9:02	36
67	8:30	8:35	-	8:45	9:01	9:07	9:13	-	9:24	9:30	9:35	26
67	9:00	-	9:07	9:15	9:31	9:37	9:43	9:52	-	-	10:02	36
67	9:30	9:35	-	9:45	10:01	10:07	10:13	-	10:24	10:30	10:35	06
67	10:00	-	10:07	10:15	10:25	10:30	10:35	10:40	-	-	10:50	-
07	10:30	10:35	-	10:45	10:55	11:00	11:05	-	11:12	11:18	-	-
67	11:00	-	11:07	11:15	11:25	11:30	-	-	-	-	-	-

Trip is NOT operated on holidays.

# ROUTE 6

Weekend / Holiday

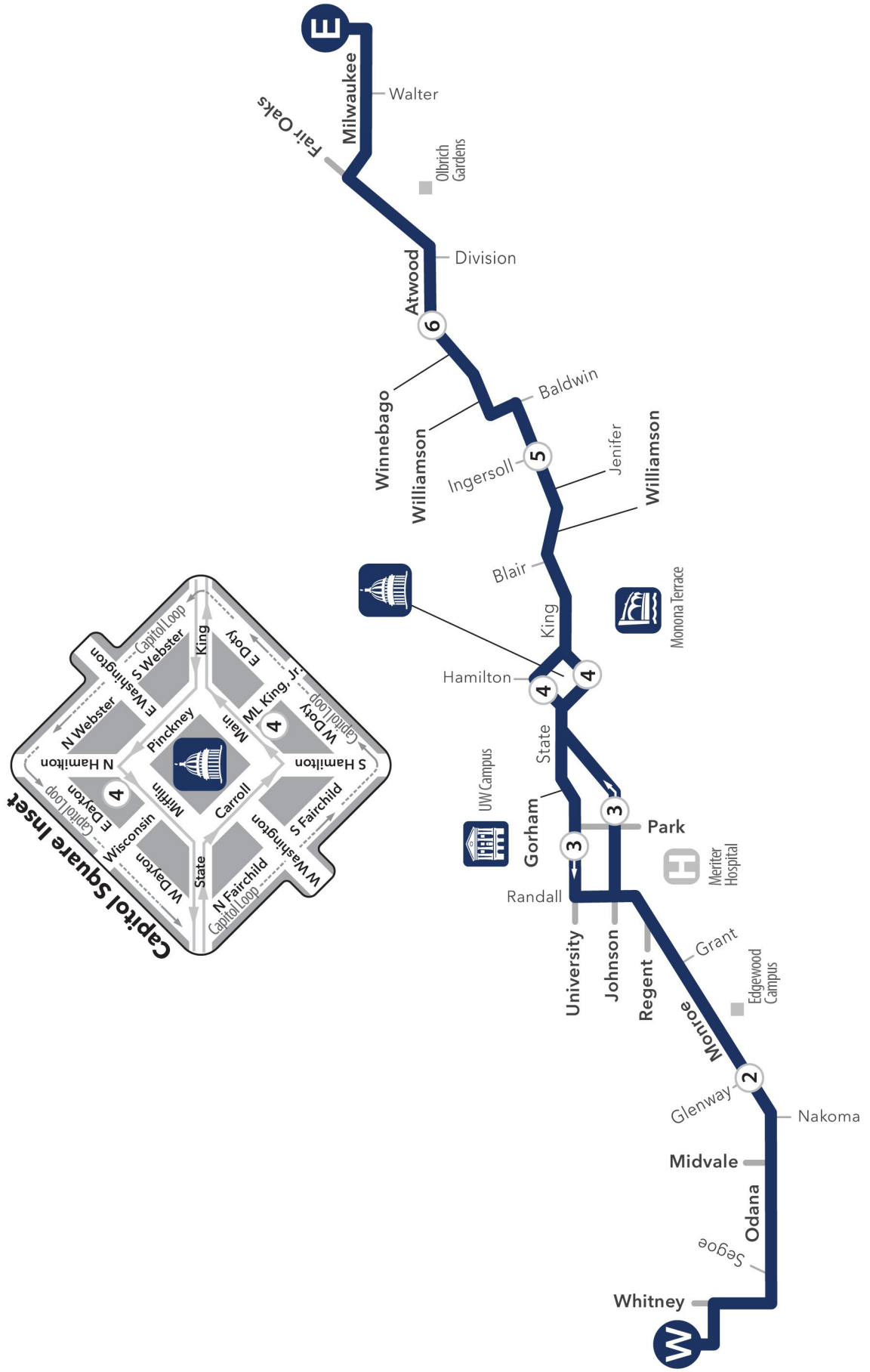
East Towne Mall // West Transfer Point

ROUTE 6

From Route	East Towne Mall	Forest Run & Anniversary	Melody & Independence	Wright & Madison College	East Wash & Johnson	East Wash & Ingersoll	Mifflin & Pinckney	Park & University	Toepfer & Tokay	Mineral Point & Midvale	West Transfer Point	To Route
	11	10	9	8	7	6	5	4	3	2	W	
-	-	-	-	-	-	5:54	6:01	6:09	6:20	-	6:27	06
-	-	5:57	6:03	-	6:14	6:21	6:28	6:36	-	6:48	6:54	06
-	6:25	-	-	6:37	6:44	6:51	6:58	7:06	7:17	-	7:24	67
-	-	6:57	7:03	-	7:14	7:21	7:28	7:36	-	7:48	7:54	67
-	7:25	-	-	7:37	7:44	7:51	7:58	8:06	8:17	-	8:24	67
26	7:52	7:57	8:03	-	8:14	8:21	8:28	8:36	-	8:48	8:54	67
26	8:25	-	-	8:37	8:44	8:51	8:58	9:06	9:17	-	9:24	67
26	8:52	8:57	9:03	-	9:14	9:21	9:28	9:36	-	9:48	9:54	67
26	9:25	-	-	9:37	9:44	9:51	9:58	10:06	10:17	-	10:24	67
26	9:52	9:57	10:03	-	10:14	10:21	10:28	10:36	-	10:48	10:54	67
26	10:25	-	-	10:37	10:44	10:51	10:58	11:06	11:17	-	11:24	67
26	10:52	10:57	11:03	-	11:14	11:21	11:28	11:36	-	11:48	11:54	67
26	11:25	-	-	11:37	11:44	11:51	11:58	12:06	12:17	-	12:24	67
26	11:52	11:57	12:03	-	12:14	12:21	12:28	12:36	-	12:48	12:54	67
26	12:25	-	-	12:37	12:44	12:51	12:58	1:06	1:17	-	1:24	67
26	12:52	12:57	1:03	-	1:14	1:21	1:28	1:36	-	1:48	1:54	67
-	1:25	-	-	1:37	1:44	1:51	1:58	2:06	2:17	-	2:24	67
-	1:52	1:57	2:03	-	2:14	2:21	2:28	2:36	-	2:48	2:54	67
-	2:25	-	-	2:37	2:44	2:51	2:58	3:06	3:17	-	3:24	67
26	2:52	2:57	3:03	-	3:14	3:21	3:28	3:36	-	3:48	3:54	67
26	3:25	-	-	3:37	3:44	3:51	3:58	4:06	4:17	-	4:24	67
26	3:52	3:57	4:03	-	4:14	4:21	4:28	4:36	-	4:48	4:54	67
26	4:25	-	-	4:37	4:44	4:51	4:58	5:06	5:17	-	5:24	67
26	4:52	4:57	5:03	-	5:14	5:21	5:28	5:36	-	5:48	5:54	67
26	5:25	-	-	5:37	5:44	5:51	5:58	6:06	6:17	-	6:24	67
26	5:52	5:57	6:03	-	6:14	6:21	6:28	6:36	-	6:48	6:54	67
26	6:25	-	-	6:37	6:44	6:51	6:58	7:06	7:17	-	7:24	67
26	6:52	6:57	7:03	-	7:14	7:21	7:28	7:36	-	7:48	7:54	67
26	7:25	-	-	7:37	7:44	7:51	7:58	8:06	8:17	-	8:24	67
26	7:52	7:57	8:03	-	8:14	8:21	8:28	8:36	-	8:48	8:54	67
26	8:25	-	-	8:37	8:44	8:51	8:58	9:06	9:17	-	9:24	67
26	8:52	8:57	9:03	-	9:14	9:21	9:28	9:36	-	9:48	9:54	67
26	9:25	-	-	9:37	9:44	9:51	9:58	10:06	10:17	-	10:24	67
26	9:52	9:57	10:03	-	10:14	10:21	10:28	10:35	-	10:47	10:53	-
06	10:40	-	-	-	10:51	10:56	11:01	-	-	-	-	-

Trip is NOT operated on holidays.

# ROUTE 7 MAP



# ROUTE 7

Weekend / Holiday

West Transfer Point // East Transfer Point

ROUTE 7

From Route	West Transfer Point	Toefer & Tokay	Monroe & Glenway	Johnson & Park	Main & Carroll	Jenifer & Ingersoll	Winnebago & Atwood	East Transfer Point	To Route
	W	2	3	4	5	6	7	E	
-	6:27	-	6:35	6:45	6:53	6:59	7:04	7:13	30
-	6:57	7:04	-	7:14	7:22	7:28	7:33	7:42	30
-/68	7:27	-	7:35	7:45	7:53	7:59	8:04	8:13	30
63	7:57	8:04	-	8:14	8:22	8:28	8:33	8:42	30
68	8:27	-	8:35	8:45	8:53	8:59	9:04	9:13	30
63	8:57	9:04	-	9:14	9:22	9:28	9:33	9:42	30
68	9:27	-	9:35	9:45	9:53	9:59	10:04	10:13	30
63	9:57	10:04	-	10:14	10:22	10:28	10:33	10:42	30
68	10:27	-	10:35	10:45	10:53	10:59	11:04	11:13	30
63	10:57	11:04	-	11:14	11:22	11:28	11:33	11:42	30
68	11:27	-	11:35	11:45	11:53	11:59	12:04	12:13	30
63	11:57	12:04	-	12:14	12:22	12:28	12:33	12:42	30
68	12:27	-	12:35	12:45	12:53	12:59	1:04	1:13	30
63	12:57	1:04	-	1:14	1:22	1:28	1:33	1:42	30
68	1:27	-	1:35	1:45	1:53	1:59	2:04	2:13	30
63	1:57	2:04	-	2:14	2:22	2:28	2:33	2:42	30
68	2:27	-	2:35	2:45	2:53	2:59	3:04	3:13	30
63	2:57	3:04	-	3:14	3:22	3:28	3:33	3:42	30
68	3:27	-	3:35	3:45	3:53	3:59	4:04	4:13	30
63	3:57	4:04	-	4:14	4:22	4:28	4:33	4:42	30
68	4:27	-	4:35	4:45	4:53	4:59	5:04	5:13	30
63	4:57	5:04	-	5:14	5:22	5:28	5:33	5:42	30
68	5:27	-	5:35	5:45	5:53	5:59	6:04	6:13	30
63	5:58	6:04	-	6:14	6:22	6:27	6:32	6:41	30
68	6:28	-	6:35	6:45	6:53	6:58	7:03	7:12	30/-
63	6:58	7:04	-	7:14	7:22	7:27	7:32	7:41	30
68	7:28	-	7:35	7:45	7:53	7:58	8:03	8:12	30
63	7:58	8:04	-	8:14	8:22	8:27	8:32	8:41	30
68	8:28	-	8:35	8:45	8:53	8:58	9:03	9:12	30
63	8:58	9:04	-	9:14	9:22	9:27	9:32	9:41	30
68	9:28	-	9:35	9:45	9:53	9:58	10:03	10:12	-
63	9:58	10:04	-	10:14	10:22	10:27	10:32	10:41	-
68	10:28	-	10:35	10:45	10:53	10:58	11:03	11:12	-

Trip is NOT operated on Sundays or holidays.

Trips are NOT operated on holidays.

# ROUTE 7

## ROUTE 7

Weekend / Holiday

East Transfer Point // West Transfer Point

From Route	East Transfer Point	Winnebago & Atwood	Jenifer & Ingersoll	Mifflin & Pinckney	University & Park	Monroe & Glenway	Toepfer & Tokay	West Transfer Point	To Route
	<b>E</b>	7	6	5	4	3	2	<b>W</b>	
-	6:12	6:20	6:25	6:32	6:40	6:50	-	6:58	68
-	6:42	6:50	6:55	7:02	7:10#	-	7:21	7:28	63
-	7:12	7:20	7:25	7:32	7:40	7:50	-	7:58	68
-/30	7:42	7:50	7:55	8:02	8:10#	-	8:21	8:28	63
30	8:12	8:20	8:25	8:32	8:40	8:50	-	8:58	68
30	8:42	8:50	8:55	9:02	9:10#	-	9:21	9:28	63
30	9:12	9:20	9:25	9:32	9:40	9:50	-	9:58	68
30	9:42	9:50	9:55	10:02	10:10#	-	10:21	10:28	63
30	10:12	10:20	10:25	10:32	10:40	10:50	-	10:58	68
30	10:42	10:50	10:55	11:02	11:10#	-	11:21	11:28	63
30	11:12	11:20	11:25	11:32	11:40	11:50	-	11:58	68
30	11:42	11:50	11:55	12:02	12:10#	-	12:21	12:28	63
30	12:12	12:20	12:25	12:32	12:40	12:50	-	12:58	68
30	12:42	12:50	12:55	1:02	1:10#	-	1:21	1:28	63
30	1:12	1:20	1:25	1:32	1:40	1:50	-	1:58	68
30	1:42	1:50	1:55	2:02	2:10#	-	2:21	2:28	63
30	2:12	2:20	2:25	2:32	2:40	2:50	-	2:58	68
30	2:42	2:50	2:55	3:02	3:10#	-	3:21	3:28	63
30	3:12	3:20	3:25	3:32	3:40	3:50	-	3:58	68
30	3:42	3:50	3:55	4:02	4:10#	-	4:21	4:28	63
30	4:12	4:20	4:25	4:32	4:40	4:50	-	4:58	68
30	4:42	4:50	4:55	5:02	5:10#	-	5:21	5:28	63
30	5:12	5:20	5:25	5:32	5:40	5:50	-	5:58	68
30	5:43	5:50	5:55	6:02	6:09#	-	6:20	6:27	63
30	6:13	6:20	6:25	6:32	6:39	6:49	-	6:57	68
30	6:43	6:50	6:55	7:02	7:09#	-	7:20	7:27	63/-
30	7:13	7:20	7:25	7:32	7:39	7:49	-	7:57	68
30	7:43	7:50	7:55	8:02	8:09#	-	8:20	8:27	63
30	8:13	8:20	8:25	8:32	8:39	8:49	-	8:57	68
30	8:43	8:50	8:55	9:02	9:09#	-	9:20	9:27	63
30	9:13	9:20	9:25	9:32	9:39	9:49	-	9:57	68
30	9:43	9:50	9:55	10:02	10:09#	-	10:20	10:27	63
30	10:13	10:20	10:25	10:32	10:39	10:49	-	10:57	-

Trip is NOT operated on Sundays or holidays.

Trips are NOT operated on holidays.

# Bus travels via Regent & Tokay. Trip serves stop on Park St. south of University.

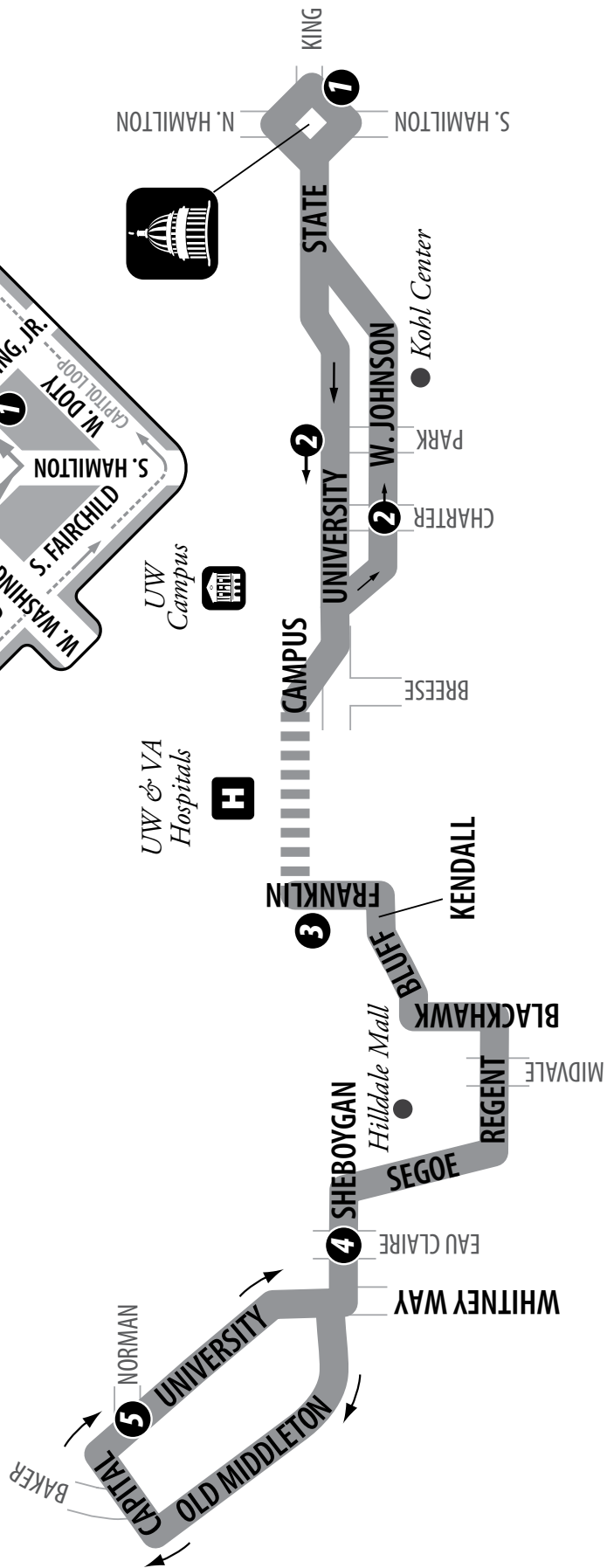
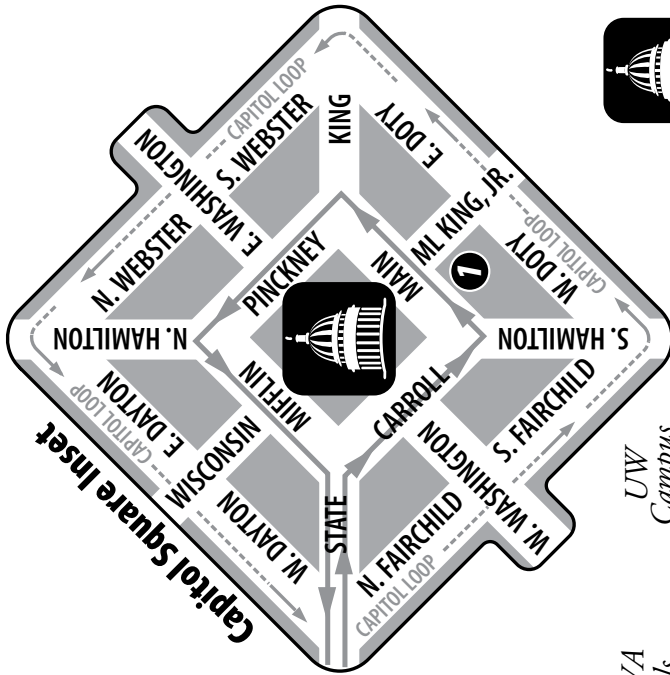
# ROUTE 8 MAP



map not to scale

**Legend**

||||| No Stop Zone



# ROUTE 8

Weekday Capitol Square // Spring Harbor

From Route	Main & Carroll	University & Park	Franklin & University	Sheboygan & Eau Claire	University & Norman	To Route
→	①	②	③	④	⑤	→
–	6:55	7:03	7:09	7:15	7:21	08
–	7:25	7:33	7:39	7:45	7:51	08
08	7:55	8:03	8:09	8:15	8:21	08
08	8:25	8:33	8:39	8:45	8:51	08
08	8:55	9:03	9:09	9:15	9:21	08
08	9:25	9:33	9:39	9:45	9:51	08
–	9:55	10:03	10:09	10:15	10:21	08
08	10:25	10:33	10:39	10:45	10:51	08
08	10:55	11:03	11:09	11:15	11:21	08
08	11:25	11:33	11:39	11:45	11:51	08
08	11:55	12:03	12:09	12:15	12:21	08
08	12:25	12:33	12:39	12:45	12:51	08
08	12:55	1:03	1:09	1:15	1:21	08
08	1:25	1:33	1:39	1:45	1:51	08
08	1:55	2:03	2:09	2:15	2:21	08
08	2:25	2:33	2:39	2:45	2:51	08
08	2:55	3:03	3:09	3:15	3:21	08
–	3:25	3:33	3:39	3:45	3:51	08
08	3:55	4:03	4:09	4:15	4:21	08
08	4:25	4:33	4:39	4:45	4:51	08
08	4:55	5:03	5:09	5:15	5:21	08
08	5:25	5:33	5:39	5:45	5:51	08
08	6:25	6:33	6:39	6:45	6:51	08
08	7:25	7:33	7:39	7:45	7:51	08
08	8:25	8:33	8:39	8:45	8:51	08
08	9:25	9:33	9:39	9:45	9:51	08
08	10:25	10:33	10:39	10:45	10:51	–

# ROUTE 8

Weekday Spring Harbor // Capitol Square

From Route	University & Norman	Sheboygan & Eau Claire	Franklin & University	Johnson & Charter	Main & Carroll	To Route
→	⑤	④	③	②	①	→
08	7:25	7:28	7:34	7:40	7:50	08
08	7:55	7:58	8:04	8:10	8:20	08
08	8:25	8:28	8:34	8:40	8:50	08
08	8:55	8:58	9:04	9:10	9:20	08
08	9:25	9:28	9:34	9:40	9:50	–
08	9:55	9:58	10:04	10:10	10:20	08
08	10:25	10:28	10:34	10:40	10:50	08
08	10:55	10:58	11:04	11:10	11:20	08
08	11:25	11:28	11:34	11:40	11:50	08
08	11:55	11:58	12:04	12:10	12:20	08
08	12:25	12:28	12:34	12:40	12:50	08
08	12:55	12:58	1:04	1:10	1:20	08
08	1:25	1:28	1:34	1:40	1:50	08
08	1:55	1:58	2:04	2:10	2:20	08
08	2:25	2:28	2:34	2:40	2:50	08
08	2:55	2:58	3:04	3:10	3:20	–
08	3:25	3:28	3:34	3:40	3:50	08
08	3:55	3:58	4:04	4:10	4:20	08
08	4:25	4:28	4:34	4:40	4:50	08
08	4:55	4:58	5:04	5:10	5:20	08
08	5:25	5:28	5:34	5:40	5:50	–
08	5:55	5:58	6:04	6:10	6:20	08
08	6:55	6:58	7:04	7:10	7:20	08
08	7:55	7:58	8:04	8:10	8:20	08
08	8:55	8:58	9:04	9:10	9:20	08
08	9:55	9:58	10:04	10:10	10:20	08



**ROUTE 8**

Weekend / Holiday

Capitol Square // Spring Harbor

From Route	Main & Carroll	University & Park	Franklin & University	Sheboygan & Eau Claire	University & Norman	To Route
→	①	②	③	④	⑤	→
08	7:55	7:58	8:04	8:10	8:20	08
08	8:55	8:58	9:04	9:10	9:20	08
08	9:55	9:58	10:04	10:10	10:20	08
08	10:55	10:58	11:04	11:10	11:20	08
08	11:55	11:58	12:04	12:10	12:20	08
08	12:55	12:58	1:04	1:10	1:20	08
08	1:55	1:58	2:04	2:10	2:20	08
08	2:55	2:58	3:04	3:10	3:20	-
08	3:55	3:58	4:04	4:10	4:20	08
08	4:55	4:58	5:04	5:10	5:20	08
08	5:55	5:58	6:04	6:10	6:20	08
08	6:55	6:58	7:04	7:10	7:20	08
08	7:55	7:58	8:04	8:10	8:20	08
08	8:55	8:58	9:04	9:10	9:20	08
08	9:55	9:58	10:04	10:10	10:20	08

**ROUTE 8**

Weekend / Holiday


Spring Harbor // Capitol Square


From Route	University & Norman	Sheboygan & Eau Claire	Franklin & University	Johnson & Charter	Main & Carroll	To Route
→	⑤	④	③	②	①	→
78	7:25	7:33	7:39	7:45	7:51	08
08	8:25	8:33	8:39	8:45	8:51	08
08	9:25	9:33	9:39	9:45	9:51	08
08	10:25	10:33	10:39	10:45	10:51	08
08	11:25	11:33	11:39	11:45	11:51	08
08	12:25	12:33	12:39	12:45	12:51	08
08	1:25	1:33	1:39	1:45	1:51	08
08	2:25	2:33	2:39	2:45	2:51	08
-	3:25	3:33	3:39	3:45	3:51	08
08	4:25	4:33	4:39	4:45	4:51	08
08	5:25	5:33	5:39	5:45	5:51	08
08	6:25	6:33	6:39	6:45	6:51	08
08	7:25	7:33	7:39	7:45	7:51	08
08	8:25	8:33	8:39	8:45	8:51	08
08	9:25	9:33	9:39	9:45	9:51	08
08	10:25	10:33	10:39	10:45	10:51	-

Trip is NOT operated on holidays.

# ROUTE 10 MAP

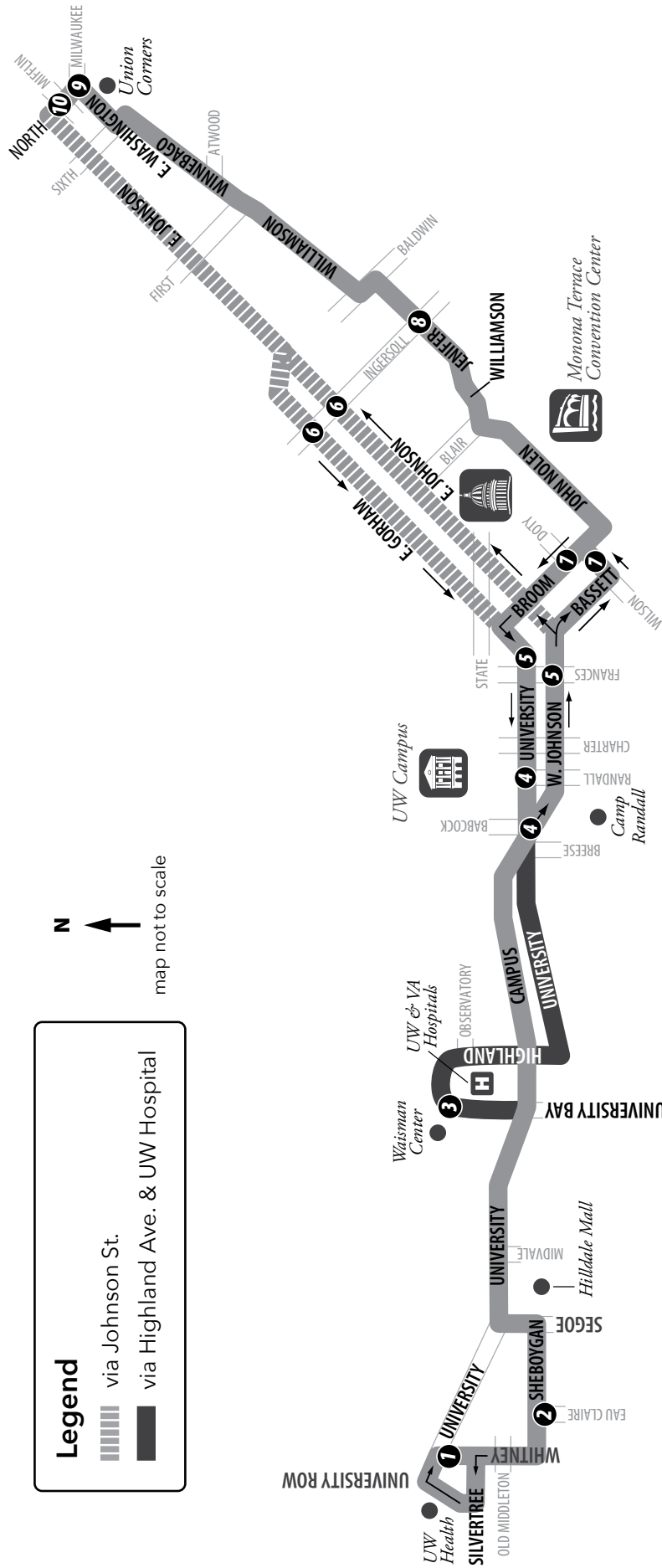
## Legend

 via Johnson St.

 via Highland Ave. & UW Hospital



map not to scale



# ROUTE 10

Weekday

University Row // Union Corners

# ROUTE 10

From Route	Whitney & University	Sheboygan & Eau Claire	Highland & Waisman Cntr	Campus & Babcock	Johnson & Frances	Johnson & Ingersoll	Wilson & Bassett	Jenifer & Ingersoll	North & East Wash	North & Mifflin	To Route
	1	2	3	4	5	6	7	8	9	10	
-	6:31	6:33	6:42	6:51	6:56	-	6:59	7:05	7:13	-	10
10	6:46	6:48	-	6:59	7:04	7:12	-	-	-	7:18	10
10	7:01	7:03	7:12	7:21	7:26	-	7:29	7:35	7:43	-	10
10	7:16	7:18	-	7:29	7:34	7:42	-	-	-	7:48	10
10	7:31	7:33	7:42	7:51	7:56	-	7:59	8:05	8:13	-	10
10	7:46	7:48	-	7:59	8:04	8:12	-	-	-	8:18	10
10	8:01	8:03	8:12	8:21	8:26	-	8:29	8:35	8:43	-	10
10	8:16	8:18	-	8:29	8:34	8:42	-	-	-	8:48	10
10	8:31	8:33	8:42	8:51	8:56	-	8:59	9:05	9:13	-	10
10	8:46	8:48	-	8:59	9:04	9:12	-	-	-	9:18	10
10	9:01	9:03	9:12	9:21	9:26	-	9:29	9:35	9:43	-	10
10	9:16	9:18	-	9:29	9:34	9:42	-	-	-	9:48	10
10	9:31	9:33	9:42	9:51	9:56	-	9:59	10:05	10:13	-	-
10	9:46	9:48	-	9:59	10:04	10:12	-	-	-	10:18	-
10	10:01	10:03	10:12	10:21	10:26	-	10:29	10:35	10:43	-	10
10	10:16	10:18	-	10:29	10:34	10:42	-	-	-	10:48	10
10	10:31	10:33	10:42	10:51	10:56	-	10:59	11:05	11:13	-	-
10	10:46	10:48	-	10:59	11:04	11:12	-	-	-	11:18	10
10	11:01	11:03	11:12	11:21	11:26	-	11:29	11:35	11:43	-	10
10	11:16	11:18	-	11:29	11:34	11:42	-	-	-	11:48	10
10	11:31	11:33	11:42	11:51	11:56	-	11:59	12:05	12:13	-	10
10	11:46	11:48	-	11:59	12:04	12:12	-	-	-	12:18	10
10	12:01	12:03	12:12	12:21	12:26	-	12:29	12:35	12:43	-	10
10	12:16	12:18	-	12:29	12:34	12:42	-	-	-	12:48	10
10	12:31	12:33	12:42	12:51	12:56	-	12:59	1:05	1:13	-	10
10	12:46	12:48	-	12:59	1:04	1:12	-	-	-	1:18	10
10	1:01	1:03	1:12	1:21	1:26	-	1:29	1:35	1:43	-	-
10	1:16	1:18	-	1:29	1:34	1:42	-	-	-	1:48	-
10	1:31	1:33	1:42	1:51	1:56	-	1:59	2:05	2:13	-	10
10	1:46	1:48	-	1:59	2:04	2:12	-	-	-	2:18	-
10	2:01	2:03	2:12	2:21	2:26	-	2:29	2:35	2:43	-	10
10	2:16	2:18	-	2:29	2:34	2:42	-	-	-	2:48	10
10	2:31	2:33	2:42	2:51	2:56	-	2:59	3:05	3:13	-	10
10	2:46	2:48	-	2:59	3:04	3:12	-	-	-	3:18	10
10	3:01	3:03	3:12	3:21	3:26	-	3:29	3:35	3:43	-	10
10	3:16	3:18	-	3:29	3:34	3:42	-	-	-	3:48	10
10	3:31	3:33	3:42	3:51	3:56	-	3:59	4:05	4:13	-	10
10	3:46	3:48	-	3:59	4:04	4:12	-	-	-	4:18	10
10	4:01	4:03	4:12	4:21	4:26	-	4:29	4:35	4:43	-	10
10	4:16	4:18	-	4:29	4:34	4:42	-	-	-	4:48	10
10	4:31	4:33	4:42	4:51	4:56	-	4:59	5:05	5:13	-	10
10	4:46	4:48	-	4:59	5:04	5:12	-	-	-	5:18	10
10	5:01	5:03	5:12	5:21	5:26	-	5:29	5:35	5:43	-	-
10	5:16	5:18	-	5:29	5:34	5:42	-	-	-	5:48	-
10	5:31	5:33	5:42	5:51	5:56	-	5:59	6:05	6:13	-	-
10	5:46	5:48	-	5:59	6:04	6:12	-	-	-	6:18	-
10	6:01	6:03	6:12	6:21	6:26	-	6:29	6:35	6:43	-	-

# ROUTE 10

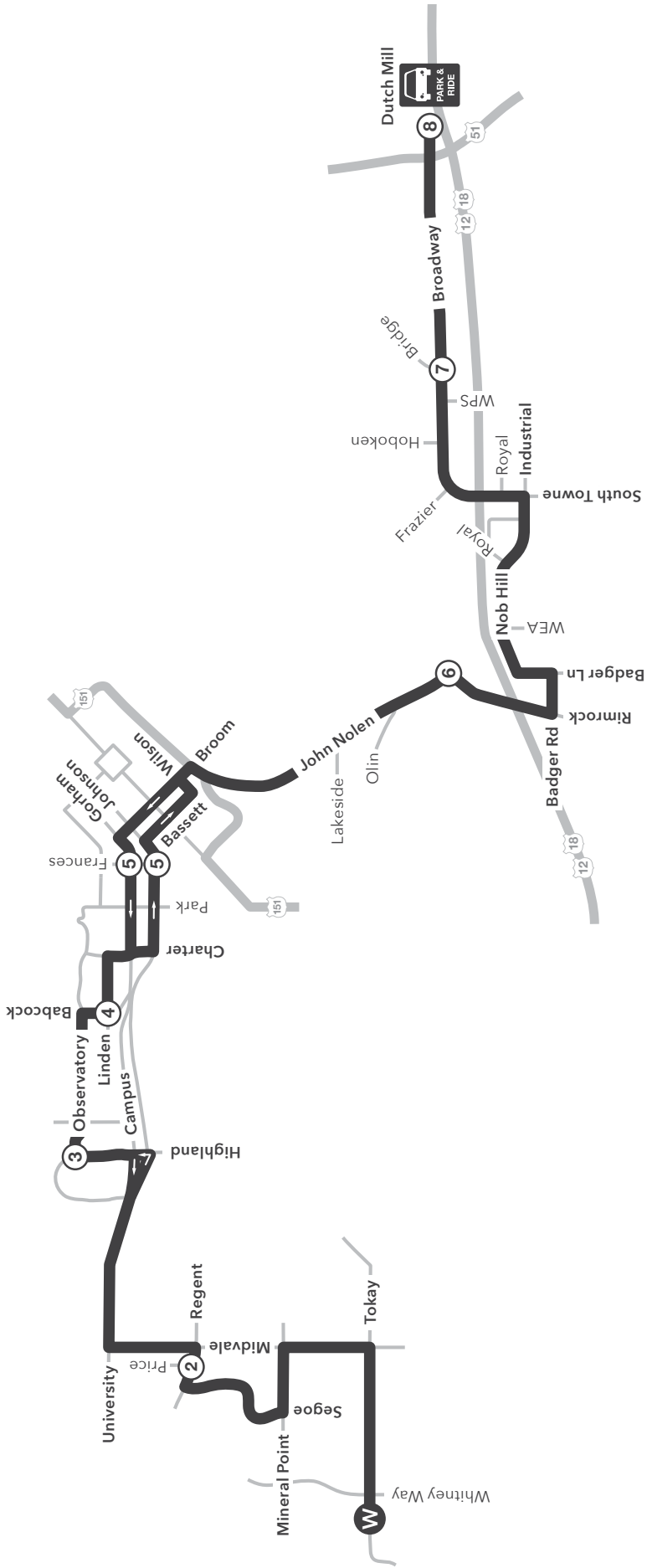
## ROUTE 10

Weekday

Union Corners // University Row

From Route	North & East Wash	North & Mifflin	Jenifer & Ingersoll	Doty & Broom	Gorham & Ingersoll	University & Frances	University & Randall	Highland & Waisman Cntr	Sheboygan & Eau Claire	Whitney & University	To Route
	9	10	8	7	6	5	4	3	2	1	
-	-	5:57	6:06	6:12	-	6:17	6:22	6:30	6:38	6:42	10
-	6:17	-	-	-	6:25	6:33	6:38	-	6:48	6:52	10
-	-	6:27	6:36	6:42	-	6:47	6:52	7:00	7:08	7:12	10
-	6:47	-	-	-	6:55	7:03	7:08	-	7:18	7:22	10
-	-	6:57	7:06	7:12	-	7:17	7:22	7:30	7:38	7:42	10
10	7:17	-	-	-	7:25	7:33	7:38	-	7:48	7:52	10
10	-	7:27	7:36	7:42	-	7:47	7:52	8:00	8:08	8:12	10
10	7:47	-	-	-	7:55	8:03	8:08	-	8:18	8:22	10
10	-	7:57	8:06	8:12	-	8:17	8:22	8:30	8:38	8:42	10
10	8:17	-	-	-	8:25	8:33	8:38	-	8:48	8:52	10
10	-	8:27	8:36	8:42	-	8:47	8:52	9:00	9:08	9:12	10
10	8:47	-	-	-	8:55	9:03	9:08	-	9:18	9:22	10
10	-	8:57	9:06	9:12	-	9:17	9:22	9:30	9:38	9:42	10
10	9:17	-	-	-	9:25	9:33	9:38	-	9:48	9:52	10
10	-	9:27	9:36	9:42	-	9:47	9:52	10:00	10:08	10:12	10
10	9:47	-	-	-	9:55	10:03	10:08	-	10:18	10:22	10
10	-	9:57	10:06	10:12	-	10:17	10:22	10:30	10:38	10:42	10
-	10:17	-	-	-	10:25	10:33	10:38	-	10:48	10:52	10
-	-	10:27	10:36	10:42	-	10:47	10:52	11:00	11:08	11:12	10
10	10:47	-	-	-	10:55	11:03	11:08	-	11:18	11:22	10
10	-	10:57	11:06	11:12	-	11:17	11:22	11:30	11:38	11:42	10
-	11:17	-	-	-	11:25	11:33	11:38	-	11:48	11:52	10
10	-	11:27	11:36	11:42	-	11:47	11:52	12:00	12:08	12:12	10
10	11:47	-	-	-	11:55	12:03	12:08	-	12:18	12:22	10
10	-	11:57	12:06	12:12	-	12:17	12:22	12:30	12:38	12:42	10
10	12:17	-	-	-	12:25	12:33	12:38	-	12:48	12:52	10
10	-	12:27	12:36	12:42	-	12:47	12:52	1:00	1:08	1:12	10
10	12:47	-	-	-	12:55	1:03	1:08	-	1:18	1:22	10
10	-	12:57	1:06	1:12	-	1:17	1:22	1:30	1:38	1:42	10
10	1:17	-	-	-	1:25	1:33	1:38	-	1:48	1:52	10
10	-	1:27	1:36	1:42	-	1:47	1:52	2:00	2:08	2:12	10
-	1:47	-	-	-	1:55	2:03	2:08	-	2:18	2:22	10
-	-	1:57	2:06	2:12	-	2:17	2:22	2:30	2:38	2:42	10
10	2:17	-	-	-	2:25	2:33	2:38	-	2:48	2:52	10
-	-	2:27	2:36	2:42	-	2:47	2:52	3:00	3:08	3:12	10
10	2:47	-	-	-	2:55	3:03	3:08	-	3:18	3:22	10
10	-	2:57	3:06	3:12	-	3:17	3:22	3:30	3:38	3:42	10
10	3:17	-	-	-	3:25	3:33	3:38	-	3:48	3:52	10
10	-	3:27	3:36	3:42	-	3:47	3:52	4:00	4:08	4:12	10
10	3:47	-	-	-	3:55	4:03	4:08	-	4:18	4:22	10
10	-	3:57	4:06	4:12	-	4:17	4:22	4:30	4:38	4:42	10
10	4:17	-	-	-	4:25	4:33	4:38	-	4:48	4:52	10
10	-	4:27	4:36	4:42	-	4:47	4:52	5:00	5:08	5:12	10
10	4:47	-	-	-	4:55	5:03	5:08	-	5:18	5:22	10
10	-	4:57	5:06	5:12	-	5:17	5:22	5:30	5:38	5:42	10
10	5:17	-	-	-	5:25	5:33	5:38	-	5:48	5:52	10
10	-	5:27	5:36	5:42	-	5:47	5:52	6:00	6:08	6:12	-

# ROUTE 11 MAP



# ROUTE 11

## ROUTE 11

Weekday a.m.

West Transfer Point // UW Campus // Dutch Mill

From Route	West Transfer Point	Regent & Price	Highland & UW Hospital	Babcock & Linden	Johnson & Frances	John Nolen & Rimrock	Broadway & Bridge	Dutch Mill Park & Ride	To Route
	W	2	3	4	5	6	7	8	
12	6:30	6:41	6:52	6:57	7:03	7:12	7:23	7:28	12
12	7:30	7:41	7:52	7:57	8:03	8:12	8:23	8:28	12
12	8:30	8:41	8:51	8:56	9:02	-	-	-	-
12	9:30	9:41	9:51	9:56	10:02	-	-	-	-

## ROUTE 11

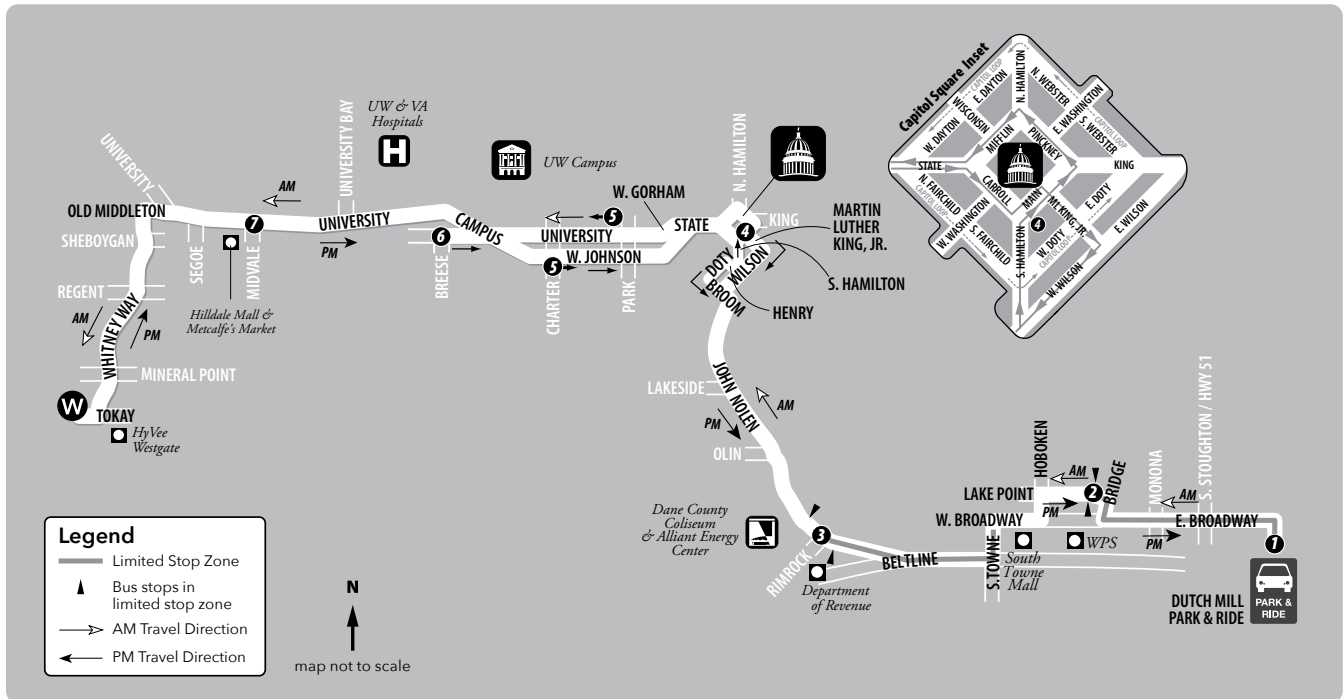
Weekday p.m.

Dutch Mill // UW Campus // West Transfer Point

From Route	Dutch Mill Park & Ride	Broadway & Bridge	John Nolen & Rimrock	University & Frances	Babcock & Linden	Highland & UW Hospital	Regent & Price	West Transfer Point	To Route
	8	7	6	5	4	3	2	W	
-	-	-	-	2:53	2:58	3:04	3:14	3:25	12
12	3:25	3:31	3:43	3:53	3:58	4:04	4:14	4:25	12
12	4:25	4:31	4:43	4:53	4:58	5:04	5:14	5:25	12
12	5:25	5:31	5:42	5:52	5:57	6:03	6:12	6:22	-

# ROUTE 12 MAP

# ROUTE 12



## ROUTE 12

Weekday a.m.

Dutch Mill // Capitol Square // West Transfer Point

From Route	Dutch Mill Park & Ride	Lake Point & Bridge	John Nolen & Rimrock	Main & Carroll	University & Park	University & Breese	University & Midvale	West Transfer Point	To Route
→	①	②	③	④	⑤	⑥	⑦	W	→
-	5:45	5:51	5:56	6:04	6:11	-	6:17	6:25	11
-	6:40	6:47	6:52	7:00	7:09	-	7:16	7:24	11
11	7:40	7:47	7:52	8:00	8:09	-	8:16	8:24	11
11	8:40	8:47	8:52	9:00	9:09	-	9:16	9:24	11

## ROUTE 12

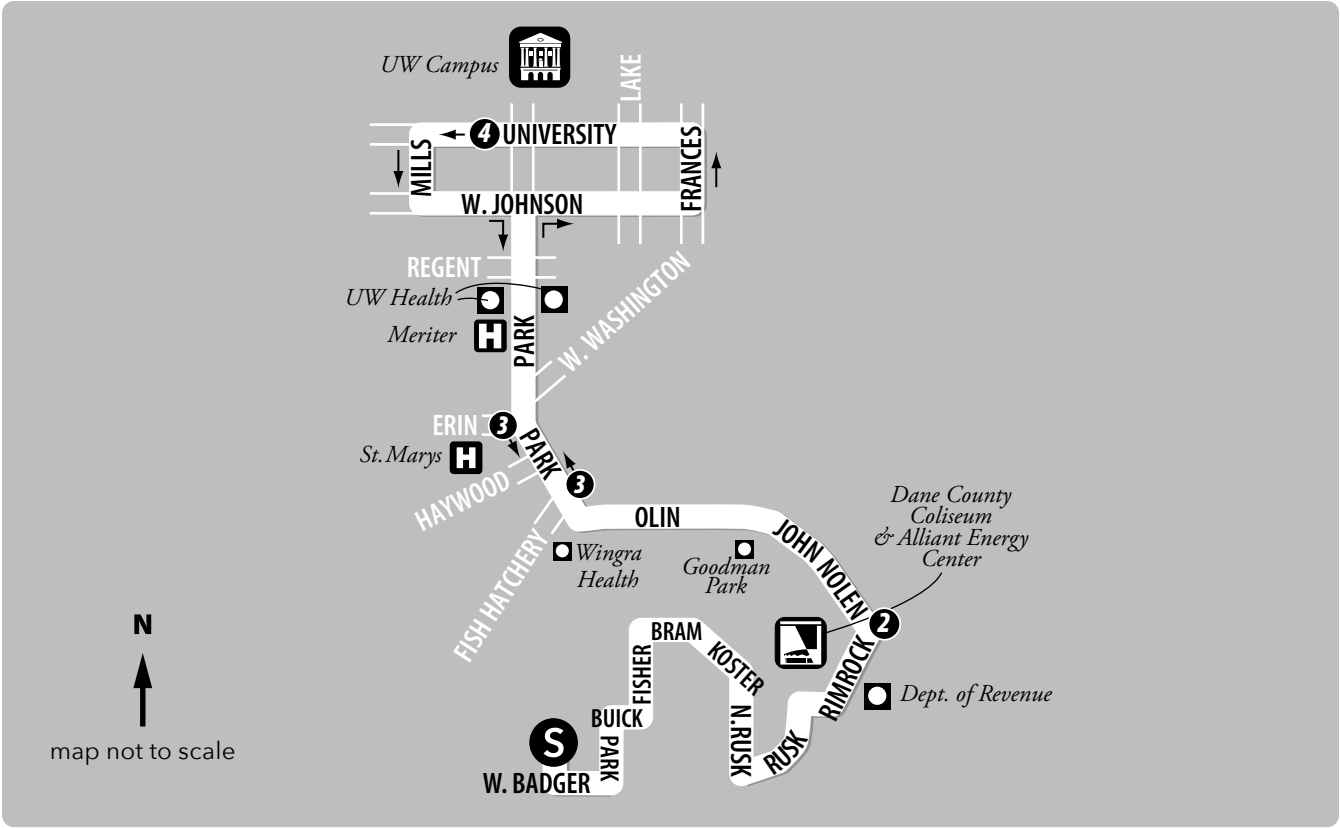
Weekday p.m.

West Transfer Point // Capitol Square // Dutch Mill

From Route	West Transfer Point	University & Midvale	University & Breese	Johnson & Charter	Main & Carroll	John Nolen & Rimrock	Lake Point & Bridge	Dutch Mill Park & Ride	To Route
→	W	⑦	⑥	⑤	④	③	②	①	→
-	-	-	2:45	2:48	2:58	3:07	3:13	3:20	11
11	3:30	3:39	-	3:46	3:56	4:04	4:10	4:18	11
11	4:30	4:39	-	4:46	4:56	5:04	5:10	5:18	11
11	5:30	5:39	-	5:46	5:56	6:04	6:10	6:18	-

# ROUTE 13

## ROUTE 13 MAP



### ROUTE 13

Weekday – South Transfer Point // UW Campus

From Route	South Transfer Point	John Nolen & Rimrock	Park & Fish Hatch	University & Park	To Route
→	<b>S</b>	2	3	4	→
-	5:40	5:48	5:53	6:02	13
16	6:30	6:39	6:44	6:53	13
16	7:30	7:39	7:44	7:53	13
16	8:30	8:39	8:44	8:53	13
16	9:30	9:39	9:44	9:53	13
16	10:30	10:39	10:44	10:53	13
16	11:30	11:39	11:44	11:53	13
16	12:30	12:39	12:44	12:53	13
16	1:30	1:39	1:44	1:53	13
16	2:30	2:39	2:44	2:53	13
16	3:30	3:39	3:44	3:53	13
16	4:30	4:39	4:44	4:53	13
16	5:30	5:39	5:44	5:53	13
16	6:30	6:39	6:44	6:53	13
16	7:30	7:39	7:44	7:53	13
16	8:30	8:39	8:44	8:53	13
16	9:30	9:39	9:44	9:53	13
16	10:30	10:38	10:43	10:50	13

### ROUTE 13

Weekday – UW Campus // South Transfer Point

From Route	University & Park	Park & Erin	John Nolen & Rimrock	South Transfer Point	To Route
→	4	3	2	<b>S</b>	→
13	6:06	6:11	6:18	6:26	40
13	7:02	7:07	7:14	7:22	40
13	8:02	8:07	8:14	8:22	40
13	9:02	9:07	9:14	9:22	40
13	10:02	10:07	10:14	10:22	40
13	11:02	11:07	11:14	11:22	40
13	12:02	12:07	12:14	12:22	40
13	1:02	1:07	1:14	1:22	40
13	2:02	2:07	2:14	2:22	40
13	3:02	3:07	3:14	3:22	40
13	4:02	4:07	4:14	4:22	40
13	5:02	5:07	5:14	5:22	40
13	6:02	6:07	6:14	6:22	40
13	7:02	7:07	7:14	7:22	40
13	8:02	8:07	8:14	8:22	40
13	9:02	9:07	9:14	9:22	40
13	10:02	10:07	10:14	10:22	40
13	10:55	11:00	11:07	11:15	-



# ROUTE 13

Weekend / Holiday

STP // UW Campus

From Route	South Transfer Point	John Nolen & Rimrock	Park & Fish Hatch	University & Park	To Route
→	<b>S</b>	<b>2</b>	<b>3</b>	<b>4</b>	→
16	6:30	6:39	6:44	6:53	13
16	7:30	7:39	7:44	7:53	13
16	8:30	8:39	8:44	8:53	13
16	9:30	9:39	9:44	9:53	13
16	10:30	10:39	10:44	10:53	13
16	11:30	11:39	11:44	11:53	13
16	<b>12:30</b>	<b>12:39</b>	<b>12:44</b>	<b>12:53</b>	13
16	1:30	1:39	1:44	1:53	13
16	2:30	2:39	2:44	2:53	13
-	3:30	3:39	3:44	3:53	13
16	4:30	4:39	4:44	4:53	13
16	5:30	5:39	5:44	5:53	13
16	6:30	6:39	6:44	6:53	13
16	7:30	7:39	7:44	7:53	13
16	8:30	8:39	8:44	8:53	13
16	9:30	9:39	9:44	9:53	13

# ROUTE 13

Weekend / Holiday

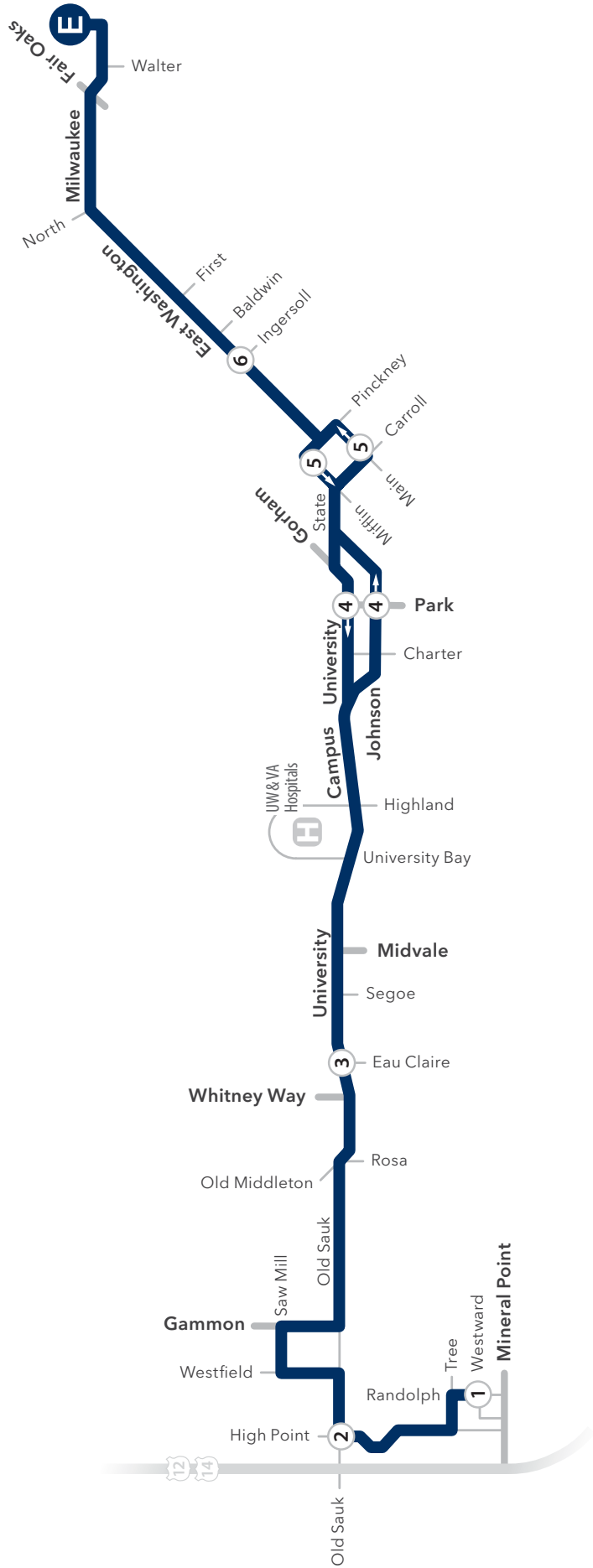
UW Campus // STP

From Route	University & Park	Park & Erin	John Nolen & Rimrock	South Transfer Point	To Route
→	<b>4</b>	<b>3</b>	<b>2</b>	<b>S</b>	→
-	6:06	6:11	6:18	6:26	40
13	7:02	7:07	7:14	7:22	40
13	8:02	8:07	8:14	8:22	40
13	9:02	9:07	9:14	9:22	40
13	10:02	10:07	10:14	10:22	40
13	11:02	11:07	11:14	11:22	40
13	<b>12:02</b>	<b>12:07</b>	<b>12:14</b>	<b>12:22</b>	40
13	1:02	1:07	1:14	1:22	40
13	2:02	2:07	2:14	2:22	40
13	3:02	3:07	3:14	3:22	40
13	4:02	4:07	4:14	4:22	40
13	5:02	5:07	5:14	5:22	40
13	6:02	6:07	6:14	6:22	40
13	7:02	7:07	7:14	7:22	40
13	8:02	8:07	8:14	8:22	40
13	9:02	9:07	9:14	9:22	40
13	10:02	10:07	10:14	10:22	40

# ROUTE 13

Trip is NOT operated on holidays.

# ROUTE 15 MAP



# ROUTE 15

Weekday

High Point // Capitol Square // East Transfer Point

From Route	Randolph & Westward	Old Sauk & High Point	Old Middleton & Eau Claire	Johnson & Park	Main & Carroll	East Wash & Ingersoll	East Transfer Point	To Route
	1	2	3	4	5	6	Ⓜ	
-	6:15	6:18	6:32	6:43	6:53	6:59	7:09	15
15	6:45	6:48	7:02	7:13	7:23	7:29	7:39	15
15	7:15	7:18	7:32	7:43	7:53	7:59	8:09	15
15	7:45	7:48	8:02	8:13	8:23	8:29	8:39	15
15	8:15	8:18	8:32	8:43	8:53	8:59	-	-
15	8:45	8:48	9:02	9:13	9:23	9:29	9:39	15
15	9:15	9:18	9:32	9:43	9:53	9:59	-	-
15	9:45	9:48	10:02	10:13	10:23	10:29	10:39	15
15	10:45	10:48	11:02	11:13	11:23	11:29	11:39	15
15	11:45	11:48	12:02	12:13	12:23	12:29	12:39	15
15	12:45	12:48	1:02	1:13	1:23	1:29	1:39	-
15	1:45	1:48	2:02	2:13	2:23	2:29	2:39	-
15	2:45	2:48	3:02	3:13	3:23	3:29	3:39	15
-	3:15	3:18	3:32	3:43	3:53	3:59	4:09	15
15	3:45	3:48	4:02	4:13	4:23	4:29	4:39	15
15	4:15	4:18	4:32	4:43	4:53	4:59	5:09	15
15	4:45	4:48	5:02	5:13	5:23	5:29	5:39	15
15	5:15	5:18	5:32	5:43	5:53	5:59	6:09	-
15	5:45	5:48	6:02	6:13	6:23	6:29	6:39	15
15	6:45	6:48	7:02	7:13	7:23	7:29	7:39	15
15	7:45	7:48	8:02	8:13	8:23	8:29	8:39	15
15	8:45	8:48	9:02	9:13	9:23	9:29	9:39	15
15	9:45	9:48	10:02	10:13	10:23	10:29	-	-

All trips use High Point to Old Middleton. No trips travel via Junction or Sheboygan, see Routes 73 or 2, 8 & 10.

ROUTE 15

# ROUTE 15

## ROUTE 15

Weekday



East Transfer Point // Capitol Square // High Point

From Route	East Transfer Point	East Wash & Ingersoll	Mifflin & Pinckney	University & Park	Old Middleton & Eau Claire	High Point & Old Sauk	Randolph & Westward	To Route
→	<b>E</b>	6	5	4	3	2	1	→
-	5:45	5:57	6:03	6:11	6:22	6:34	6:38	15
-	6:15	6:27	6:33	6:41	6:52	7:04	7:08	15
-	6:45	6:57	7:03	7:11	7:22	7:34	7:38	15
15	7:15	7:27	7:33	7:41	7:52	8:04	8:08	15
15	7:45	7:57	8:03	8:11	8:22	8:34	8:38	15
15	8:15	8:27	8:33	8:41	8:52	9:04	9:08	15
15	8:45	8:57	9:03	9:11	9:22	9:34	9:38	15
15	9:45	9:57	10:03	10:11	10:22	10:34	10:38	15
15	10:45	10:57	11:03	11:11	11:22	11:34	11:38	15
15	11:45	11:57	<b>12:03</b>	<b>12:11</b>	<b>12:22</b>	<b>12:34</b>	<b>12:38</b>	15
15	<b>12:45</b>	<b>12:57</b>	<b>1:03</b>	<b>1:11</b>	<b>1:22</b>	<b>1:34</b>	<b>1:38</b>	15
-	1:45	1:57	2:03	2:11	2:22	2:34	2:38	15
-	2:45	2:57	3:03	3:11	3:22	3:34	3:38	15
-	-	3:27	3:33	3:41	3:52	4:04	4:08	15
15	3:45	3:57	4:03	4:11	4:22	4:34	4:38	15
15	4:15	4:27	4:33	4:41	4:52	5:04	5:08	15
15	4:45	4:57	5:03	5:11	5:22	5:34	5:38	15
15	5:15	5:27	5:33	5:41	5:52	6:04	6:08	-
15	5:45	5:57	6:03	6:11	6:22	6:34	6:38	15
15	6:45	6:57	7:03	7:11	7:22	7:34	7:38	15
15	7:45	7:57	8:03	8:11	8:22	8:34	8:38	15
15	8:45	8:57	9:03	9:11	9:22	9:34	9:38	15
15	9:45	9:57	10:03	10:11	10:22	10:34	10:38	-

All trips use Old Middleton to High Point. No trips travel via Sheboygan or Junction, see Routes 2, 8 & 10 or 73.

# ROUTE 16 MAP

## Legend

-  No stop zone
-  Bus stops at no stop zone

N



map not to scale



# ROUTE 16

## ROUTE 16

Weekday – South Transfer Point // East Transfer Point

From Route	South Transfer Point	Moorland & Rimrock	Broadway & Bridge	Pflaum & Alder	East Transfer Point	To Route
-	-	-	-	5:27	5:41	-
-	-	-	-	5:57	6:11	05
40	6:00	6:08	6:17	6:24	6:40	30
40	6:30	6:38	6:47	6:54	7:10	16
40	7:00	7:08	7:17	7:24	7:40	17
40	7:30	7:38	7:47	7:54	8:10	16
40	8:00	8:08	8:17	8:24	8:40	17
40	8:30	8:38	8:47	8:54	9:10	16
40	9:00	9:08	9:17	9:24	9:40	17
40	9:30	9:38	9:47	9:54	10:10	16
40	10:00	10:08	10:17	10:24	10:40	17
40	10:30	10:38	10:47	10:54	11:10	16
40	11:00	11:08	11:17	11:24	11:40	17
40	11:30	11:38	11:47	11:54	12:10	16
40	12:00	12:08	12:17	12:24	12:40	17
40	12:30	12:38	12:47	12:54	1:10	16
40	1:00	1:08	1:17	1:24	1:40	17
40	1:30	1:38	1:47	1:54	2:10	-
-	2:00	2:08	2:17	2:24	2:40	17
40	2:30	2:38	2:47	2:54	3:10	16
40	3:00	3:08	3:17	3:24	3:40	-
40	3:30	3:38	3:47	3:54	4:10	16
40	4:00	4:08	4:17	4:24	4:40	17
40	4:30	4:38	4:47	4:54	5:10	16
40	5:00	5:08	5:17	5:24	5:40	17
40	5:30	5:38	5:47	5:54	6:10	-
40	6:00	6:08	6:17	6:24	6:40	17
40	7:00	7:08	7:17	7:24	7:40	17
40	8:00	8:08	8:17	8:24	8:40	17
40	9:00	9:08	9:17	9:24	9:40	17
40	10:00	10:08	10:17	10:24	10:40	-
18	10:30	10:37	10:45	10:51	11:05	-

# ROUTE 16

Weekday – East Transfer Point // South Transfer Point

From Route	East Transfer Point	Pflaum & Alder	Broadway & Bridge	Moorland & Rimrock	South Transfer Point	To Route
-	-	-	5:37	5:46	5:56	40
-	-	-	6:07	6:16	6:26	13
-	6:15	6:27	6:33	6:42	6:55	40
17	6:45	6:57	7:03	7:12	7:25	13
16	7:15	7:27	7:33	7:42	7:55	40
17	7:45	7:57	8:03	8:12	8:25	13
16	8:15	8:27	8:33	8:42	8:55	40
17	8:45	8:57	9:03	9:12	9:25	13
16	9:15	9:27	9:33	9:42	9:55	-
17	9:45	9:57	10:03	10:12	10:25	13
16	10:15	10:27	10:33	10:42	10:55	40
17	10:45	10:57	11:03	11:12	11:25	13
16	11:15	11:27	11:33	11:42	11:55	40
17	11:45	11:57	12:03	12:12	12:25	13
16	12:15	12:27	12:33	12:42	12:55	40
17	12:45	12:57	1:03	1:12	1:25	13
16	1:15	1:27	1:33	1:42	1:55	40
17	1:45	1:57	2:03	2:12	2:25	13
-	2:15	2:27	2:33	2:42	2:55	40
-	2:45	2:57	3:03	3:12	3:25	13
16	3:15	3:27	3:33	3:42	3:55	40
17	3:45	3:57	4:03	4:12	4:25	13
16	4:15	4:27	4:33	4:42	4:55	40
17	4:45	4:57	5:03	5:12	5:25	13
16	5:15	5:27	5:33	5:42	5:55	-
17	5:45	5:57	6:03	6:12	6:25	13
17	6:45	6:57	7:03	7:12	7:25	13
17	7:45	7:57	8:03	8:12	8:25	13
17	8:45	8:57	9:03	9:12	9:25	13
17	9:45	9:57	10:03	10:12	10:25	13
17	10:45	10:56	11:01	11:09	11:20	-

# ROUTE 16

Weekend / Holiday

STP // ETP

From Route	South Transfer Point	Moorland & Rimrock	Broadway & Bridge	Pflaum & Alder	East Transfer Point	To Route
→	<b>S</b>	2	3	4	<b>E</b>	→
-	-	-	-	5:57	6:11	16
16	-	-	-	6:27	6:41	17
40	7:00	7:08	7:17	7:24	7:40	17
40	8:00	8:08	8:17	8:24	8:40	17
40	9:00	9:08	9:17	9:24	9:40	17
40	10:00	10:08	10:17	10:24	10:40	17
40	11:00	11:08	11:17	11:24	11:40	17
40	12:00	12:08	12:17	12:24	12:40	17
40	1:00	1:08	1:17	1:24	1:40	17
40	2:00	2:08	2:17	2:24	2:40	17
40	3:00	3:08	3:17	3:24	3:40	17
40	4:00	4:08	4:17	4:24	4:40	17
40	5:00	5:08	5:17	5:24	5:40	17
40	6:00	6:08	6:17	6:24	6:40	17
40	7:00	7:08	7:17	7:24	7:40	17
40	8:00	8:08	8:17	8:24	8:40	17
40	9:00	9:08	9:17	9:24	9:40	17
40	10:00	10:08	10:17	10:24	10:40	-
18	10:30	10:37	10:45	10:51	11:05	-

# ROUTE 16

Weekend / Holiday

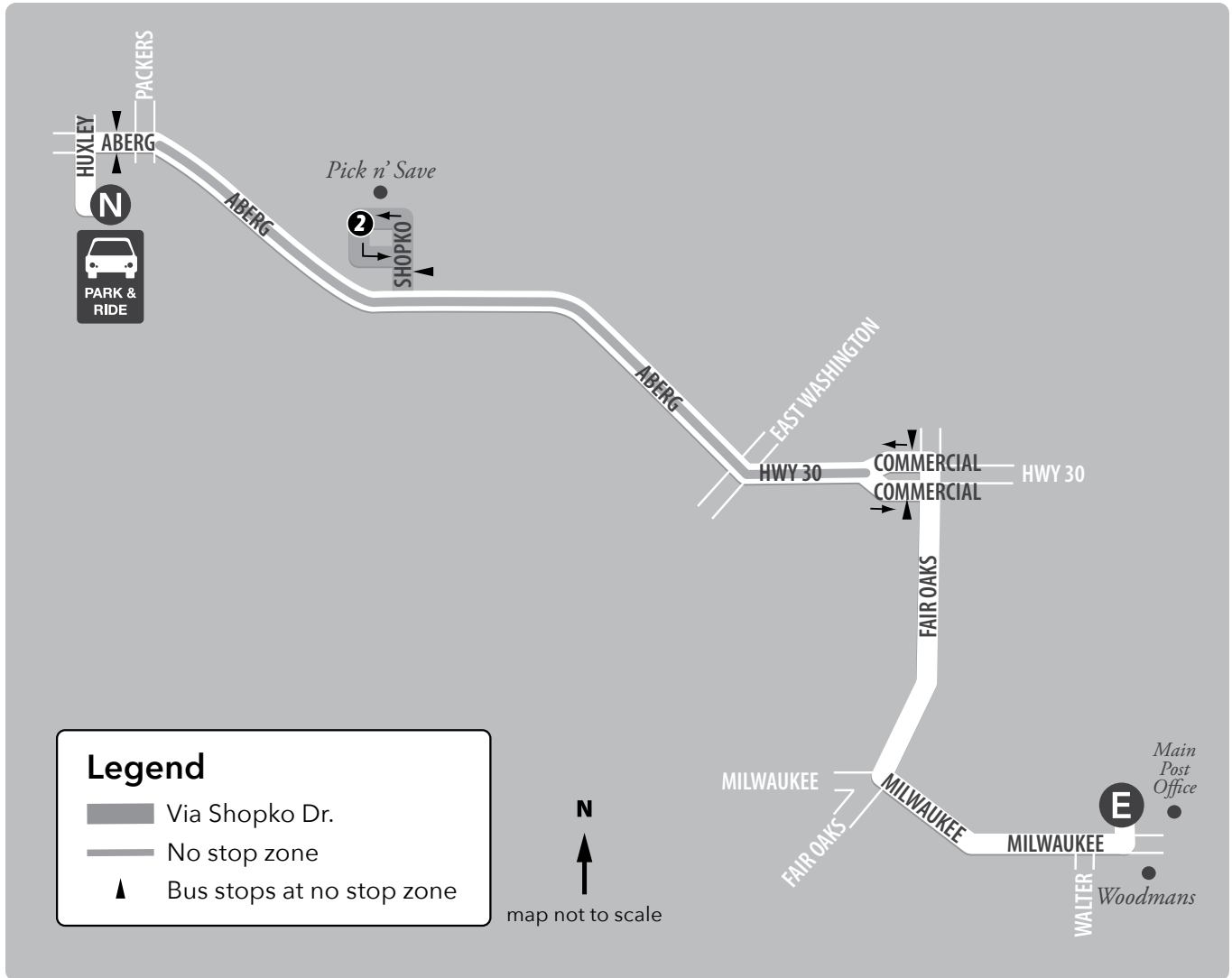
ETP // STP

From Route	East Transfer Point	Pflaum & Alder	Broadway & Bridge	Moorland & Rimrock	South Transfer Point	To Route
→	<b>E</b>	4	3	2	<b>S</b>	→
-	-	-	6:07	6:16	6:26	13
-	6:45	6:57	7:03	7:12	7:25	13
17	7:45	7:57	8:03	8:12	8:25	13
17	8:45	8:57	9:03	9:12	9:25	13
17	9:45	9:57	10:03	10:12	10:25	13
17	10:45	10:57	11:03	11:12	11:25	13
17	11:45	11:57	<b>12:03</b>	<b>12:12</b>	<b>12:25</b>	13
17	12:45	12:57	1:03	1:12	1:25	13
17	1:45	1:57	2:03	2:12	2:25	13
17	2:45	2:57	3:03	3:12	3:25	-
17	3:45	3:57	4:03	4:12	4:25	13
17	4:45	4:57	5:03	5:12	5:25	13
17	5:45	5:57	6:03	6:12	6:25	13
17	6:45	6:57	7:03	7:12	7:25	13
17	7:45	7:57	8:03	8:12	8:25	13
17	8:45	8:57	9:03	9:12	9:25	13
17	9:45	9:57	10:03	10:12	10:25	18
17	10:45	10:56	11:01	11:09	11:20	-

ROUTE 16

Trip is NOT operated on holidays.

# ROUTE 17 MAP





# ROUTE 17

Weekday

NTP // ETP

From Route	North Transfer Point	Shopko Dr & Pick 'N Save	East Transfer Point	To Route
	<b>N</b>	<b>2</b>	<b>E</b>	
–	6:30	6:33	6:43	16
17	7:00	7:03	7:13	31
17	7:30	7:33	7:43	16
17	8:00	8:03	8:13	31
17	8:30	8:33	8:43	16
17	9:00	9:03	9:13	31
17	9:30	9:33	9:43	16
17	10:00	10:03	10:13	31
17	10:30	10:33	10:43	16
17	11:00	11:03	11:13	31
17	11:30	11:33	11:43	16
17	<b>12:00</b>	<b>12:03</b>	<b>12:13</b>	31
17	<b>12:30</b>	<b>12:33</b>	<b>12:43</b>	16
17	<b>1:00</b>	<b>1:03</b>	<b>1:13</b>	31
17	<b>1:30</b>	<b>1:33</b>	<b>1:43</b>	16
17	<b>2:00</b>	<b>2:03</b>	<b>2:13</b>	31
17	<b>2:30</b>	<b>2:33</b>	<b>2:43</b>	–
17	<b>3:00</b>	<b>3:03</b>	<b>3:13</b>	31
–	<b>3:30</b>	<b>3:33</b>	<b>3:43</b>	16
17	<b>4:00</b>	<b>4:03</b>	<b>4:13</b>	31
17	<b>4:30</b>	<b>4:33</b>	<b>4:43</b>	16
17	<b>5:00</b>	<b>5:03</b>	<b>5:13</b>	31
17	<b>5:30</b>	<b>5:33</b>	<b>5:43</b>	16
17	<b>6:00</b>	<b>6:03</b>	<b>6:13</b>	31
17	<b>6:30</b>	<b>6:33</b>	<b>6:43</b>	16
17	<b>7:00</b>	<b>7:03</b>	<b>7:13</b>	31
17	<b>7:30</b>	<b>7:33</b>	<b>7:43</b>	16
17	<b>8:00</b>	<b>8:03</b>	<b>8:13</b>	31
17	<b>8:30</b>	<b>8:33</b>	<b>8:43</b>	16
17	<b>9:00</b>	<b>9:03</b>	<b>9:13</b>	31
17	<b>9:30</b>	<b>9:33</b>	<b>9:43</b>	16
17	<b>10:00</b>	<b>10:03</b>	<b>10:13</b>	31
02	<b>10:30</b>	<b>10:33</b>	<b>10:43</b>	16

# ROUTE 17

Weekday

ETP // NTP

From Route	East Transfer Point	Shopko Dr & Pick 'N Save	North Transfer Point	To Route
	<b>E</b>	<b>2</b>	<b>N</b>	
07	6:45	6:52	6:56	17
31	7:15	7:22	7:26	17
16	7:45	7:52	7:56	17
31	8:15	8:22	8:26	17
16	8:45	8:52	8:56	17
31	9:15	9:22	9:26	17
16	9:45	9:52	9:56	17
31	10:15	10:22	10:26	17
16	10:45	10:52	10:56	17
31	11:15	11:22	11:26	17
16	11:45	11:52	11:56	17
31	<b>12:15</b>	<b>12:22</b>	<b>12:26</b>	17
16	<b>12:45</b>	<b>12:52</b>	<b>12:56</b>	17
–	<b>1:15</b>	<b>1:22</b>	<b>1:26</b>	17
16	<b>1:45</b>	<b>1:52</b>	<b>1:56</b>	17
31	<b>2:15</b>	<b>2:22</b>	<b>2:26</b>	17
16	<b>2:45</b>	<b>2:52</b>	<b>2:56</b>	17
31	<b>3:15</b>	<b>3:22</b>	<b>3:26</b>	–
–	<b>3:45</b>	<b>3:52</b>	<b>3:56</b>	17
31	<b>4:15</b>	<b>4:22</b>	<b>4:26</b>	17
16	<b>4:45</b>	<b>4:52</b>	<b>4:56</b>	17
31	<b>5:15</b>	<b>5:22</b>	<b>5:26</b>	17
16	<b>5:45</b>	<b>5:52</b>	<b>5:56</b>	17
31	<b>6:15</b>	<b>6:22</b>	<b>6:26</b>	17
16	<b>6:45</b>	<b>6:52</b>	<b>6:56</b>	17
31	<b>7:15</b>	<b>7:22</b>	<b>7:26</b>	17
16	<b>7:45</b>	<b>7:52</b>	<b>7:56</b>	17
31	<b>8:15</b>	<b>8:22</b>	<b>8:26</b>	17
16	<b>8:45</b>	<b>8:52</b>	<b>8:56</b>	17
31	<b>9:15</b>	<b>9:22</b>	<b>9:26</b>	17
16	<b>9:45</b>	<b>9:52</b>	<b>9:56</b>	17
05	<b>10:15</b>	<b>10:22</b>	<b>10:26</b>	22

ROUTE 17

# ROUTE 17

## ROUTE 17

Weekend / Holiday

NTP // ETP

From Route	North Transfer Point	Shopko Dr at Pick 'N Save	East Transfer Point	To Route
	<b>N</b>	<b>2</b>	<b>E</b>	
17	7:00	7:03	7:13	31
17	7:30	7:33	7:43	16
17	8:00	8:03	8:13	31
17	8:30	8:33	8:43	16
17	9:00	9:03	9:13	31
17	9:30	9:33	9:43	16
17	10:00	10:03	10:13	31
17	10:30	10:33	10:43	16
17	11:00	11:03	11:13	31
17	11:30	11:33	11:43	16
17	<b>12:00</b>	<b>12:03</b>	<b>12:13</b>	31
17	<b>12:30</b>	<b>12:33</b>	<b>12:43</b>	16
17	1:00	1:03	1:13	31
-	1:30	1:33	1:43	16
17	2:00	2:03	2:13	31
17	2:30	2:33	2:43	16
17	3:00	3:03	3:13	31
-	3:30	3:33	3:43	16
-	4:00	4:03	4:13	31
17	4:30	4:33	4:43	16
17	5:00	5:03	5:13	31
17	5:30	5:33	5:43	16
17	6:00	6:03	6:13	31
17	6:30	6:33	6:43	16
17	7:00	7:03	7:13	31
17	7:30	7:33	7:43	16
17	8:00	8:03	8:13	31
17	8:30	8:33	8:43	16
17	9:00	9:03	9:13	31
17	9:30	9:33	9:43	16
17	10:00	10:03	10:13	31
17	10:30	10:33	10:43	16

# ROUTE 17

Weekend / Holiday

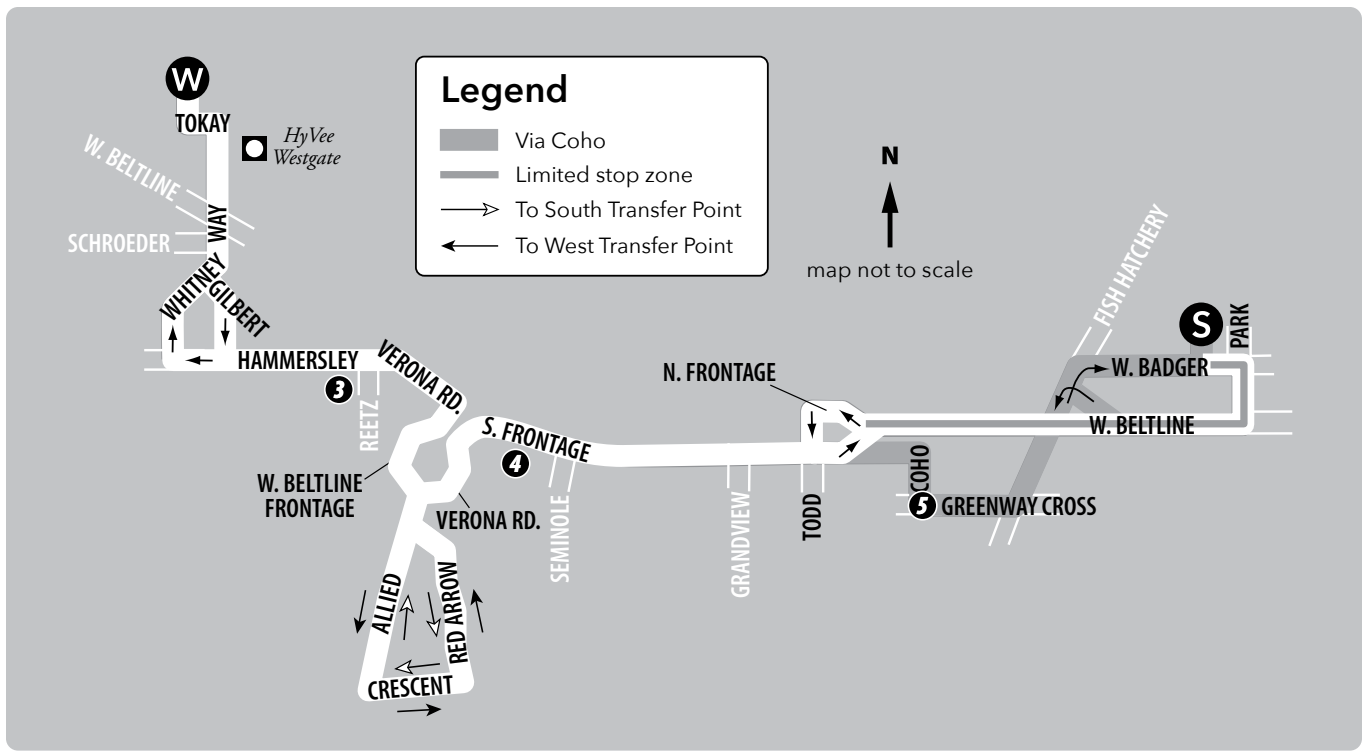
ETP // NTP

From Route	East Transfer Point	Shopko Dr at Pick 'N Save	North Transfer Point	To Route
	<b>E</b>	<b>2</b>	<b>N</b>	
16	6:45	6:52	6:56	17
31	7:15	7:22	7:26	17
16	7:45	7:52	7:56	17
31	8:15	8:22	8:26	17
16	8:45	8:52	8:56	17
31	9:15	9:22	9:26	17
16	9:45	9:52	9:56	17
31	10:15	10:22	10:26	17
16	10:45	10:52	10:56	17
31	11:15	11:22	11:26	17
16	11:45	11:52	11:56	17
31	<b>12:15</b>	<b>12:22</b>	<b>12:26</b>	17
16	<b>12:45</b>	<b>12:52</b>	<b>12:56</b>	17
31	1:15	1:22	1:26	-
16	1:45	1:52	1:56	17
31	2:15	2:22	2:26	17
16	2:45	2:52	2:56	17
31	3:15	3:22	3:26	-
16	3:45	3:52	3:56	-
-	4:15	4:22	4:26	17
16	4:45	4:52	4:56	17
31	5:15	5:22	5:26	17
16	5:45	5:52	5:56	17
31	6:15	6:22	6:26	17
16	6:45	6:52	6:56	17
31	7:15	7:22	7:26	17
16	7:45	7:52	7:56	17
31	8:15	8:22	8:26	17
16	8:45	8:52	8:56	17
31	9:15	9:22	9:26	17
16	9:45	9:52	9:56	17
31	10:15	10:22	10:26	17

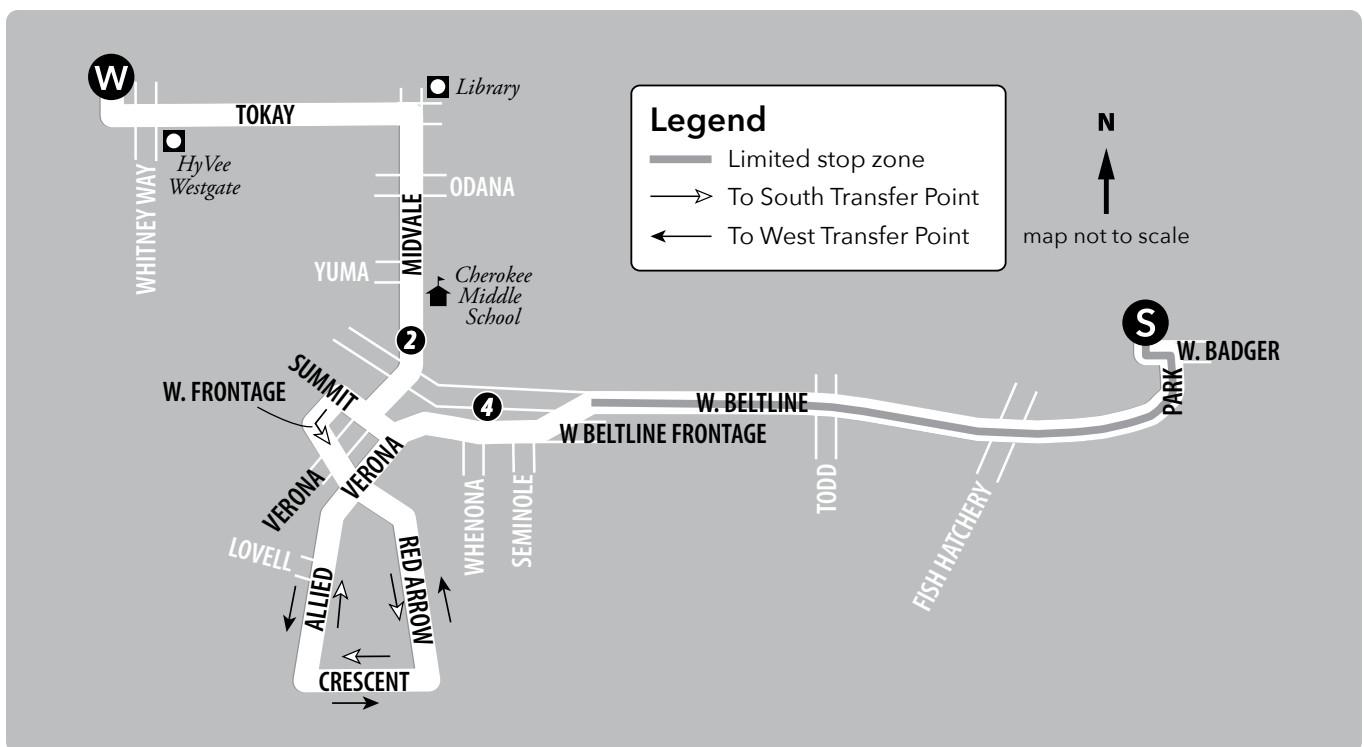
Trip is NOT operated on holidays.

# ROUTE 18 MAPS

## Hammersley & Coho Map



## Midvale Map



# ROUTE 18

## ROUTE 18

Weekday

West Transfer Point // South Transfer Point

From Route	West Transfer Point	Midvale & Nakoma	Hammersley & Reetz	Frontage & Whenona	Greenway Cross & Coho	South Transfer Point	To Route
	<b>W</b>	<b>2</b>	<b>3</b>	<b>4</b>	<b>5</b>	<b>S</b>	
18	6:00	-	6:05%	6:14	6:20	6:25	05
18	6:30	6:35	-	6:45	-	6:55	04
18	7:00	-	7:05#	7:14	-	7:25	05
18	7:30	7:35	-	7:45	-	7:55	04
18	8:00	-	8:05#	8:14	-	8:25	05
18	8:30	8:35	-	8:45	-	8:55	04
18	9:00	-	9:05#	9:14	-	9:25	05
18	9:30	9:35	-	9:45	-	9:55	04
18	10:00	-	10:05#	10:14	-	10:25	05
18	10:30	10:35	-	10:45	-	10:55	04
18	11:00	-	11:05#	11:14	-	11:25	05
18	11:30	11:35	-	11:45	-	11:55	04
18	<b>12:00</b>	-	<b>12:05#</b>	<b>12:14</b>	-	<b>12:25</b>	05
18	<b>12:30</b>	<b>12:35</b>	-	<b>12:45</b>	-	<b>12:55</b>	04
18	<b>1:00</b>	-	<b>1:05#</b>	<b>1:14</b>	-	<b>1:25</b>	05
18	<b>1:30</b>	<b>1:35</b>	-	<b>1:45</b>	-	<b>1:55</b>	04
18	<b>2:00</b>	-	<b>2:05#</b>	<b>2:14</b>	-	<b>2:25</b>	05
18	<b>2:30</b>	<b>2:35</b>	-	<b>2:45</b>	-	<b>2:55</b>	-
18	<b>3:00</b>	-	<b>3:05#</b>	<b>3:14</b>	-	<b>3:25</b>	05
18	<b>3:30</b>	<b>3:35</b>	-	<b>3:45</b>	-	<b>3:55</b>	04
18	<b>4:00</b>	-	<b>4:05#</b>	<b>4:14</b>	-	<b>4:25</b>	05
18	<b>4:30</b>	<b>4:35</b>	-	<b>4:45</b>	-	<b>4:55</b>	04
18	<b>5:00</b>	-	<b>5:05#</b>	<b>5:14</b>	-	<b>5:25</b>	05
18	<b>5:30</b>	<b>5:35</b>	-	<b>5:45</b>	-	<b>5:55</b>	04
18	<b>6:00</b>	-	<b>6:05%</b>	<b>6:14</b>	<b>6:20</b>	<b>6:25</b>	05
18	<b>6:30</b>	<b>6:35</b>	-	<b>6:45</b>	-	<b>6:55</b>	04
18	<b>7:00</b>	-	<b>7:05%</b>	<b>7:14</b>	<b>7:20</b>	<b>7:25</b>	05
18	<b>7:30</b>	<b>7:35</b>	-	<b>7:45</b>	-	<b>7:55</b>	04
18	<b>8:00</b>	-	<b>8:05%</b>	<b>8:14</b>	<b>8:20</b>	<b>8:25</b>	05
18	<b>8:30</b>	<b>8:35</b>	-	<b>8:45</b>	-	<b>8:55</b>	04
18	<b>9:00</b>	-	<b>9:05%</b>	<b>9:14</b>	<b>9:20</b>	<b>9:25</b>	05
18	<b>9:30</b>	<b>9:35</b>	-	<b>9:45</b>	-	<b>9:55</b>	04
02	<b>10:00</b>	-	<b>10:05%</b>	<b>10:14</b>	<b>10:20</b>	<b>10:25</b>	16
07	<b>10:30</b>	<b>10:35</b>	-	<b>10:45</b>	-	<b>10:55</b>	-
07	<b>11:00</b>	-	<b>11:05%</b>	<b>11:14</b>	<b>11:20</b>	<b>11:25</b>	-

% Bus travels via Hammersley and Coho. Trip does not use Beltline Hwy.

# Bus travels via Hammersley. Trip uses Beltline with no stops between Todd and the South Transfer Point.

All other trips operate via Midvale and use Beltline with no stops between Seminole and the South Transfer Point.

# ROUTE 18

Weekday

South Transfer Point // West Transfer Point

From Route	South Transfer Point	Greenway Cross & Coho	Frontage & Whenona	Hammersley & Reetz	Midvale & Nakoma	West Transfer Point	To Route
	<b>S</b>	5	4	3	2	<b>W</b>	
-	5:30%	5:34	5:40	5:49	-	5:55	18
04	6:00%	6:04	6:10	6:19	-	6:25	18
05	6:30	-	6:35	-	6:45	6:55	18
04	7:00#	-	7:07	7:17	-	7:25	18
05	7:30	-	7:35	-	7:45	7:55	18
04	8:00#	-	8:07	8:17	-	8:25	18
05	8:30	-	8:35	-	8:45	8:55	18
04	9:00#	-	9:07	9:17	-	9:25	18
05	9:30	-	9:35	-	9:45	9:55	18
04	10:00#	-	10:07	10:17	-	10:25	18
05	10:30	-	10:35	-	10:45	10:55	18
04	11:00#	-	11:07	11:17	-	11:25	18
05	11:30	-	11:35	-	11:45	11:55	18
04	12:00#	-	12:07	12:17	-	12:25	18
05	12:30	-	12:35	-	12:45	12:55	18
04	1:00#	-	1:07	1:17	-	1:25	18
05	1:30	-	1:35	-	1:45	1:55	18
04	2:00#	-	2:07	2:17	-	2:25	18
05	2:30	-	2:35	-	2:45	2:55	18
-	3:00#	-	3:07	3:17	-	3:25	18
-	3:30	-	3:35	-	3:45	3:55	18
04	4:00#	-	4:07	4:17	-	4:25	18
05	4:30	-	4:35	-	4:45	4:55	18
04	5:00#	-	5:07	5:17	-	5:25	18
05	5:30	-	5:35	-	5:45	5:55	18
04	6:00%	6:04	6:10	6:19	-	6:25	18
05	6:30	-	6:35	-	6:45	6:55	18
04	7:00%	7:04	7:10	7:19	-	7:25	18
05	7:30	-	7:35	-	7:45	7:55	18
04	8:00%	8:04	8:10	8:19	-	8:25	18
05	8:30	-	8:35	-	8:45	8:55	18
04	9:00%	9:04	9:10	9:19	-	9:25	18
05	9:30	-	9:35	-	9:45	9:55	52
04	10:00%	10:04	10:10	10:19	-	10:25	50
05	10:30	-	10:35	-	10:45	10:55	-

% Bus uses Beltline with no stops between the South Transfer Point and Fish Hatchery. Trip travels via Coho and Hammersley.

# Bus uses Beltline with no stops between the South Transfer Point and Todd. Trip travels via Hammersley.

All other trips use Beltline with no stops between the South Transfer Point and Seminole. Trips travel via Midvale.

ROUTE 18

# ROUTE 18

## ROUTE 18

Weekend / Holiday

West Transfer Point // South Transfer Point

From Route	West Transfer Point	Midvale & Nakoma	Hammersley & Reetz	Frontage & Whenona	Greenway Cross & Coho	South Transfer Point	To Route
	<b>W</b>	2	3	4	5	<b>S</b>	
-	6:30	6:35	-	6:45	-	6:55	04
18	7:00	-	7:05%	7:14	7:20	7:25	05
59	7:30	7:35	-	7:45	-	7:55	04
18	8:00	-	8:05%	8:14	8:20	8:25	05
59	8:30	8:35	-	8:45	-	8:55	04
18	9:00	-	9:05%	9:14	9:20	9:25	05
59	9:30	9:35	-	9:45	-	9:55	04
18	10:00	-	10:05%	10:14	10:20	10:25	05
59	10:30	10:35	-	10:45	-	10:55	04
18	11:00	-	11:05%	11:14	11:20	11:25	05
59	11:30	11:35	-	11:45	-	11:55	04
18	<b>12:00</b>	-	<b>12:05%</b>	<b>12:14</b>	<b>12:20</b>	<b>12:25</b>	05
59	<b>12:30</b>	<b>12:35</b>	-	<b>12:45</b>	-	<b>12:55</b>	04
18	<b>1:00</b>	-	<b>1:05%</b>	<b>1:14</b>	<b>1:20</b>	<b>1:25</b>	05
-	<b>1:30</b>	<b>1:35</b>	-	<b>1:45</b>	-	<b>1:55</b>	04
18	<b>2:00</b>	-	<b>2:05%</b>	<b>2:14</b>	<b>2:20</b>	<b>2:25</b>	05
59	<b>2:30</b>	<b>2:35</b>	-	<b>2:45</b>	-	<b>2:55</b>	04
18	<b>3:00</b>	-	<b>3:05%</b>	<b>3:14</b>	<b>3:20</b>	<b>3:25</b>	05
59	<b>3:30</b>	<b>3:35</b>	-	<b>3:45</b>	-	<b>3:55</b>	04
18	<b>4:00</b>	-	<b>4:05%</b>	<b>4:14</b>	<b>4:20</b>	<b>4:25</b>	05
59	<b>4:30</b>	<b>4:35</b>	-	<b>4:45</b>	-	<b>4:55</b>	04
18	<b>5:00</b>	-	<b>5:05%</b>	<b>5:14</b>	<b>5:20</b>	<b>5:25</b>	05
59	<b>5:30</b>	<b>5:35</b>	-	<b>5:45</b>	-	<b>5:55</b>	04
18	<b>6:00</b>	-	<b>6:05%</b>	<b>6:14</b>	<b>6:20</b>	<b>6:25</b>	05
59	<b>6:30</b>	<b>6:35</b>	-	<b>6:45</b>	-	<b>6:55</b>	04
18	<b>7:00</b>	-	<b>7:05%</b>	<b>7:14</b>	<b>7:20</b>	<b>7:25</b>	05
59	<b>7:30</b>	<b>7:35</b>	-	<b>7:45</b>	-	<b>7:55</b>	04
18	<b>8:00</b>	-	<b>8:05%</b>	<b>8:14</b>	<b>8:20</b>	<b>8:25</b>	05
59	<b>8:30</b>	<b>8:35</b>	-	<b>8:45</b>	-	<b>8:55</b>	04
18	<b>9:00</b>	-	<b>9:05%</b>	<b>9:14</b>	<b>9:20</b>	<b>9:25</b>	05
59	<b>9:30</b>	<b>9:35</b>	-	<b>9:45</b>	-	<b>9:55</b>	04
18	<b>10:00</b>	-	<b>10:05%</b>	<b>10:14</b>	<b>10:20</b>	<b>10:25</b>	16
02	<b>10:30</b>	<b>10:35</b>	-	<b>10:45</b>	-	<b>10:55</b>	-
07	<b>11:00</b>	-	<b>11:05%</b>	<b>11:14</b>	<b>11:20</b>	<b>11:25</b>	-

Trip is NOT operated on holidays.

% Bus travels via Hammersley and Coho. Trip does not use Beltline Hwy.

All other trips operate via Midvale and use Beltline with no stops between Seminole and the South Transfer Point.

# ROUTE 18

Weekend / Holiday

South Transfer Point // West Transfer Point

From Route	South Transfer Point	Greenway Cross & Coho	Frontage & Whenona	Hammersley & Reetz	Midvale & Nakoma	West Transfer Point	To Route
→	<b>S</b>	5	4	3	2	<b>W</b>	→
-	-	-	6:10	6:19	-	6:25	02
05	6:30%	6:34	6:40	6:49	-	6:55	18
04	7:00%	7:04	7:10	7:19	-	7:25	59
05	7:30	-	7:35	-	7:45	7:55	18
04	8:00%	8:04	8:10	8:19	-	8:25	59
05	8:30	-	8:35	-	8:45	8:55	18
04	9:00%	9:04	9:10	9:19	-	9:25	59
05	9:30	-	9:35	-	9:45	9:55	18
04	10:00%	10:04	10:10	10:19	-	10:25	59
05	10:30	-	10:35	-	10:45	10:55	18
04	11:00%	11:04	11:10	11:19	-	11:25	59
05	11:30	-	11:35	-	11:45	11:55	18
04	<b>12:00%</b>	<b>12:04</b>	<b>12:10</b>	<b>12:19</b>	-	<b>12:25</b>	59
05	<b>12:30</b>	-	<b>12:35</b>	-	<b>12:45</b>	<b>12:55</b>	18
04	<b>1:00%</b>	<b>1:04</b>	<b>1:10</b>	<b>1:19</b>	-	<b>1:25</b>	59
05	<b>1:30</b>	-	<b>1:35</b>	-	<b>1:45</b>	<b>1:55</b>	18
04	<b>2:00%</b>	<b>2:04</b>	<b>2:10</b>	<b>2:19</b>	-	<b>2:25</b>	-
05	<b>2:30</b>	-	<b>2:35</b>	-	<b>2:45</b>	<b>2:55</b>	18
-	<b>3:00%</b>	<b>3:04</b>	<b>3:10</b>	<b>3:19</b>	-	<b>3:25</b>	59
-	<b>3:30</b>	-	<b>3:35</b>	-	<b>3:45</b>	<b>3:55</b>	18
04	<b>4:00%</b>	<b>4:04</b>	<b>4:10</b>	<b>4:19</b>	-	<b>4:25</b>	59
05	<b>4:30</b>	-	<b>4:35</b>	-	<b>4:45</b>	<b>4:55</b>	18
04	<b>5:00%</b>	<b>5:04</b>	<b>5:10</b>	<b>5:19</b>	-	<b>5:25</b>	59
05	<b>5:30</b>	-	<b>5:35</b>	-	<b>5:45</b>	<b>5:55</b>	18
04	<b>6:00%</b>	<b>6:04</b>	<b>6:10</b>	<b>6:19</b>	-	<b>6:25</b>	59
05	<b>6:30</b>	-	<b>6:35</b>	-	<b>6:45</b>	<b>6:55</b>	18
04	<b>7:00%</b>	<b>7:04</b>	<b>7:10</b>	<b>7:19</b>	-	<b>7:25</b>	59
05	<b>7:30</b>	-	<b>7:35</b>	-	<b>7:45</b>	<b>7:55</b>	18
04	<b>8:00%</b>	<b>8:04</b>	<b>8:10</b>	<b>8:19</b>	-	<b>8:25</b>	59
05	<b>8:30</b>	-	<b>8:35</b>	-	<b>8:45</b>	<b>8:55</b>	18
04	<b>9:00%</b>	<b>9:04</b>	<b>9:10</b>	<b>9:19</b>	-	<b>9:25</b>	59
05	<b>9:30</b>	-	<b>9:35</b>	-	<b>9:45</b>	<b>9:55</b>	18
04	<b>10:00%</b>	<b>10:04</b>	<b>10:10</b>	<b>10:19</b>	-	<b>10:25</b>	02
16	<b>10:30</b>	-	<b>10:35</b>	-	<b>10:45</b>	<b>10:55</b>	50

Trip is NOT operated on holidays.

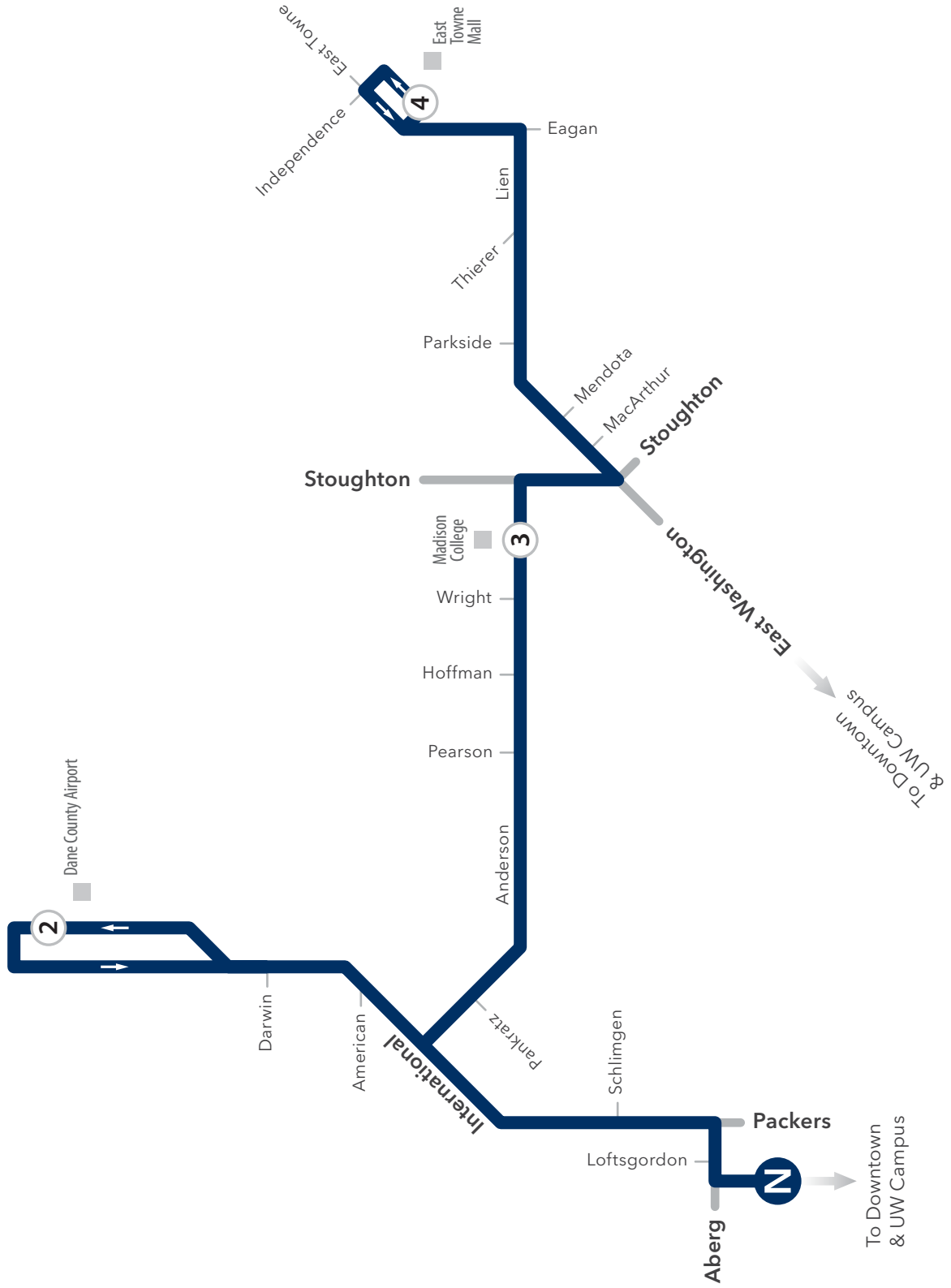
% Bus uses Beltline with no stops between the South Transfer Point and Fish Hatchery. Trip travels via Coho and Hammersley.

# Bus uses Beltline with no stops between the South Transfer Point and Todd. Trip travels via Hammersley.

All other trips use Beltline with no stops between the South Transfer Point and Seminole. Trips travel via Midvale.

ROUTE 18

# ROUTE 20 MAP





# ROUTE 20

Weekday

North Transfer Point // East Towne Mall

From Route	North Transfer Point	Dane County Airport	Anderson & Madison College	East Towne Mall	To Route
	<b>N</b>	<b>2</b>	<b>3</b>	<b>4</b>	
22	6:00	6:07	6:14	6:22	06
02	6:30	6:37	6:44	6:52	30
-	7:00	7:07	7:14	7:22	20
04	7:30	7:37	7:44	7:52	20
21	8:00	8:07	8:14	8:22	20
04	8:30	8:37	8:44	8:52	20
21	9:00	9:07	9:14	9:22	20
04	9:30	9:37	9:44	9:52	20
21	10:00	10:07	10:14	10:22	20
-	10:30	10:37	10:44	10:52	20
21	11:00	11:07	11:14	11:22	20
04	11:30	11:37	11:44	11:52	20
21	<b>12:00</b>	<b>12:07</b>	<b>12:14</b>	<b>12:22</b>	20
04	<b>12:30</b>	<b>12:37</b>	<b>12:44</b>	<b>12:52</b>	20
21	<b>1:00</b>	<b>1:07</b>	<b>1:14</b>	<b>1:22</b>	20
04	<b>1:30</b>	<b>1:37</b>	<b>1:44</b>	<b>1:52</b>	20
-	<b>2:00</b>	<b>2:07</b>	<b>2:14</b>	<b>2:22</b>	20
-	<b>2:30</b>	<b>2:37</b>	<b>2:44</b>	<b>2:52</b>	20
21	<b>3:00</b>	<b>3:07</b>	<b>3:14</b>	<b>3:22</b>	20
04	<b>3:30</b>	<b>3:37</b>	<b>3:44</b>	<b>3:52</b>	20
21	<b>4:00</b>	<b>4:07</b>	<b>4:14</b>	<b>4:22</b>	20
04	<b>4:30</b>	<b>4:37</b>	<b>4:44</b>	<b>4:52</b>	20
21	<b>5:00</b>	<b>5:07</b>	<b>5:14</b>	<b>5:22</b>	20
04	<b>5:30</b>	<b>5:37</b>	<b>5:44</b>	<b>5:52</b>	20
21	<b>6:00</b>	<b>6:07</b>	<b>6:14</b>	<b>6:22</b>	20
04	<b>6:30</b>	<b>6:37</b>	<b>6:44</b>	<b>6:52</b>	-
20	<b>7:00</b>	<b>7:07</b>	<b>7:14</b>	<b>7:22</b>	30
20	<b>7:30</b>	<b>7:37</b>	<b>7:44</b>	<b>7:52</b>	30
20	<b>8:00</b>	<b>8:07</b>	<b>8:14</b>	<b>8:22</b>	30
20	<b>8:30</b>	<b>8:37</b>	<b>8:44</b>	<b>8:52</b>	30
20	<b>9:00</b>	<b>9:07</b>	<b>9:14</b>	<b>9:22</b>	30
20	<b>9:30</b>	<b>9:37</b>	<b>9:44</b>	<b>9:52</b>	30
20	<b>10:00</b>	<b>10:07</b>	<b>10:14</b>	<b>10:22</b>	-

All trips use International to Airport. No trips travel via Shopko or Bartillon, see Routes 17 or 6.

ROUTE 20

# ROUTE 20

## ROUTE 20

Weekday

East Towne Mall // North Transfer Point

From Route	East Towne Mall	Anderson & Madison College	Dane County Airport	North Transfer Point	To Route
	4	3	2	N	
-	7:02	7:09	7:15	7:25	04
20	7:32	7:39	7:45	7:55	22
20	8:02	8:09	8:15	8:25	04
20	8:32	8:39	8:45	8:55	22
20	9:02	9:09	9:15	9:25	04
20	9:32	9:39	9:45	9:55	22
20	10:02	10:09	10:15	10:25	04
20	10:32	10:39	10:45	10:55	22
20	11:02	11:09	11:15	11:25	04
20	11:32	11:39	11:45	11:55	22
20	12:02	12:09	12:15	12:25	04
20	12:32	12:39	12:45	12:55	22
20	1:02	1:09	1:15	1:25	04
20	1:32	1:39	1:45	1:55	22
20	2:02	2:09	2:15	2:25	04
20	2:32	2:39	2:45	2:55	22
20	3:02	3:09	3:15	3:25	04
20	3:32	3:39	3:45	3:55	22
20	4:02	4:09	4:15	4:25	04
20	4:32	4:39	4:45	4:55	22
20	5:02	5:09	5:15	5:25	04
20	5:32	5:39	5:45	5:55	22
20	6:02	6:09	6:15	6:25	-
20	6:32	6:39	6:45	6:55	20
30	7:02	7:09	7:15	7:25	20
30	7:32	7:39	7:45	7:55	20
30	8:02	8:09	8:15	8:25	20
30	8:32	8:39	8:45	8:55	20
30	9:02	9:09	9:15	9:25	20
30	9:32	9:39	9:45	9:55	20
30	10:02	10:09	10:15	10:25	21

All trips use International to Airport. No trips travel via Bartillon or Shopko, see Routes 6 or 17.

# ROUTE 20

Weekend / Holiday

North Transfer Point // East Towne Mall

From Route	North Transfer Point	Dane County Airport	Anderson at Madison College	East Towne Mall	To Route
	<b>N</b>	<b>2</b>	<b>3</b>	<b>4</b>	
-	6:30	6:37	6:44	6:52	30
-	7:00	7:07	7:14	7:22	26
20	7:30	7:37	7:44	7:52	30
20	8:00	8:07	8:14	8:22	30
20	8:30	8:37	8:44	8:52	30
20	9:00	9:07	9:14	9:22	30
20	9:30	9:37	9:44	9:52	30
20	10:00	10:07	10:14	10:22	30
20	10:30	10:37	10:44	10:52	30
20	11:00	11:07	11:14	11:22	30
20	11:30	11:37	11:44	11:52	30
20	<b>12:00</b>	<b>12:07</b>	<b>12:14</b>	<b>12:22</b>	30
20	<b>12:30</b>	<b>12:37</b>	<b>12:44</b>	<b>12:52</b>	30
20	<b>1:00</b>	<b>1:07</b>	<b>1:14</b>	<b>1:22</b>	30
20	<b>1:30</b>	<b>1:37</b>	<b>1:44</b>	<b>1:52</b>	30
20	<b>2:00</b>	<b>2:07</b>	<b>2:14</b>	<b>2:22</b>	30
20	<b>2:30</b>	<b>2:37</b>	<b>2:44</b>	<b>2:52</b>	30
20	<b>3:00</b>	<b>3:07</b>	<b>3:14</b>	<b>3:22</b>	30
-	<b>3:30</b>	<b>3:37</b>	<b>3:44</b>	<b>3:52</b>	30
20	<b>4:00</b>	<b>4:07</b>	<b>4:14</b>	<b>4:22</b>	30
20	<b>4:30</b>	<b>4:37</b>	<b>4:44</b>	<b>4:52</b>	30
20	<b>5:00</b>	<b>5:07</b>	<b>5:14</b>	<b>5:22</b>	30
20	<b>5:30</b>	<b>5:37</b>	<b>5:44</b>	<b>5:52</b>	30
20	<b>6:00</b>	<b>6:07</b>	<b>6:14</b>	<b>6:22</b>	30
20	<b>6:30</b>	<b>6:37</b>	<b>6:44</b>	<b>6:52</b>	30
20	<b>7:00</b>	<b>7:07</b>	<b>7:14</b>	<b>7:22</b>	30
20	<b>7:30</b>	<b>7:37</b>	<b>7:44</b>	<b>7:52</b>	30
20	<b>8:00</b>	<b>8:07</b>	<b>8:14</b>	<b>8:22</b>	30
20	<b>8:30</b>	<b>8:37</b>	<b>8:44</b>	<b>8:52</b>	30
20	<b>9:00</b>	<b>9:07</b>	<b>9:14</b>	<b>9:22</b>	30
20	<b>9:30</b>	<b>9:37</b>	<b>9:44</b>	<b>9:52</b>	30
04	<b>10:00</b>	<b>10:07</b>	<b>10:14</b>	<b>10:22</b>	-

Trip is NOT operated on holidays.

All trips use International to Airport. No trips travel via Shopko or Bartillon, see Routes 17 or 6.

ROUTE 20

# ROUTE 20

## ROUTE 20

Weekend / Holiday

East Towne Mall // North Transfer Point

From Route	East Towne Mall	Anderson at Madison College	Dane County Airport	North Transfer Point	To Route
		3	4	2	N
06	7:02	7:09	7:15	7:25	20
30	7:32	7:39	7:45	7:55	20
30	8:02	8:09	8:15	8:25	20
30	8:32	8:39	8:45	8:55	20
30	9:02	9:09	9:15	9:25	20
30	9:32	9:39	9:45	9:55	20
30	10:02	10:09	10:15	10:25	20
30	10:32	10:39	10:45	10:55	20
30	11:02	11:09	11:15	11:25	20
30	11:32	11:39	11:45	11:55	20
30	12:02	12:09	12:15	12:25	20
30	12:32	12:39	12:45	12:55	20
30	1:02	1:09	1:15	1:25	20
-	1:32	1:39	1:45	1:55	20
30	2:02	2:09	2:15	2:25	20
30	2:32	2:39	2:45	2:55	20
30	3:02	3:09	3:15	3:25	-
-	3:32	3:39	3:45	3:55	20
30	4:02	4:09	4:15	4:25	20
30	4:32	4:39	4:45	4:55	20
30	5:02	5:09	5:15	5:25	20
30	5:32	5:39	5:45	5:55	20
30	6:02	6:09	6:15	6:25	20
30	6:32	6:39	6:45	6:55	20
30	7:02	7:09	7:15	7:25	20
30	7:32	7:39	7:45	7:55	20
30	8:02	8:09	8:15	8:25	20
30	8:32	8:39	8:45	8:55	20
30	9:02	9:09	9:15	9:25	20
30	9:32	9:39	9:45	9:55	04
30	10:02	10:09	10:15	10:25	21

Trip is NOT operated on holidays.

All trips use International to Airport. No trips travel via Bartillon or Shopko, see Routes 6 or 17.

# ROUTE 21

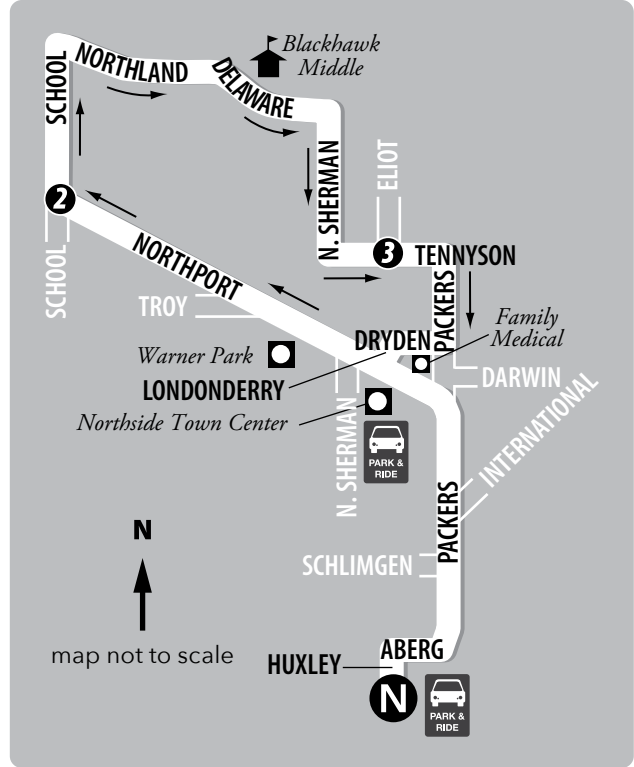
Weekday

Lakeview Loop

From Route	North Transfer Point	School & Northport	Tennyson & Eliot	North Transfer Point	To Route
-	-	5:41	5:47	5:56	02
-	6:00	6:09	6:16	6:25	02
-	6:30	6:39	6:46	6:55	22
02	7:00	7:09	7:16	7:25	02
22	7:30	7:39	7:46	7:55	20
02	8:00	8:09	8:16	8:25	02
22	8:30	8:39	8:46	8:55	20
02	9:00	9:09	9:16	9:25	02
22	9:30	9:39	9:46	9:55	20
02	10:00	10:09	10:16	10:25	02
-	10:30	10:39	10:46	10:55	20
02	11:00	11:09	11:16	11:25	02
22	11:30	11:39	11:46	11:55	20
02	12:00	12:09	12:16	12:25	02
22	12:30	12:39	12:46	12:55	20
02	1:00	1:09	1:16	1:25	02
22	1:30	1:39	1:46	1:55	-
02	2:00	2:09	2:16	2:25	02
22	2:30	2:39	2:46	2:55	20
02	3:00	3:09	3:16	3:25	-
22	3:30	3:39	3:46	3:55	20
02	4:00	4:09	4:16	4:25	02
22	4:30	4:39	4:46	4:55	20
02	5:00	5:09	5:16	5:25	02
22	5:30	5:39	5:46	5:55	20
02	6:00	6:09	6:16	6:25	02
02	7:00	7:09	7:16	7:25	02
02	8:00	8:09	8:16	8:25	02
02	9:00	9:09	9:16	9:25	02
02	10:00	10:09	10:16	10:25	02
20	10:30	10:39	10:46	10:55	-

# ROUTE 21 MAP

# ROUTE 21



# ROUTE 21

Weekend / Holiday

Lakeview Loop

From Route	North Transfer Point	School & Northport	Tennyson & Eliot	North Transfer Point	To Route
-	-	5:55	6:01	6:10	04
-	-	6:11	6:17	6:26	02
-	-	6:41	6:47	6:56	21
21	7:00	7:09	7:16	7:25	02
02	8:00	8:09	8:16	8:25	02
02	9:00	9:09	9:16	9:25	02
02	10:00	10:09	10:16	10:25	02
02	11:00	11:09	11:16	11:25	02
02	12:00	12:09	12:16	12:25	02
02	1:00	1:09	1:16	1:25	02
02	2:00	2:09	2:16	2:25	02
02	3:00	3:09	3:16	3:25	-
-	4:00	4:09	4:16	4:25	02
02	5:00	5:09	5:16	5:25	02
02	6:00	6:09	6:16	6:25	02
02	7:00	7:09	7:16	7:25	02
02	8:00	8:09	8:16	8:25	02
02	9:00	9:09	9:16	9:25	02
02	10:00	10:09	10:16	10:25	02
20	10:30	10:39	10:46	10:55	-

Trip is NOT operated on holidays.

# ROUTE 22

## ROUTE 22

Weekday

Mendota Loop

From Route	North Transfer Point	Troy & Forster	Murphy & West	North Transfer Point	To Route
-	-	4:55	4:59	5:10	02
-	-	5:39	5:44	5:56	20
-	6:00	6:07	6:13	6:25	22
22	6:30	6:37	6:43	6:55	02
21	7:00	7:07	7:13	7:25	21
02	7:30	7:37	7:43	7:55	02
20	8:00	8:07	8:13	8:25	21
02	8:30	8:37	8:43	8:55	02
20	9:00	9:07	9:13	9:25	21
02	9:30	9:37	9:43	9:55	02
20	10:00	10:07	10:13	10:25	-
02	10:30	10:37	10:43	10:55	02
20	11:00	11:07	11:13	11:25	21
02	11:30	11:37	11:43	11:55	02
20	12:00	12:07	12:13	12:25	21
02	12:30	12:37	12:43	12:55	02
20	1:00	1:07	1:13	1:25	21
02	1:30	1:37	1:43	1:55	-
20	2:00	2:07	2:13	2:25	21
02	2:30	2:37	2:43	2:55	-
20	3:00	3:07	3:13	3:25	21
-	3:30	3:37	3:43	3:55	02
20	4:00	4:07	4:13	4:25	21
02	4:30	4:37	4:43	4:55	02
20	5:00	5:07	5:13	5:25	21
02	5:30	5:37	5:43	5:55	02
20	6:00	6:07	6:13	6:25	-
02	6:30	6:37	6:43	6:55	02
02	7:30	7:37	7:43	7:55	02
02	8:30	8:37	8:43	8:55	02
02	9:30	9:37	9:43	9:55	02
17	10:30	10:37	10:43	10:55	-

## ROUTE 22 MAP



## ROUTE 22

Weekend / Holiday

Mendota Loop

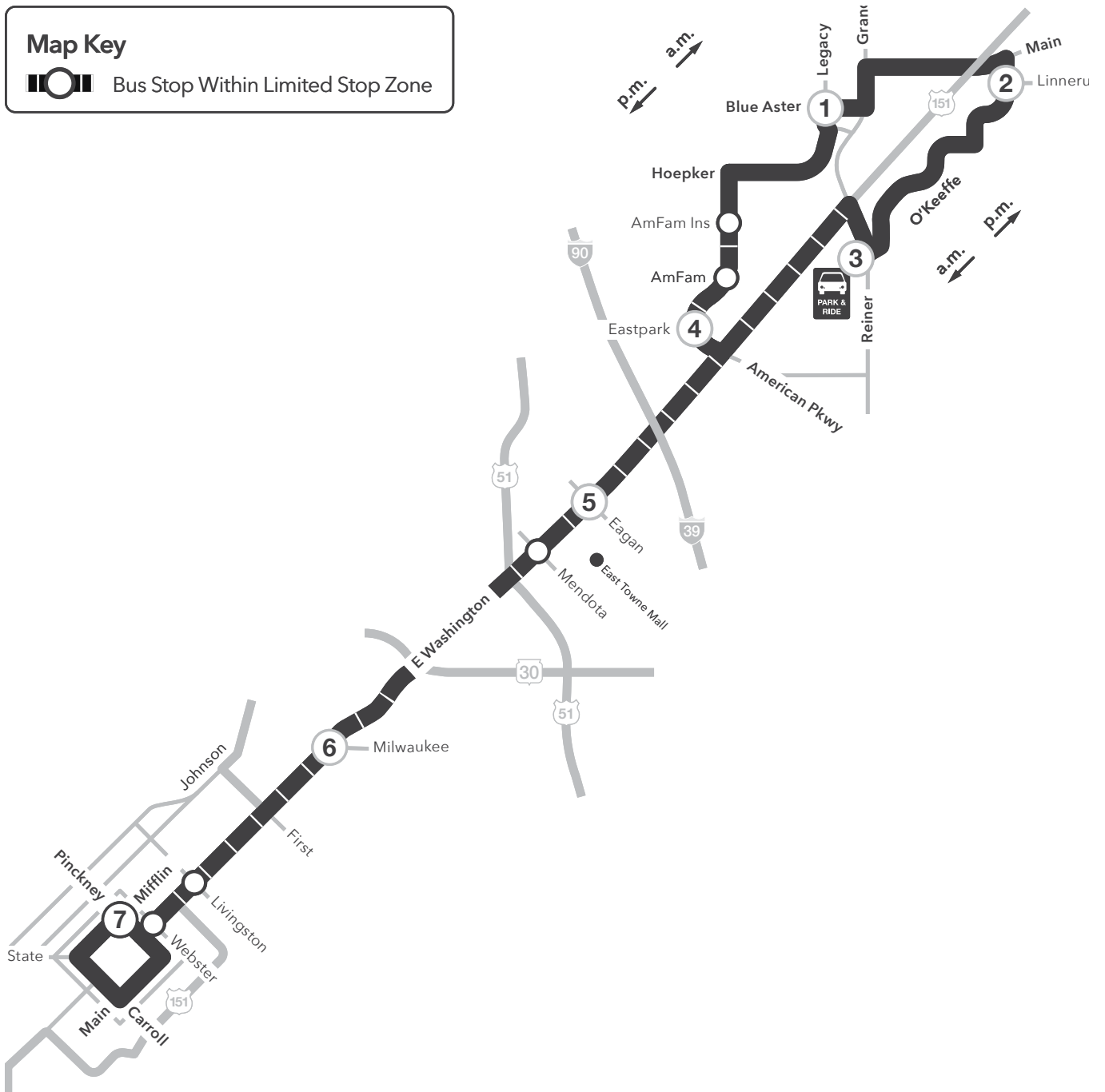
From Route	North Transfer Point	Troy & Forster	Murphy & West	North Transfer Point	To Route
-	-	5:53	5:58	6:10	02
-	-	6:09	6:14	6:26	22
22	6:30	6:37	6:43	6:55	02
02	7:30	7:37	7:43	7:55	02
02	8:30	8:37	8:43	8:55	02
02	9:30	9:37	9:43	9:55	02
02	10:30	10:37	10:43	10:55	02
02	11:30	11:37	11:43	11:55	02
02	12:30	12:37	12:43	12:55	02
-	1:30	1:37	1:43	1:55	02
02	2:30	2:37	2:43	2:55	02
-	3:30	3:37	3:43	3:55	02
02	4:30	4:37	4:43	4:55	02
02	5:30	5:37	5:43	5:55	02
02	6:30	6:37	6:43	6:55	02
02	7:30	7:37	7:43	7:55	02
02	8:30	8:37	8:43	8:55	02
02	9:30	9:37	9:43	9:55	02
02	10:30	10:37	10:43	10:55	-

Trip is NOT operated on holidays.

# ROUTE 23 MAP

**Map Key**

 Bus Stop Within Limited Stop Zone



# ROUTE 23

## ROUTE 23

Weekday a.m.

Sun Prairie // Capitol Square

From Route	Blue Aster & Legacy	O'Keefe & Linnerud	Sun Prairie Park & Ride	American Parkway & Eastpark	East Wash & Eagan	East Wash & Milwaukee	Mifflin & Pinckney	To Route
	1	2	3	4	5	6	7	
-	6:26	6:33	6:40	-	6:47	6:54	7:04	19
23	6:54	7:01	7:08	-	7:15	7:23	7:35	-
23	7:24	7:31	7:38	-	7:46	7:55	8:07	-
23	7:54	8:01	8:08	-	8:15	8:24	8:35	-

Weekday a.m.

Capitol Square // Sun Prairie

From Route	Mifflin & Pinckney	East Wash & Milwaukee	East Wash & Eagan	American Parkway & Eastpark	Sun Prairie Park & Ride	O'Keefe & Linnerud	Blue Aster & Legacy	To Route
	7	6	5	4	3	2	1	
19	6:16	6:27	6:34	6:39	-	-	6:45	23
19	6:46	6:58	7:05	7:10	-	-	7:16	23
19	7:16	7:28	7:36	7:42	-	-	7:48	23

## ROUTE 23

Weekday p.m.

Sun Prairie // Capitol Square

From Route	Blue Aster & Legacy	O'Keefe & Linnerud	Sun Prairie Park & Ride	American Parkway & Eastpark	East Wash & Eagan	East Wash & Milwaukee	Mifflin & Pinckney	To Route
	1	2	3	4	5	6	7	
23	4:40	-	-	4:47	4:51	4:59	5:10	23
23	5:10	-	-	5:17	5:21	5:30	5:42	72
23	5:51	-	-	5:58	6:02	6:11	6:22	-

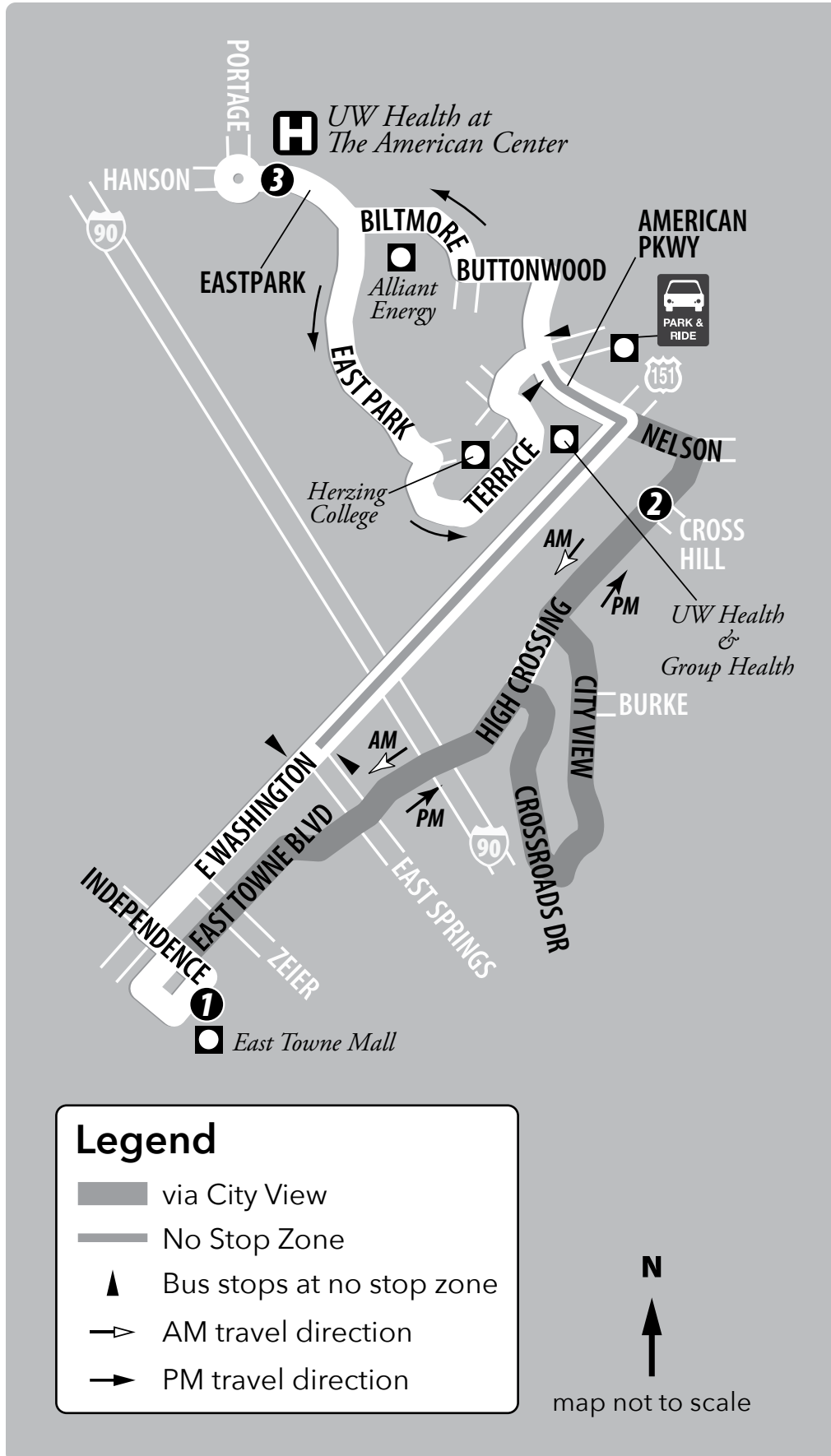
Weekday p.m.

Capitol Square // Sun Prairie

From Route	Mifflin & Pinckney	East Wash & Milwaukee	East Wash & Eagan	American Parkway & Eastpark	Sun Prairie Park & Ride	O'Keefe & Linnerud	Blue Aster & Legacy	To Route
	7	6	5	4	3	2	1	
19	3:50	4:03	4:11	-	4:17	4:24	4:31	23
-	4:20	4:35	4:43	-	4:49	4:56	5:03	23
72	4:55	5:12	5:21	-	5:27	5:34	5:41	23
23	5:25	5:40	5:48	-	5:54	6:01	6:08	-



# ROUTE 26 MAP



# ROUTE 26

## ROUTE 26

Weekday

American Center Loop

From Route	East Towne Mall	High Crossing & Cross Hill	Eastpark at UW Health	High Crossing & Cross Hill	East Towne Mall	To Route
	1	2	3	2	1	
30	6:30	-	6:38	6:43	6:52	26
26	6:55	-	7:03	7:08	7:17	06
36	7:20	-	7:28	7:33	7:42	06
06	7:50	-	7:58	8:03	8:12	06
36	8:20	-	8:28	8:33	8:42	06
06	8:50	-	8:58	9:03	9:12	06
36	9:20	-	9:28	9:33	9:42	06
06	9:50	-	9:58	10:03	10:12	06
36	10:20	-	10:28	10:33	10:42	06
06	10:50	-	10:58	11:03	11:12	06
36	11:20	-	11:28	11:33	11:42	06
06	11:50	11:59	12:04	-	12:13	06
36	12:20	12:29	12:34	-	12:43	06
06	12:50	12:59	1:04	-	1:13	-
36	1:20	1:29	1:34	-	1:43	06
06	1:50	1:59	2:04	-	2:13	-
36	2:20	2:29	2:34	-	2:43	06
06	2:50	2:59	3:04	-	3:13	06
36	3:20	3:29	3:34	-	3:43	06
-	3:50	3:59	4:04	-	4:13	06
36	4:20	4:29	4:34	-	4:43	06
06	4:50	4:59	5:04	-	5:13	06
36	5:20	5:29	5:34	-	5:43	06
06	5:50	5:59	6:04	-	6:13	06
36	6:20	6:29	6:34	-	6:43	06
06	6:50	6:59	7:04	-	7:13	06
36	7:20	7:29	7:34	-	7:43	06
06	7:50	7:59	8:04	-	8:13	06
36	8:20	8:29	8:34	-	8:43	06
06	8:50	8:59	9:04	-	9:13	06
36	9:20	9:29	9:34	-	9:43	06
06	9:50	9:59	10:04	-	10:13	30
36	10:20	10:29	10:34	-	10:43	-

# ROUTE 26

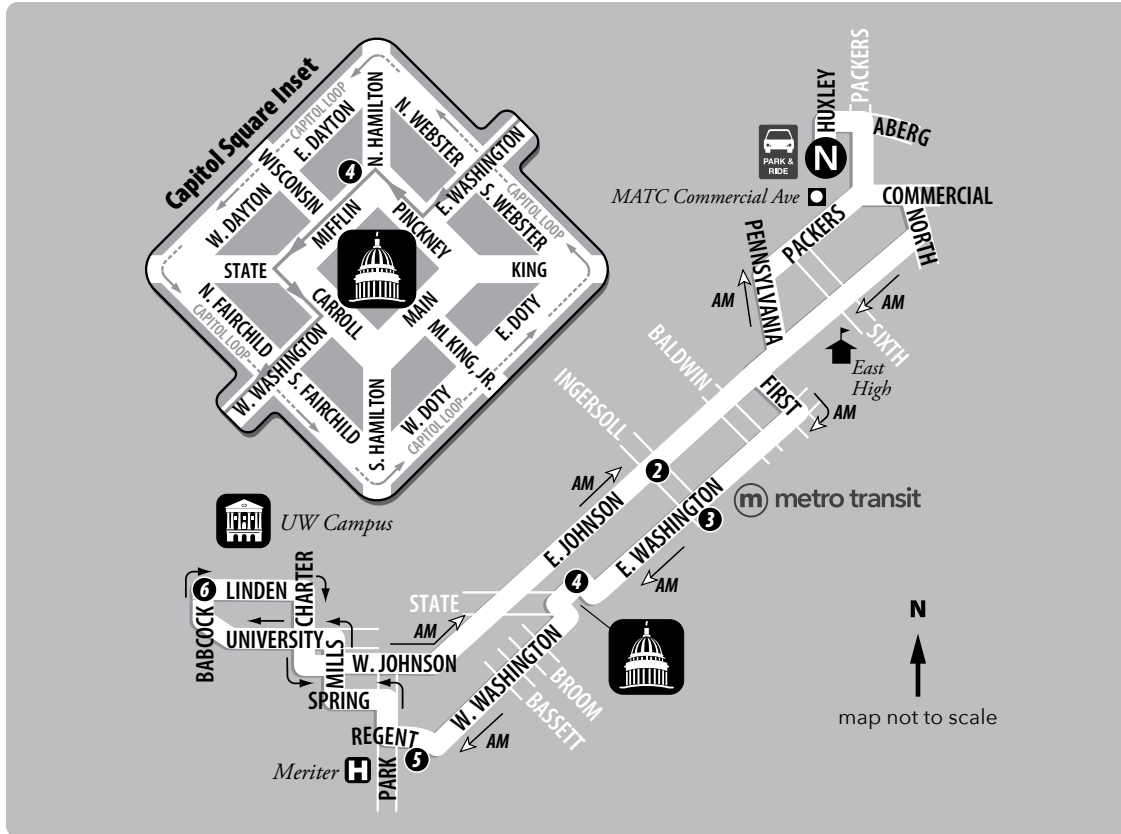
Weekend / Holiday

American Center Loop

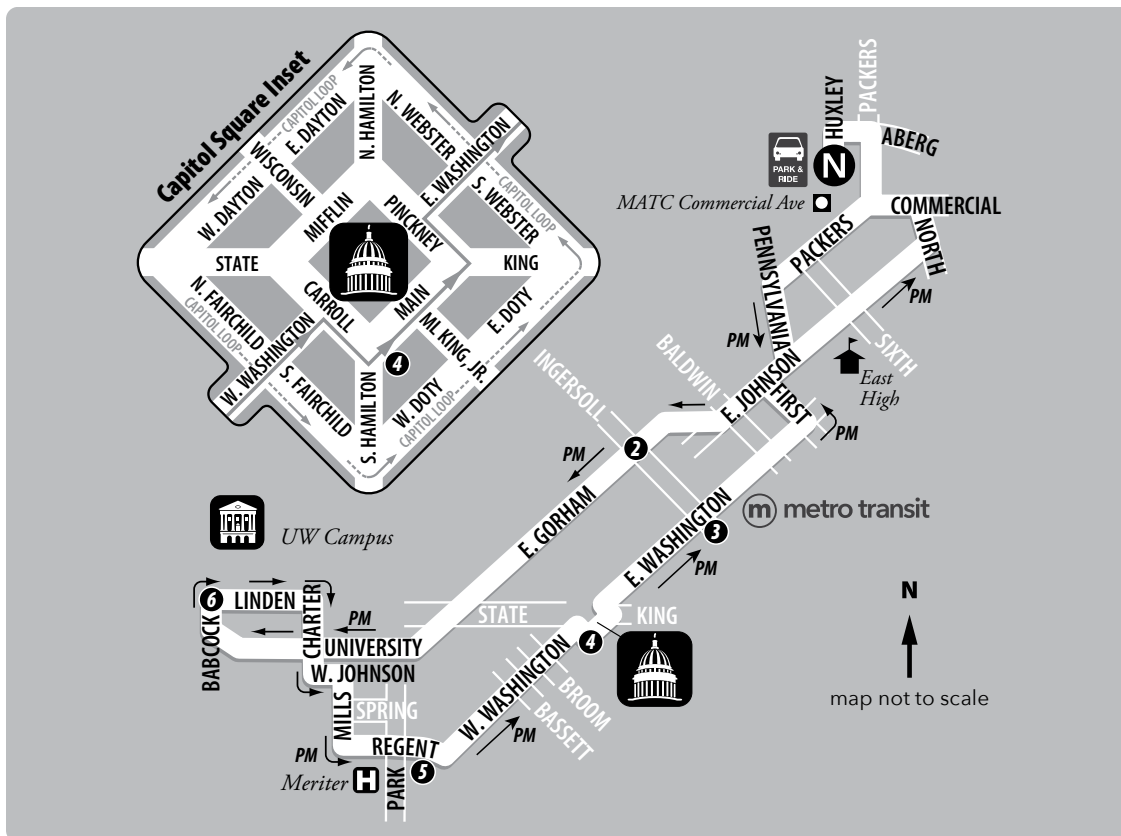
From Route	East Towne Mall	High Crossing & Cross Hill	Eastpark at UW Health	High Crossing & Cross Hill	East Towne Mall	To Route
	1	2	3	2	1	
30	7:00	-	7:08	7:13	7:22	30
20	7:25	-	7:33	7:38	7:47	06
06	7:50	-	7:58	8:03	8:12	06
36	8:20	-	8:28	8:33	8:42	06
06	8:50	-	8:58	9:03	9:12	06
36	9:20	-	9:28	9:33	9:42	06
06	9:50	-	9:58	10:03	10:12	06
36	10:20	-	10:28	10:33	10:42	06
06	10:50	-	10:58	11:03	11:12	06
36	11:20	-	11:28	11:33	11:42	06
06	11:50	11:59	12:04	-	12:13	06
36	12:20	12:29	12:34	-	12:43	06
06	12:50	12:59	1:04	-	1:13	-
36	1:20	1:29	1:34	-	1:43	-
06	1:50	1:59	2:04	-	2:13	-
36	2:20	2:29	2:34	-	2:43	06
06	2:50	2:59	3:04	-	3:13	06
36	3:20	3:29	3:34	-	3:43	06
-	3:50	3:59	4:04	-	4:13	06
36	4:20	4:29	4:34	-	4:43	06
06	4:50	4:59	5:04	-	5:13	06
36	5:20	5:29	5:34	-	5:43	06
06	5:50	5:59	6:04	-	6:13	06
36	6:20	6:29	6:34	-	6:43	06
06	6:50	6:59	7:04	-	7:13	06
36	7:20	7:29	7:34	-	7:43	06
06	7:50	7:59	8:04	-	8:13	06
36	8:20	8:29	8:34	-	8:43	06
06	8:50	8:59	9:04	-	9:13	06
36	9:20	9:29	9:34	-	9:43	06
06	9:50	9:59	10:04	-	10:13	30

Trip is NOT operated on holidays.

# ROUTE 27 A.M. MAP



# ROUTE 27 P.M. MAP



**ROUTE 27**

Weekday a.m.

North Transfer Point // UW Campus

From Route	North Transfer Point	Gorham & Ingersoll	East Wash & Ingersoll	Mifflin & Pinckney	Regent & East Campus Mall	Babcock & Linden	To Route
→	<b>N</b>	②	③	④	⑤	⑥	→
-	6:00	-	6:12	6:17	6:24	6:34	27
-	6:30	-	6:42	6:47	6:54	7:04	27
27	7:00	-	7:12	7:17	7:24	7:34	27
27	7:30	-	7:42	7:47	7:54	8:04	27
27	8:00	-	8:12	8:17	8:24	8:34	-
27	8:30	-	8:42	8:47	8:54	9:04	-

**ROUTE 27**

Weekday a.m.

UW Campus // North Transfer Point

From Route	Babcock & Linden	Regent & East Campus Mall	Main & Carroll	East Wash & Ingersoll	Johnson & Ingersoll	North Transfer Point	To Route
→	⑥	⑤	④	③	②	<b>N</b>	→
27	6:34	-	-	-	6:44	6:54	27
27	7:04	-	-	-	7:14	7:24	27
27	7:34	-	-	-	7:44	7:54	27
27	8:04	-	-	-	8:14	8:24	27

# ROUTE 27

## ROUTE 27

Weekday p.m.

North Transfer Point // UW Campus

From Route	North Transfer Point	Gorham & Ingersoll	East Wash & Ingersoll	Mifflin & Pinckney	Regent & East Campus Mall	Babcock & Linden	To Route
	<b>N</b>	2	3	4	5	6	
27	4:02	4:12	-	-	-	4:22	27
27	4:32	4:42	-	-	-	4:52	27
27	5:02	5:12	-	-	-	5:22	27
27	5:32	5:42	-	-	-	5:52	27

## ROUTE 27

Weekday p.m.

UW Campus // North Transfer Point

From Route	Babcock & Linden	Regent & East Campus Mall	Main & Carroll	East Wash & Ingersoll	Johnson & Ingersoll	North Transfer Point	To Route
	6	5	4	3	2	<b>N</b>	
-	3:22	3:32	3:38	3:43	-	3:55	27
-	3:52	4:02	4:08	4:13	-	4:25	27
27	4:22	4:32	4:38	4:43	-	4:55	27
27	4:52	5:02	5:08	5:13	-	5:25	27
27	5:22	5:32	5:38	5:43	-	5:53	-
27	5:52	6:02	6:08	6:13	-	6:23	-

# ROUTE 30 MAP

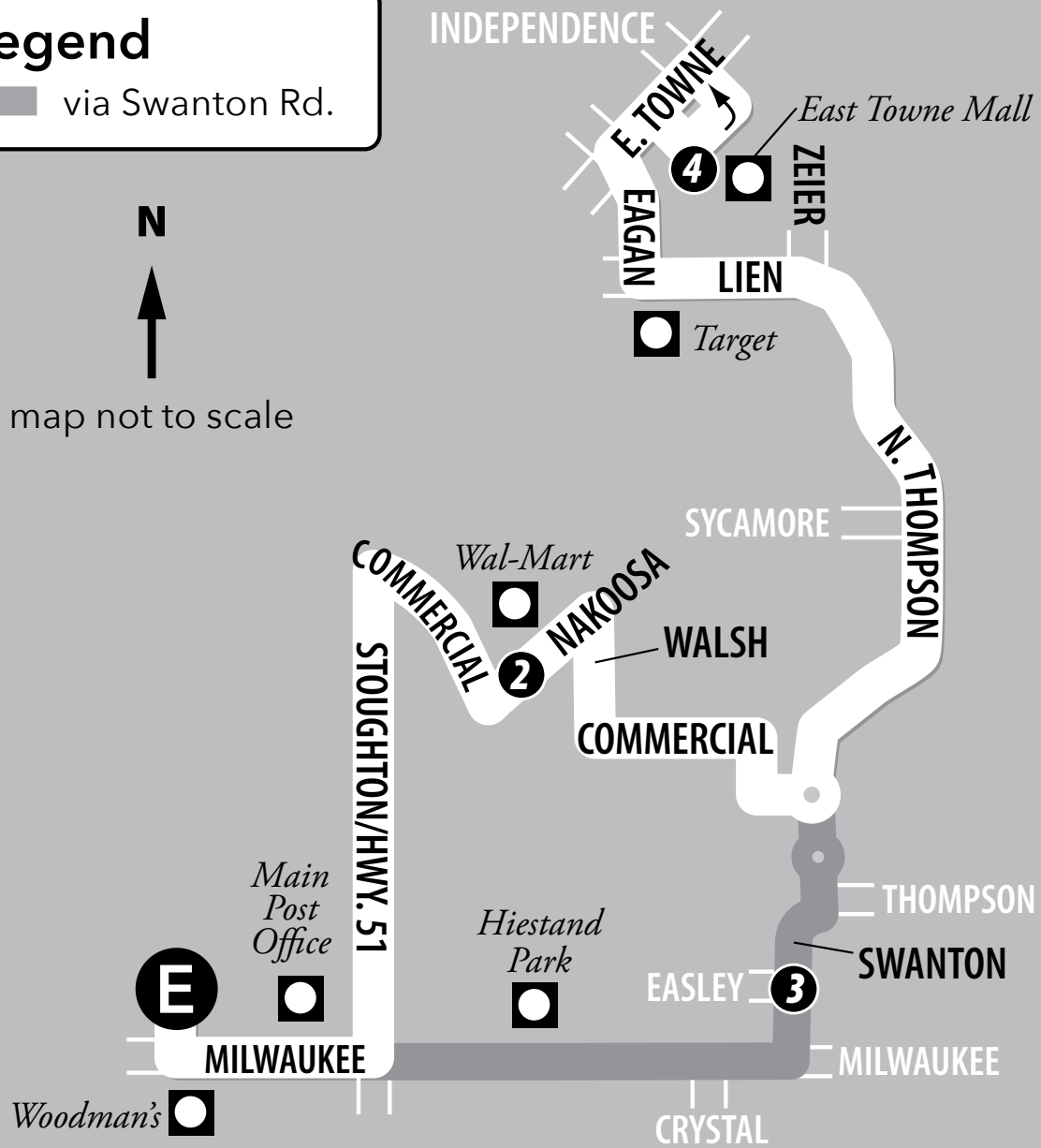
## Legend

via Swanton Rd.

N



map not to scale



# ROUTE 30

## ROUTE 30

Weekday – East Transfer Point // East Towne Mall

From Route	East Transfer Point	Nakoosa Trail at Walmart	Swanton & Easley	East Towne Mall	To Route
	<b>F</b>	2	3	4	
07	6:15	6:20	-	6:28	26
16	6:45	-	6:49	6:58	30
07	7:15	7:20	-	7:29	30
07	7:45	-	7:49	7:58	30
07	8:15	8:20	-	8:29	30
07	8:45	-	8:49	8:58	30
07	9:15	9:20	-	9:29	30
07	9:45	-	9:49	9:58	30
07	10:15	10:20	-	10:29	30
07	10:45	-	10:49	10:58	30
07	11:15	11:20	-	11:29	30
07	11:45	-	11:49	11:58	30
07	<b>12:15</b>	<b>12:20</b>	-	<b>12:29</b>	30
07	<b>12:45</b>	-	<b>12:49</b>	<b>12:58</b>	30
-	<b>1:15</b>	<b>1:20</b>	-	<b>1:29</b>	30
07	<b>1:45</b>	-	<b>1:49</b>	<b>1:58</b>	30
07	<b>2:15</b>	<b>2:20</b>	-	<b>2:29</b>	-
07	<b>2:45</b>	-	<b>2:49</b>	<b>2:58</b>	-
-	<b>3:15</b>	<b>3:20</b>	-	<b>3:29</b>	30
-	<b>3:45</b>	-	<b>3:49</b>	<b>3:58</b>	30
07	<b>4:15</b>	<b>4:20</b>	-	<b>4:29</b>	30
07	<b>4:45</b>	-	<b>4:49</b>	<b>4:58</b>	30
07	<b>5:15</b>	<b>5:20</b>	-	<b>5:29</b>	30
07	<b>5:45</b>	-	<b>5:49</b>	<b>5:58</b>	30
07	<b>6:15</b>	<b>6:20</b>	-	<b>6:29</b>	30
07	<b>6:45</b>	-	<b>6:49</b>	<b>6:58</b>	20
07	<b>7:15</b>	<b>7:20</b>	-	<b>7:29</b>	20
07	<b>7:45</b>	-	<b>7:49</b>	<b>7:58</b>	20
07	<b>8:15</b>	<b>8:20</b>	-	<b>8:29</b>	20
07	<b>8:45</b>	-	<b>8:49</b>	<b>8:58</b>	20
07	<b>9:15</b>	<b>9:20</b>	-	<b>9:29</b>	20
07	<b>9:45</b>	-	<b>9:49</b>	<b>9:58</b>	20

## ROUTE 30

Weekday – East Towne Mall // East Transfer Point

From Route	East Towne Mall	Swanton & Easley	Nakoosa Trail at Walmart	East Transfer Point	To Route
	4	3	2	<b>F</b>	
-	5:25	-	5:34	5:40	07
-	5:56	6:05	-	6:10	07
-	6:25	-	6:34	6:40	07
20	6:56	7:05	-	7:10	07
30	7:23	-	7:32	7:38	07
30	7:53	8:02	-	8:07	07
30	8:23	-	8:32	8:38	07
30	8:53	9:02	-	9:07	07
30	9:23	-	9:32	9:38	07
30	9:53	10:02	-	10:07	07
30	10:23	-	10:32	10:38	07
30	10:53	11:02	-	11:07	07
30	11:23	-	11:32	11:38	07
30	11:53	<b>12:02</b>	-	<b>12:07</b>	07
30	<b>12:23</b>	-	<b>12:32</b>	<b>12:38</b>	07
30	<b>12:53</b>	<b>1:02</b>	-	<b>1:07</b>	07
30	<b>1:23</b>	-	<b>1:32</b>	<b>1:38</b>	-
30	<b>1:53</b>	<b>2:02</b>	-	<b>2:07</b>	07
30	<b>2:23</b>	-	<b>2:32</b>	<b>2:38</b>	07
-	<b>2:53</b>	<b>3:02</b>	-	<b>3:07</b>	07
-	<b>3:23</b>	-	<b>3:32</b>	<b>3:38</b>	07
30	<b>3:53</b>	<b>4:02</b>	-	<b>4:07</b>	07
30	<b>4:23</b>	-	<b>4:32</b>	<b>4:38</b>	07
30	<b>4:53</b>	<b>5:02</b>	-	<b>5:07</b>	07
30	<b>5:23</b>	-	<b>5:32</b>	<b>5:38</b>	07
30	<b>5:53</b>	<b>6:02</b>	-	<b>6:07</b>	07
30	<b>6:23</b>	-	<b>6:32</b>	<b>6:38</b>	07
30	<b>6:53</b>	<b>7:02</b>	-	<b>7:07</b>	07
20	<b>7:23</b>	-	<b>7:32</b>	<b>7:38</b>	07
20	<b>7:53</b>	<b>8:02</b>	-	<b>8:07</b>	07
20	<b>8:23</b>	-	<b>8:32</b>	<b>8:38</b>	07
20	<b>8:53</b>	<b>9:02</b>	-	<b>9:07</b>	07
20	<b>9:23</b>	-	<b>9:32</b>	<b>9:38</b>	07
20	<b>9:53</b>	<b>10:02</b>	-	<b>10:07</b>	05
26	<b>10:23</b>	-	<b>10:32</b>	<b>10:38</b>	-



# ROUTE 30

Weekend / Holiday ETP // East Towne Mall

From Route	East Transfer Point	Nakoosa Trail at Walmart	Swanton & Easley	East Towne Mall	To Route
	<b>F</b>	2	3	4	
-	6:45	-	6:49	6:58	26
07	7:15	7:20	-	7:29	20
07	7:45	-	7:49	7:58	20
07	8:15	8:20	-	8:29	20
07	8:45	-	8:49	8:58	20
07	9:15	9:20	-	9:29	20
07	9:45	-	9:49	9:58	20
07	10:15	10:20	-	10:29	20
07	10:45	-	10:49	10:58	20
07	11:15	11:20	-	11:29	20
07	11:45	-	11:49	11:58	20
07	<b>12:15</b>	<b>12:20</b>	-	<b>12:29</b>	20
07	<b>12:45</b>	-	<b>12:49</b>	<b>12:58</b>	20
07	<b>1:15</b>	<b>1:20</b>	-	<b>1:29</b>	-
-	<b>1:45</b>	-	<b>1:49</b>	<b>1:58</b>	20
-	<b>2:15</b>	<b>2:20</b>	-	<b>2:29</b>	20
07	<b>2:45</b>	-	<b>2:49</b>	<b>2:58</b>	20
07	<b>3:15</b>	<b>3:20</b>	-	<b>3:29</b>	-
-	<b>3:45</b>	-	<b>3:49</b>	<b>3:58</b>	20
-	<b>4:15</b>	<b>4:20</b>	-	<b>4:29</b>	20
07	<b>4:45</b>	-	<b>4:49</b>	<b>4:58</b>	20
07	<b>5:15</b>	<b>5:20</b>	-	<b>5:29</b>	20
07	<b>5:45</b>	-	<b>5:49</b>	<b>5:58</b>	20
07	<b>6:15</b>	<b>6:20</b>	-	<b>6:29</b>	20
07	<b>6:45</b>	-	<b>6:49</b>	<b>6:58</b>	20
07	<b>7:15</b>	<b>7:20</b>	-	<b>7:29</b>	20
07	<b>7:45</b>	-	<b>7:49</b>	<b>7:58</b>	20
07	<b>8:15</b>	<b>8:20</b>	-	<b>8:29</b>	20
07	<b>8:45</b>	-	<b>8:49</b>	<b>8:58</b>	20
07	<b>9:15</b>	<b>9:20</b>	-	<b>9:29</b>	20
07	<b>9:45</b>	-	<b>9:49</b>	<b>9:58</b>	20

# ROUTE 30

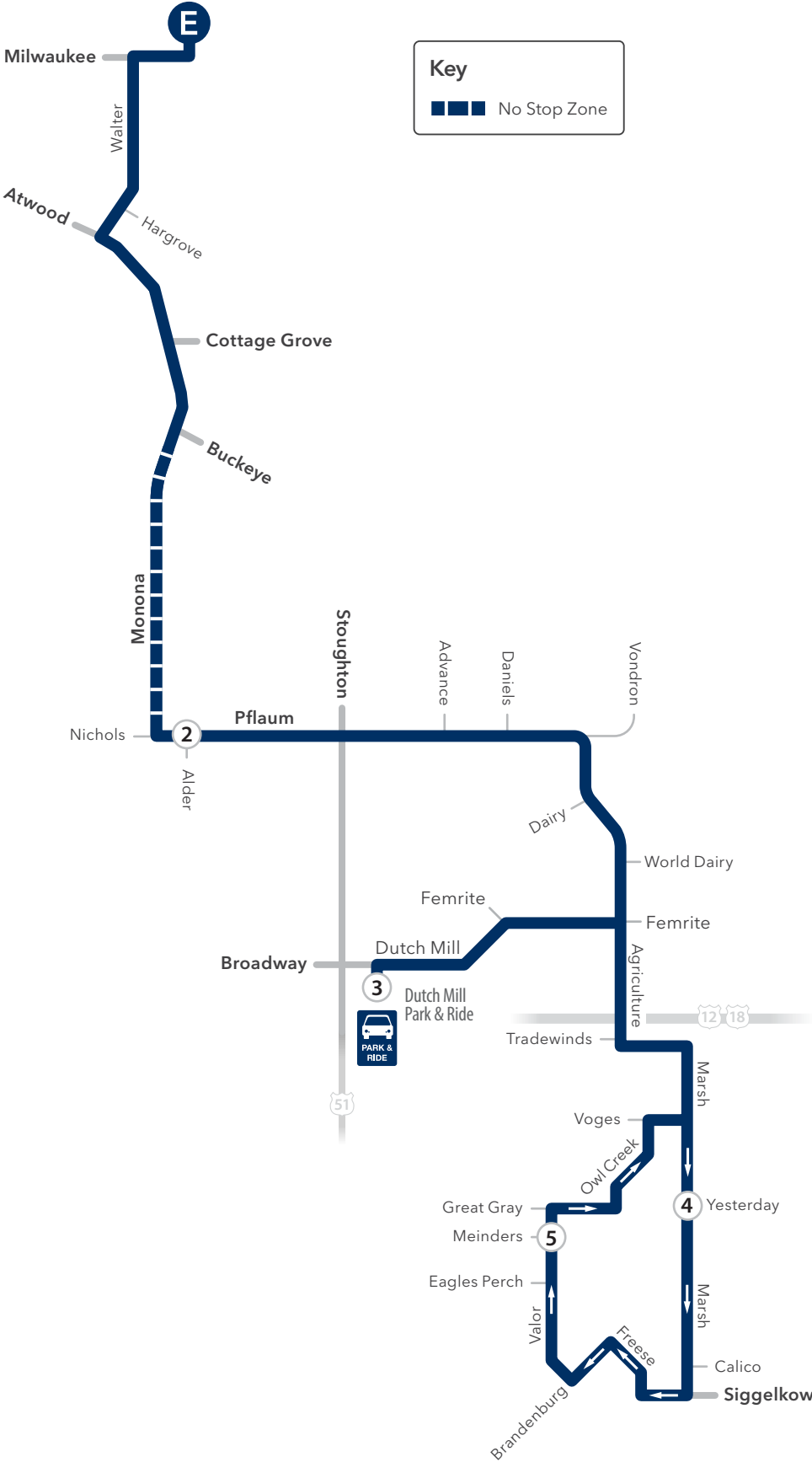
Weekend / Holiday East Towne Mall // ETP

From Route	East Towne Mall	Swanton & Easley	Nakoosa Trail at Walmart	East Transfer Point	To Route
	4	3	2	<b>F</b>	
-	5:56	6:05	-	6:10	07
-	6:25	-	6:34	6:40	07
20	6:56	7:05	-	7:10	07
26	7:23	-	7:32	7:38	07
20	7:53	8:02	-	8:07	07
20	8:23	-	8:32	8:38	07
20	8:53	9:02	-	9:07	07
20	9:23	-	9:32	9:38	07
20	9:53	10:02	-	10:07	07
20	10:23	-	10:32	10:38	07
20	10:53	11:02	-	11:07	07
20	11:23	-	11:32	11:38	07
20	11:53	<b>12:02</b>	-	<b>12:07</b>	07
20	<b>12:23</b>	-	<b>12:32</b>	<b>12:38</b>	07
20	<b>12:53</b>	<b>1:02</b>	-	<b>1:07</b>	07
20	<b>1:23</b>	-	<b>1:32</b>	<b>1:38</b>	07
20	<b>1:53</b>	<b>2:02</b>	-	<b>2:07</b>	07
20	<b>2:23</b>	-	<b>2:32</b>	<b>2:38</b>	07
20	<b>2:53</b>	<b>3:02</b>	-	<b>3:07</b>	07
20	<b>3:23</b>	-	<b>3:32</b>	<b>3:38</b>	07
20	<b>3:53</b>	<b>4:02</b>	-	<b>4:07</b>	07
20	<b>4:23</b>	-	<b>4:32</b>	<b>4:38</b>	07
20	<b>4:53</b>	<b>5:02</b>	-	<b>5:07</b>	07
20	<b>5:23</b>	-	<b>5:32</b>	<b>5:38</b>	07
20	<b>5:53</b>	<b>6:02</b>	-	<b>6:07</b>	07
20	<b>6:23</b>	-	<b>6:32</b>	<b>6:38</b>	07
20	<b>6:53</b>	<b>7:02</b>	-	<b>7:07</b>	07
20	<b>7:23</b>	-	<b>7:32</b>	<b>7:38</b>	07
20	<b>7:53</b>	<b>8:02</b>	-	<b>8:07</b>	07
20	<b>8:23</b>	-	<b>8:32</b>	<b>8:38</b>	07
20	<b>8:53</b>	<b>9:02</b>	-	<b>9:07</b>	07
20	<b>9:23</b>	-	<b>9:32</b>	<b>9:38</b>	07
20	<b>9:53</b>	<b>10:02</b>	-	<b>10:07</b>	-
26	<b>10:23</b>	-	<b>10:32</b>	<b>10:38</b>	-

ROUTE 30

Trip is NOT operated on holidays.

# ROUTE 31 MAP



# ROUTE 31

Weekday

Marsh Road Loop

From Route	East Transfer Point	Pflaum & Alder	Dutch Mill Park & Ride	Marsh & Yesterday	Valor Way & Meinders	Pflaum & Alder	East Transfer Point	To Route
→	<b>E</b>	2	3	4	5	2	<b>E</b>	→
-	-	-	-	6:37	6:43	6:55	7:05	17
17	7:15	7:25	7:32	7:37	7:43	7:55	8:05	17
17	8:15	8:25	8:32	8:37	8:43	8:55	9:05	17
17	9:15	9:25	9:32	9:37	9:43	9:55	10:05	17
17	10:15	10:25	10:32	10:37	10:43	10:55	11:05	17
17	11:15	11:25	11:32	11:37	11:43	11:55	<b>12:05</b>	17
17	<b>12:15</b>	<b>12:25</b>	<b>12:32</b>	<b>12:37</b>	<b>12:43</b>	<b>12:55</b>	<b>1:05</b>	-
17	1:15	1:25	1:32	1:37	1:43	1:55	2:05	17
17	2:15	2:25	2:32	2:37	2:43	2:55	3:05	17
17	3:15	3:25	3:32	3:37	3:43	3:55	4:05	17
17	4:15	4:25	4:32	4:37	4:43	4:55	5:05	17
17	5:15	5:25	5:32	5:37	5:43	5:55	6:05	17
17	6:15	6:25	6:32	6:37	6:43	6:55	7:05	17
17	7:15	7:25	7:32	7:37	7:43	7:55	8:05	17
17	8:15	8:25	8:32	8:37	8:43	8:55	9:05	17
17	9:15	9:25	9:32	9:37	9:43	9:55	10:05	32
17	10:15	10:25	10:32	10:37	10:43	-	-	-

# ROUTE 31

Weekend / Holiday

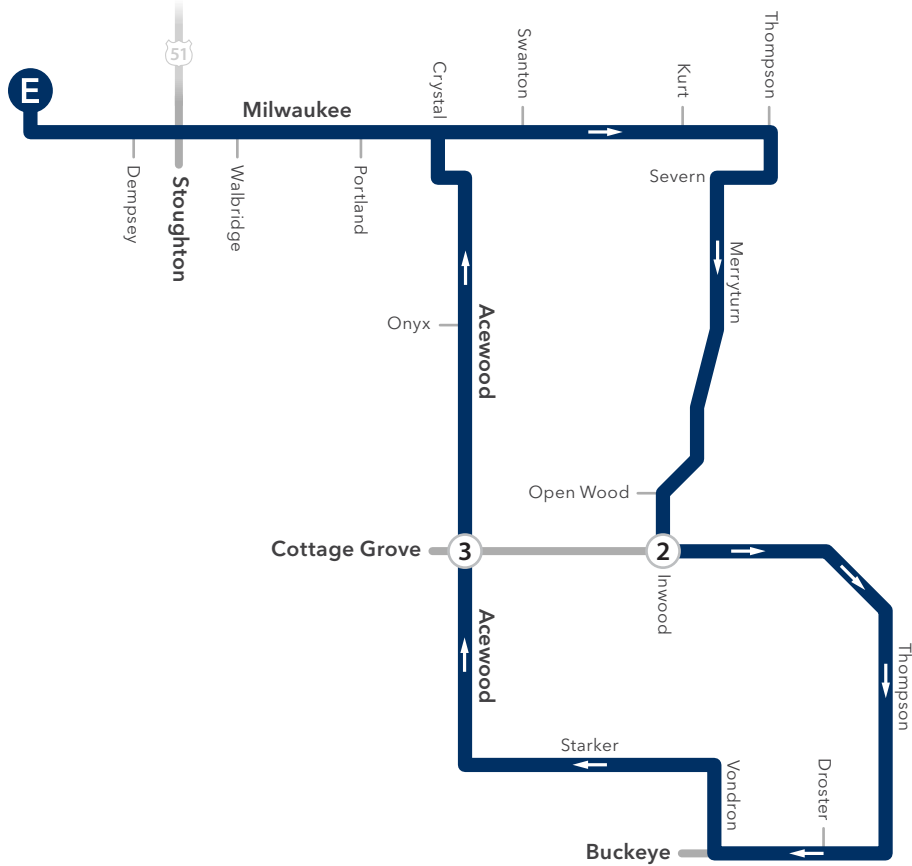
Marsh Road Loop

From Route	East Transfer Point	Pflaum & Alder	Dutch Mill Park & Ride	Marsh & Yesterday	Valor Way & Meinders	Pflaum & Alder	East Transfer Point	To Route
→	<b>E</b>	2	3	4	5	2	<b>E</b>	→
17	7:15	7:25	7:32	7:37	7:43	7:55	8:05	31
17	8:15	8:25	8:32	8:37	8:43	8:55	9:05	31
17	9:15	9:25	9:32	9:37	9:43	9:55	10:05	31
17	10:15	10:25	10:32	10:37	10:43	10:55	11:05	31
17	11:15	11:25	11:32	11:37	11:43	11:55	<b>12:05</b>	31
17	<b>12:15</b>	<b>12:25</b>	<b>12:32</b>	<b>12:37</b>	<b>12:43</b>	<b>12:55</b>	<b>1:05</b>	31
17	1:15	1:25	1:32	1:37	1:43	1:55	2:05	31
17	2:15	2:25	2:32	2:37	2:43	2:55	3:05	31
17	3:15	3:25	3:32	3:37	3:43	3:55	4:05	31
17	4:15	4:25	4:32	4:37	4:43	4:55	5:05	31
17	5:15	5:25	5:32	5:37	5:43	5:55	6:05	31
17	6:15	6:25	6:32	6:37	6:43	6:55	7:05	31
17	7:15	7:25	7:32	7:37	7:43	7:55	8:05	31
17	8:15	8:25	8:32	8:37	8:43	8:55	9:05	31
17	9:15	9:25	9:32	9:37	9:43	9:55	10:05	31
17	10:15	10:25	10:32	10:37	10:43	-	-	-

Trip is NOT operated on holidays.

# ROUTE 32

## ROUTE 32 MAP



## ROUTE 32

Weekday Thompson // Acewood Loop

From Route	East Transfer Point	Cottage Grove & Inwood	Acewood & Cottage Grove	East Transfer Point	To Route
→	<b>E</b>	2	3	<b>E</b>	→
05	6:15	6:23	6:32	6:40	05
05	7:15	7:23	7:32	7:40	05
05	8:15	8:23	8:32	8:40	05
05	9:15	9:23	9:32	9:40	05
05	10:15	10:23	10:32	10:40	05
05	11:15	11:23	11:32	11:40	05
05	12:15	12:23	12:32	12:40	05
-	1:15	1:23	1:32	1:40	05
05	2:15	2:23	2:32	2:40	05
-	3:15	3:23	3:32	3:40	05
05	4:15	4:23	4:32	4:40	05
05	5:15	5:23	5:32	5:40	05
05	6:15	6:23	6:32	6:40	05
05	7:15	7:23	7:32	7:40	05
05	8:15	8:23	8:32	8:40	05
05	9:15	9:23	9:32	9:40	05
31	10:15	10:23	10:32	10:40	05

## ROUTE 32

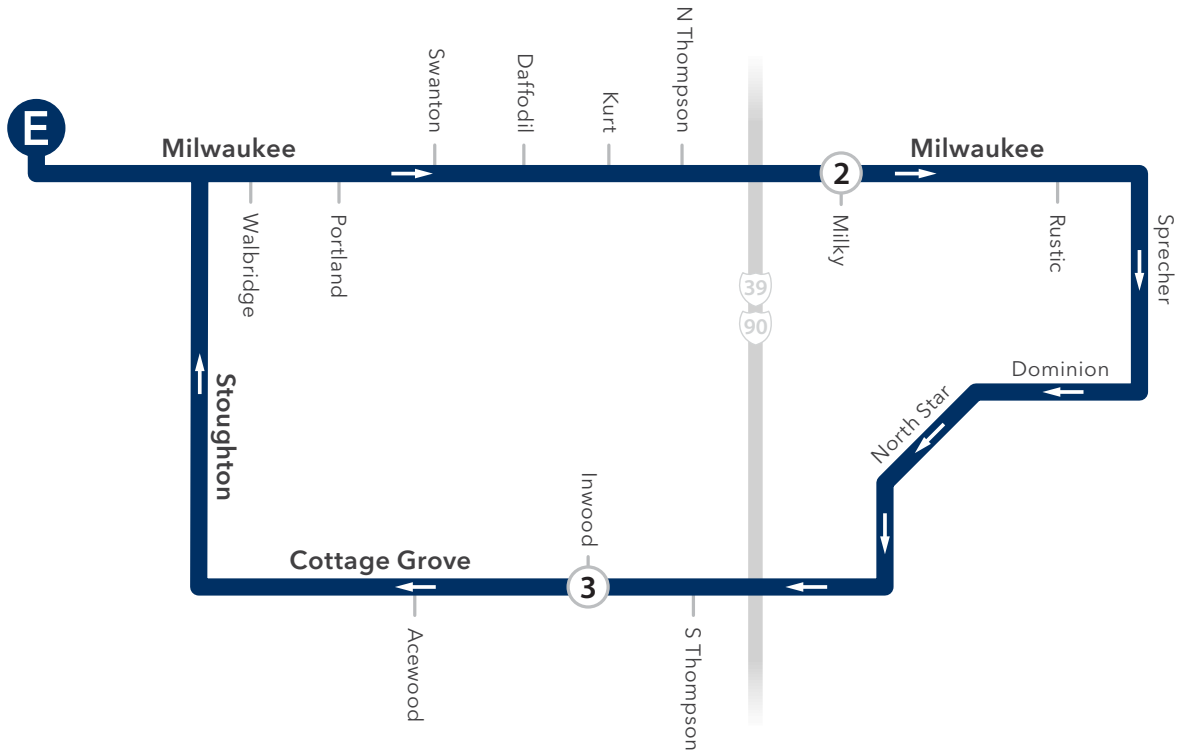
Weekend / Holiday Thompson // Acewood Loop

From Route	East Transfer Point	Cottage Grove & Inwood	Acewood & Cottage Grove	East Transfer Point	To Route
→	<b>E</b>	2	3	<b>E</b>	→
05	7:15	7:23	7:32	7:40	05
05	8:15	8:23	8:32	8:40	05
05	9:15	9:23	9:32	9:40	05
05	10:15	10:23	10:32	10:40	05
05	11:15	11:23	11:32	11:40	05
05	12:15	12:23	12:32	12:40	05
05	1:15	1:23	1:32	1:40	-
05	2:15	2:23	2:32	2:40	05
-	3:15	3:23	3:32	3:40	05
05	4:15	4:23	4:32	4:40	05
05	5:15	5:23	5:32	5:40	05
05	6:15	6:23	6:32	6:40	05
05	7:15	7:23	7:32	7:40	05
05	8:15	8:23	8:32	8:40	05
05	9:15	9:23	9:32	9:40	05
05	10:15	10:23	10:32	10:40	05

Trip is NOT operated on holidays.

# ROUTE 33 MAP

# ROUTE 33



## ROUTE 33

Weekday

Sprecher Loop

From Route	East Transfer Point	Milwaukee & Milky Way	Cottage Grove & Inwood	East Transfer Point	To Route
-	<b>E</b>	<b>2</b>	<b>3</b>	<b>E</b>	-
33	5:45	5:52	6:02	6:10	33
33	6:15	6:22	6:32	6:40	33
33	6:45	6:52	7:02	7:10	33
33	7:15	7:22	7:32	7:40	33
33	7:45	7:52	8:02	8:10	33
33	8:15	8:22	8:32	8:40	-
-	<b>3:45</b>	<b>3:52</b>	<b>4:02</b>	<b>4:10</b>	33
33	4:15	4:22	4:32	4:40	33
33	4:45	4:52	5:02	5:10	33
33	5:15	5:22	5:32	5:40	33
33	5:45	5:52	6:02	6:10	33
33	6:15	6:22	6:32	6:40	-

All trips use Milwaukee eastbound to Sprecher, and Cottage Grove westbound from North Star past Inwood to Highway 51.

No trips travel via N Thompson & Swanton, Wyalusing & Amnicon or Openwood & Merryturn. See Routes 30 or 32.

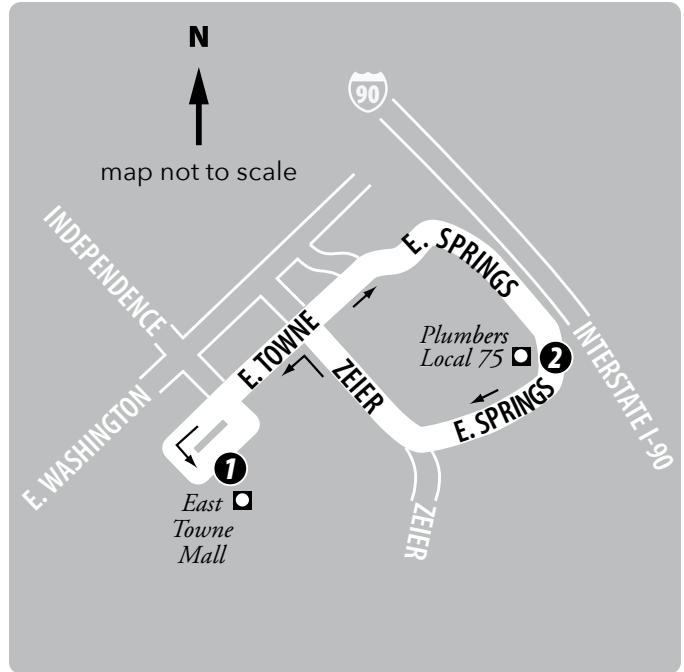
# ROUTE 36

## ROUTE 36

Weekday East Springs Loop

From Route	East Towne Mall	East Springs at Plumbers Local 75	East Towne Mall	To Route
→	①	②	①	→
06	7:04	7:08	7:14	26
06	8:04	8:08	8:14	26
06	9:04	9:08	9:14	26
06	10:04	10:08	10:14	26
06	11:04	11:08	11:14	26
06	12:04	12:08	12:14	26
06	1:04	1:08	1:14	26
-	2:04	2:08	2:14	26
-	3:04	3:08	3:14	26
06	4:04	4:08	4:14	26
06	5:04	5:08	5:14	26
06	6:04	6:08	6:14	26
06	7:04	7:08	7:14	26
06	8:04	8:08	8:14	26
06	9:04	9:08	9:14	26
06	10:04	10:08	10:14	26

## ROUTE 36 MAP



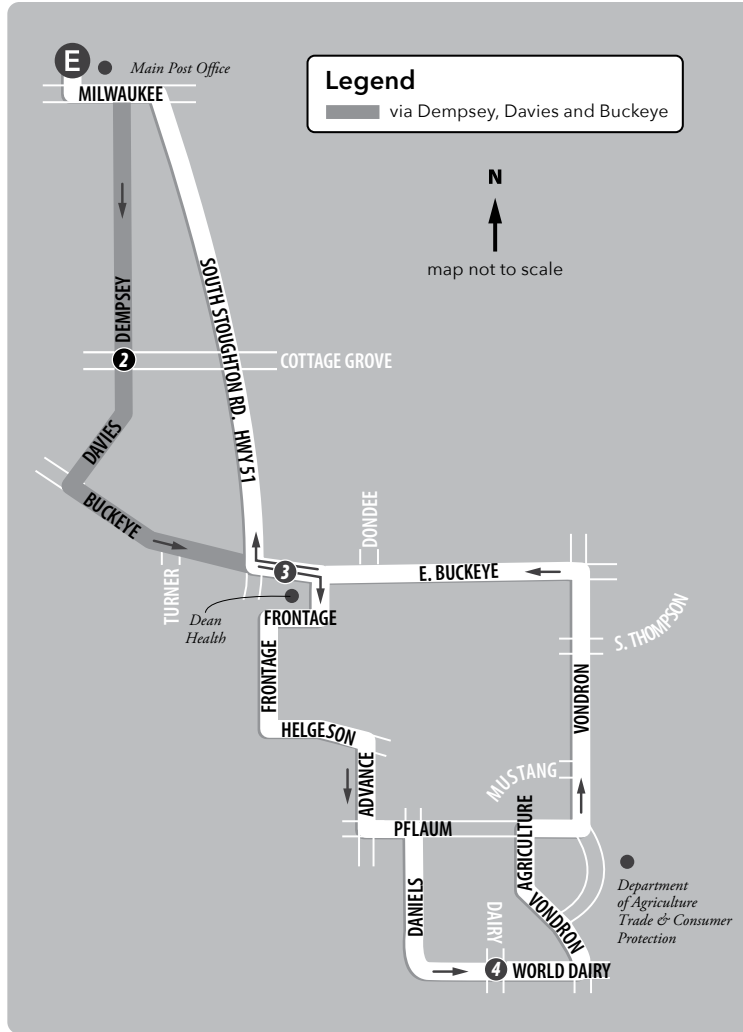
## ROUTE 36

Weekend / Holiday East Springs Loop

From Route	East Towne Mall	East Springs at Plumbers Local 75	East Towne Mall	To Route
→	①	②	①	→
06	8:04	8:08	8:14	26
06	9:04	9:08	9:14	26
06	10:04	10:08	10:14	26
06	11:04	11:08	11:14	26
06	12:04	12:08	12:14	26
06	1:04	1:08	1:14	26
-	2:04	2:08	2:14	26
-	3:04	3:08	3:14	26
06	4:04	4:08	4:14	26
06	5:04	5:08	5:14	26
06	6:04	6:08	6:14	26
06	7:04	7:08	7:14	26
06	8:04	8:08	8:14	26
06	9:04	9:08	9:14	26
06	10:04	10:08	10:14	-

Trip is NOT operated on holidays.

# ROUTE 39 MAP



## ROUTE 39

Weekday

World Dairy Loop

From Route	East Transfer Point	Dempsey & Cottage Grove	Buckeye at Dean Clinic East	World Dairy & Dairy	Buckeye at Dean Clinic East	East Transfer Point	To Route
→	<b>E</b>	2	3	4	3	<b>E</b>	→
05	6:45	6:49	6:53	6:58	7:04	7:12	05
05	7:45	7:49	7:53	7:58	8:04	8:12	05
05	8:45	8:49	8:53	8:58	9:04	9:12	05
05	9:45	9:49	9:53	9:58	10:04	10:12	-
05	10:45	10:49	10:53	10:58	11:04	11:12	05
05	11:45	11:49	11:53	11:58	12:04	12:12	05
05	12:45	12:49	12:53	12:58	1:04	1:12	05
05	1:45	1:49	1:53	1:58	2:04	2:12	05
05	2:45	2:49	2:53	2:58	3:04	3:12	05
05	3:45	3:49	3:53	3:58	4:04	4:12	05
05	4:45	4:49	4:53	4:58	5:04	5:12	05
05	5:45	5:49	5:53	5:58	6:04	6:12	-

# ROUTE 40

## ROUTE 40

Weekday

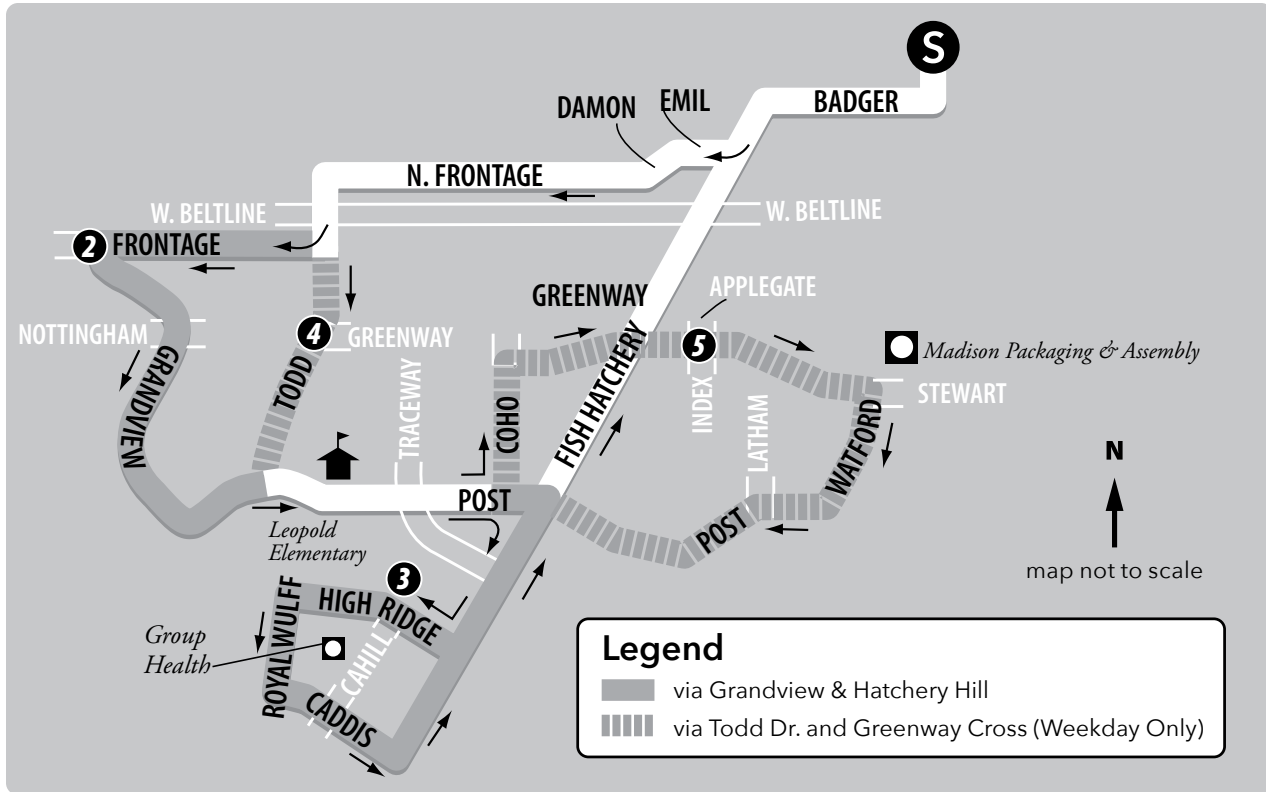
Arbor Hills Loop

From Route	South Transfer Point	Grandview & Frontage	High Ridge & Cahill	Todd & Greenway	Greenway & Applegate	South Transfer Point	To Route
→	<b>S</b>	2	3	4	5	<b>S</b>	→
-	-	5:41	5:47	-	-	5:56	16
16	6:00	-	-	6:06	6:13	6:25	16
13	6:30	6:38	6:45	-	-	6:55	16
16	7:00	-	-	7:06	7:13	7:25	16
13	7:30	7:38	7:45	-	-	7:55	16
16	8:00	-	-	8:06	8:13	8:25	16
13	8:30	8:38	8:45	-	-	8:55	16
16	9:00	-	-	9:06	9:13	9:25	16
13	9:30	9:38	9:45	-	-	9:55	16
-	10:00	-	-	10:06	10:13	10:25	16
13	10:30	10:38	10:45	-	-	10:55	16
16	11:00	-	-	11:06	11:13	11:25	16
13	11:30	11:38	11:45	-	-	11:55	16
16	<b>12:00</b>	-	-	<b>12:06</b>	<b>12:13</b>	<b>12:25</b>	16
13	<b>12:30</b>	<b>12:38</b>	<b>12:45</b>	-	-	<b>12:55</b>	16
16	<b>1:00</b>	-	-	<b>1:06</b>	<b>1:13</b>	<b>1:25</b>	16
13	<b>1:30</b>	<b>1:38</b>	<b>1:45</b>	-	-	<b>1:55</b>	-
16	<b>2:00</b>	-	-	<b>2:06</b>	<b>2:13</b>	<b>2:25</b>	16
13	<b>2:30</b>	<b>2:38</b>	<b>2:45</b>	-	-	<b>2:55</b>	16
16	<b>3:00</b>	-	-	<b>3:06</b>	<b>3:13</b>	<b>3:25</b>	16
13	<b>3:30</b>	<b>3:38</b>	<b>3:45</b>	-	-	<b>3:55</b>	16
16	<b>4:00</b>	-	-	<b>4:06</b>	<b>4:13</b>	<b>4:25</b>	16
13	<b>4:30</b>	<b>4:38</b>	<b>4:45</b>	-	-	<b>4:55</b>	16
16	<b>5:00</b>	-	-	<b>5:06</b>	<b>5:13</b>	<b>5:25</b>	16
13	<b>5:30</b>	<b>5:38</b>	<b>5:45</b>	-	-	<b>5:55</b>	16
13	<b>6:30</b>	<b>6:38</b>	<b>6:45</b>	-	-	<b>6:55</b>	16
13	<b>7:30</b>	<b>7:38</b>	<b>7:45</b>	-	-	<b>7:55</b>	16
13	<b>8:30</b>	<b>8:38</b>	<b>8:45</b>	-	-	<b>8:55</b>	16
13	<b>9:30</b>	<b>9:38</b>	<b>9:45</b>	-	-	<b>9:55</b>	16
13	<b>10:30</b>	<b>10:38</b>	<b>10:45</b>	-	-	<b>10:55</b>	05



# ROUTE 40 MAP

# ROUTE 40



## ROUTE 40

Weekend / Holiday

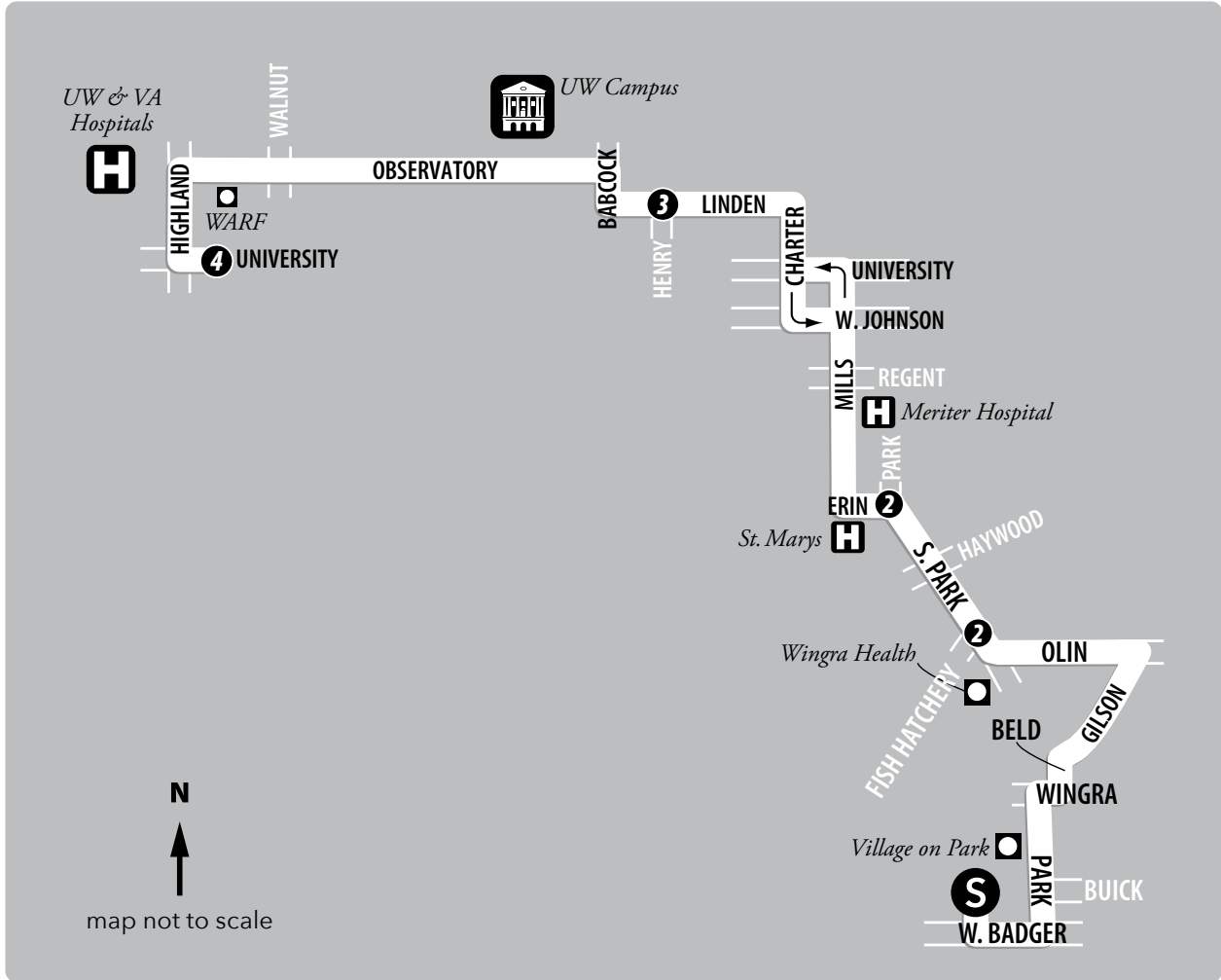
Arbor Hills Loop

From Route	South Transfer Point	Grandview & Frontage	High Ridge & Cahill	Todd & Greenway	Greenway & Applegate	South Transfer Point	To Route
→	<b>S</b>	<b>2</b>	<b>3</b>	<b>4</b>	<b>5</b>	<b>S</b>	→
-	-	6:11	6:17	-	-	6:26	05
13	6:30	6:38	6:45	-	-	6:55	16
13	7:30	7:38	7:45	-	-	7:55	16
13	8:30	8:38	8:45	-	-	8:55	16
13	9:30	9:38	9:45	-	-	9:55	16
13	10:30	10:38	10:45	-	-	10:55	16
13	11:30	11:38	11:45	-	-	11:55	16
13	12:30	12:38	12:45	-	-	12:55	16
13	1:30	1:38	1:45	-	-	1:55	16
13	2:30	2:38	2:45	-	-	2:55	16
13	3:30	3:38	3:45	-	-	3:55	16
13	4:30	4:38	4:45	-	-	4:55	16
13	5:30	5:38	5:45	-	-	5:55	16
13	6:30	6:38	6:45	-	-	6:55	16
13	7:30	7:38	7:45	-	-	7:55	16
13	8:30	8:38	8:45	-	-	8:55	16
13	9:30	9:38	9:45	-	-	9:55	16
13	10:30	10:38	10:45	-	-	10:55	05

Trip is NOT operated on holidays.

# ROUTE 44

## ROUTE 44 MAP



### ROUTE 44

Weekday a.m.

STP // UW Campus

From Route	South Transfer Point	Park & Fish Hatch	Linden at Henry Mall	University & Highland	To Route
→	<b>S</b>	<b>2</b>	<b>3</b>	<b>4</b>	→
-	6:15	6:24	6:33	6:41	48
49	6:45	6:54	7:04	7:12	48
49	7:12	7:22	7:35	7:44	48
49	7:41	7:52	8:05	8:15	-
49	8:13	8:24	8:37	8:46	-
49	8:44	8:54	9:06	9:14	-
23	9:15	9:24	9:35	9:43	-

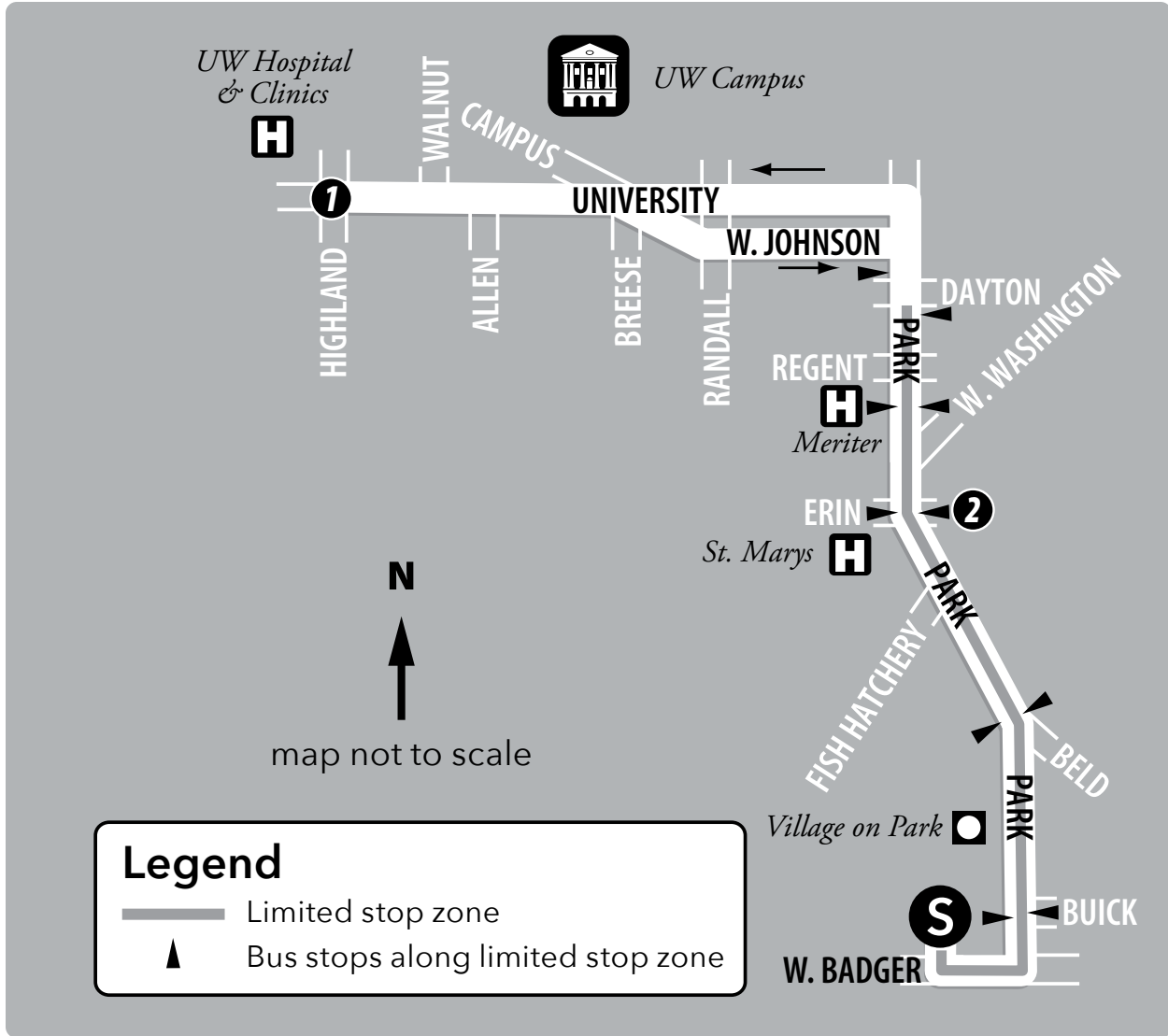
### ROUTE 44

Weekday p.m.

UW Campus // STP

From Route	University & Highland	Linden at Henry Mall	Park & Erin	South Transfer Point	To Route
→	<b>4</b>	<b>3</b>	<b>2</b>	<b>S</b>	→
-	2:46	2:53	3:03	3:12	23
-	3:23	3:30	3:40	3:49	49
-	3:51	3:59	4:10	4:19	49
-	4:20	4:28	4:40	4:49	49
48	4:50	4:58	5:10	5:19	49
48	5:20	5:28	5:40	5:49	49
48	5:49	5:57	6:07	6:16	-

# ROUTE 48 MAP



## ROUTE 48

Weekday a.m. UW Campus // STP

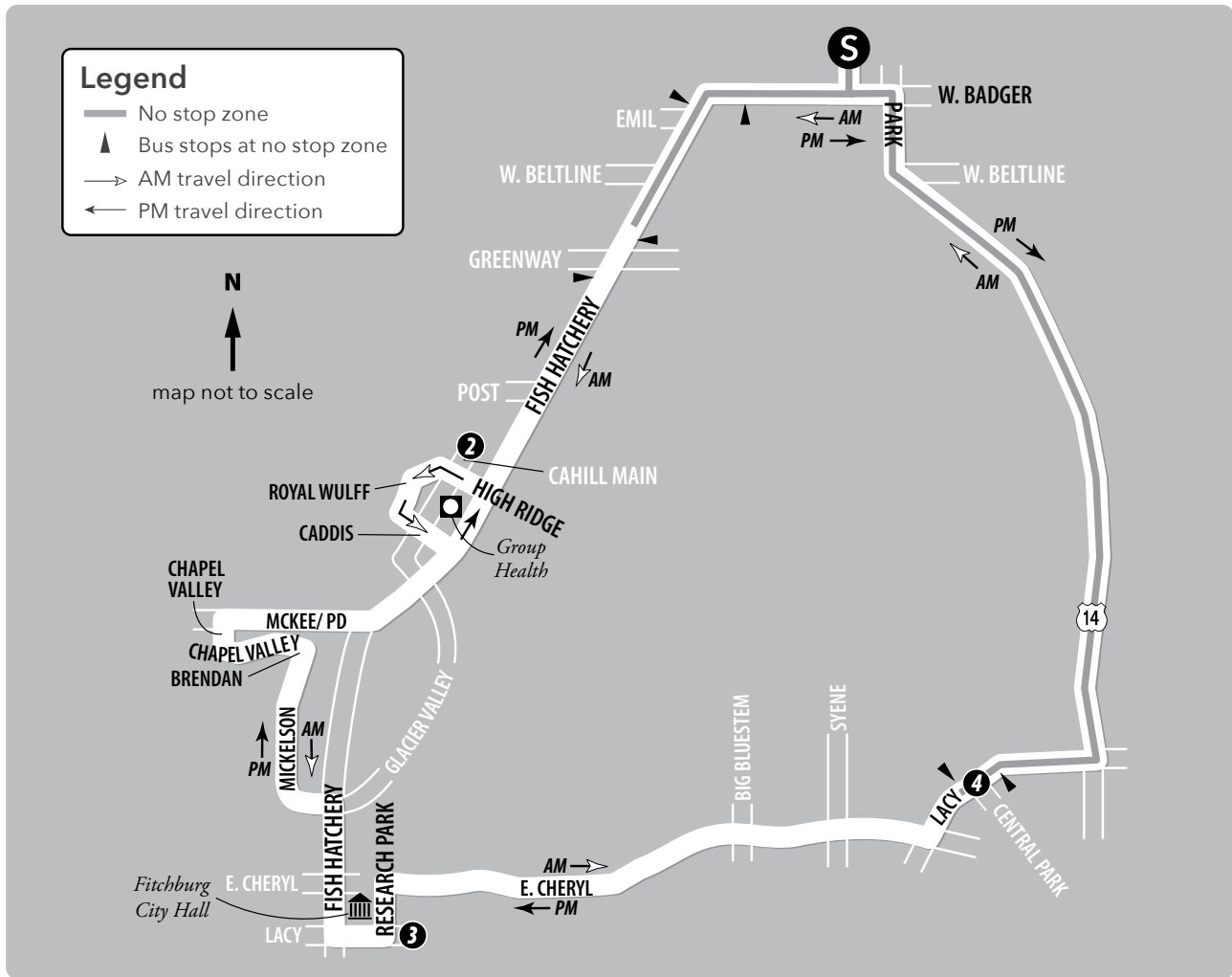
From Route	University & Highland	Park & Erin	South Transfer Point	To Route
→	①	②	S	→
44	6:43	6:51	6:56	49
44	7:14	7:22	7:27	49
44	7:44	7:52	7:57	49

## ROUTE 48

Weekday p.m. STP // UW Campus

From Route	South Transfer Point	Park & Erin	Highland & University	To Route
→	S	②	①	→
49	4:30	4:35	4:47	44
49	5:00	5:05	5:17	44
49	5:30	5:35	5:47	44

# ROUTE 49 MAP



## ROUTE 49

Weekday a.m.

Hatchery Hill // Lacy Loop

From Route	South Transfer Point	High Ridge & Cahill	Research Park & Lacy	Lacy & Central Park	South Transfer Point	To Route
→	<b>S</b>	<b>2</b>	<b>3</b>	<b>4</b>	<b>S</b>	→
-	6:15	6:21	6:30	6:37	6:43	44
-	6:42	6:48	6:57	7:04	7:10	44
48	7:10	7:16	7:25	7:32	7:39	44
48	7:43	7:49	7:58	8:05	8:11	44
48	8:14	8:20	8:29	8:36	8:42	44

## ROUTE 49

Weekday p.m.

Lacy // Hatchery Hill Loop

From Route	South Transfer Point	Lacy & Central Park	Research Park & Lacy	High Ridge & Cahill	South Transfer Point	To Route
→	<b>S</b>	<b>4</b>	<b>3</b>	<b>2</b>	<b>S</b>	→
44	3:53	3:57	4:04	4:13	4:22	48
44	4:23	4:27	4:34	4:43	4:52	48
44	4:53	4:57	5:04	5:13	5:22	48
44	5:23	5:27	5:34	5:43	5:52	-
44	5:53	5:57	6:04	6:13	6:22	-

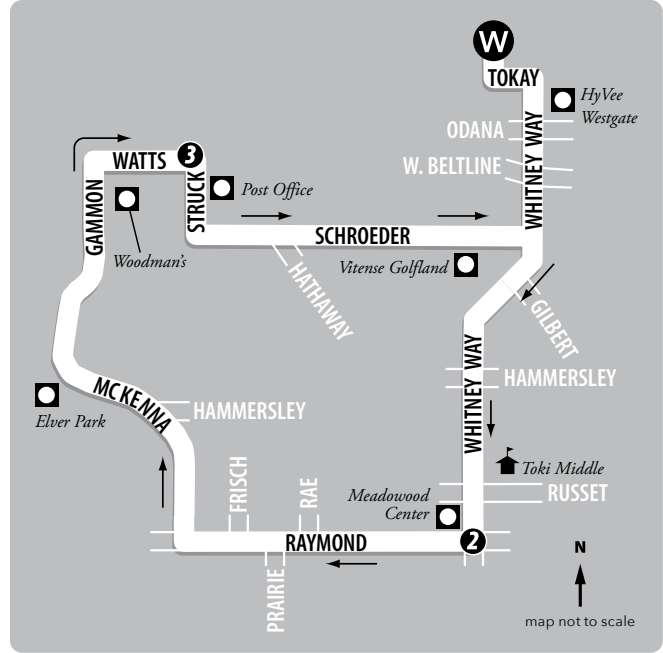
# ROUTE 50

Weekday

Raymond Loop

From Route	West Transfer Point	Raymond & Whitney	Struck & Watts	West Transfer Point	To Route
-	-	5:37	5:46	5:56	50
50	6:00	6:06	6:15	6:25	07
07	6:30	6:36	6:45	6:55	50
50	7:00	7:06	7:15	7:25	07
07	7:30	7:36	7:45	7:55	50
50	8:00	8:06	8:15	8:25	07
52	8:30	8:36	8:45	8:55	50
50	9:00	9:06	9:15	9:25	07
07	9:30	9:36	9:45	9:55	50
50	10:00	10:06	10:15	10:25	07
07	10:30	10:36	10:45	10:55	50
50	11:00	11:06	11:15	11:25	07
07	11:30	11:36	11:45	11:55	50
50	12:00	12:06	12:15	12:25	07
07	12:30	12:36	12:45	12:55	50
50	1:00	1:06	1:15	1:25	07
07	1:30	1:36	1:45	1:55	50
50	2:00	2:06	2:15	2:25	07
07	2:30	2:36	2:45	2:55	50
50	3:00	3:06	3:15	3:25	07
-	3:30	3:36	3:45	3:55	50
50	4:00	4:06	4:15	4:25	07
07	4:30	4:36	4:45	4:55	50
50	5:00	5:06	5:15	5:25	07
07	5:30	5:36	5:45	5:55	50
50	6:00	6:06	6:15	6:25	07
07	6:30	6:36	6:45	6:55	50
50	7:00	7:06	7:15	7:25	07
07	7:30	7:36	7:45	7:55	50
50	8:00	8:06	8:15	8:25	07
07	8:30	8:36	8:45	8:55	50
50	9:00	9:06	9:15	9:25	07
07	9:30	9:36	9:45	9:55	50
50	10:00	10:06	10:15	10:25	07
18	10:30	10:36	10:45	10:55	-
02	10:58	11:03	11:10	11:18	-

# ROUTE 50 MAP



# ROUTE 50

# ROUTE 50

Weekend / Holiday

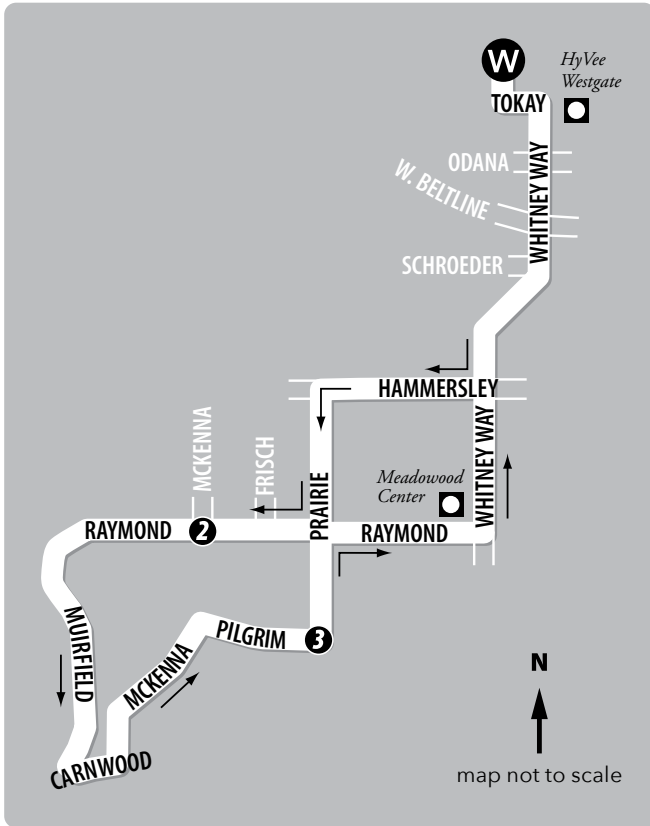
Raymond Loop

From Route	West Transfer Point	Raymond & Whitney	Struck & Watts	West Transfer Point	To Route
-	-	6:07	6:16	6:26	51
02	7:00	7:06	7:15	7:25	02
02	8:00	8:06	8:15	8:25	02
02	9:00	9:06	9:15	9:25	02
02	10:00	10:06	10:15	10:25	02
02	11:00	11:06	11:15	11:25	02
02	12:00	12:06	12:15	12:25	02
02	1:00	1:06	1:15	1:25	-
02	2:00	2:06	2:15	2:25	02
02	3:00	3:06	3:15	3:25	02
02	4:00	4:06	4:15	4:25	02
02	5:00	5:06	5:15	5:25	02
02	6:00	6:06	6:15	6:25	02
02	7:00	7:06	7:15	7:25	02
02	8:00	8:06	8:15	8:25	02
02	9:00	9:06	9:15	9:25	02
02	10:00	10:06	10:15	10:25	59
18	10:58	11:03	11:10	11:18	-

Trip is NOT operated on holidays.

# ROUTE 51

## ROUTE 51 MAP



## ROUTE 51

Weekday

Muir Field Loop

From Route	West Transfer Point	Raymond & McKenna	Prairie & Pilgrim	West Transfer Point	To Route
→	<b>W</b>	②	③	<b>W</b>	→
-	-	5:40	5:47	5:56	02
02	6:30	6:38	6:46	6:55	02
02	7:30	7:38	7:46	7:55	02
02	8:30	8:38	8:46	8:55	02
02	9:30	9:38	9:46	9:55	02
02	10:30	10:38	10:46	10:55	02
02	11:30	11:38	11:46	11:55	02
02	<b>12:30</b>	<b>12:38</b>	<b>12:46</b>	<b>12:55</b>	02
02	1:30	1:38	1:46	1:55	02
-	2:30	2:38	2:46	2:55	02
-	3:30	3:38	3:46	3:55	02
02	4:30	4:38	4:46	4:55	02
02	5:30	5:38	5:46	5:55	02
02	6:30	6:38	6:46	6:55	02
02	7:30	7:38	7:46	7:55	02
02	8:30	8:38	8:46	8:55	02
02	9:30	9:38	9:46	9:55	67
02	10:30	10:38	10:46	10:55	02

## ROUTE 51

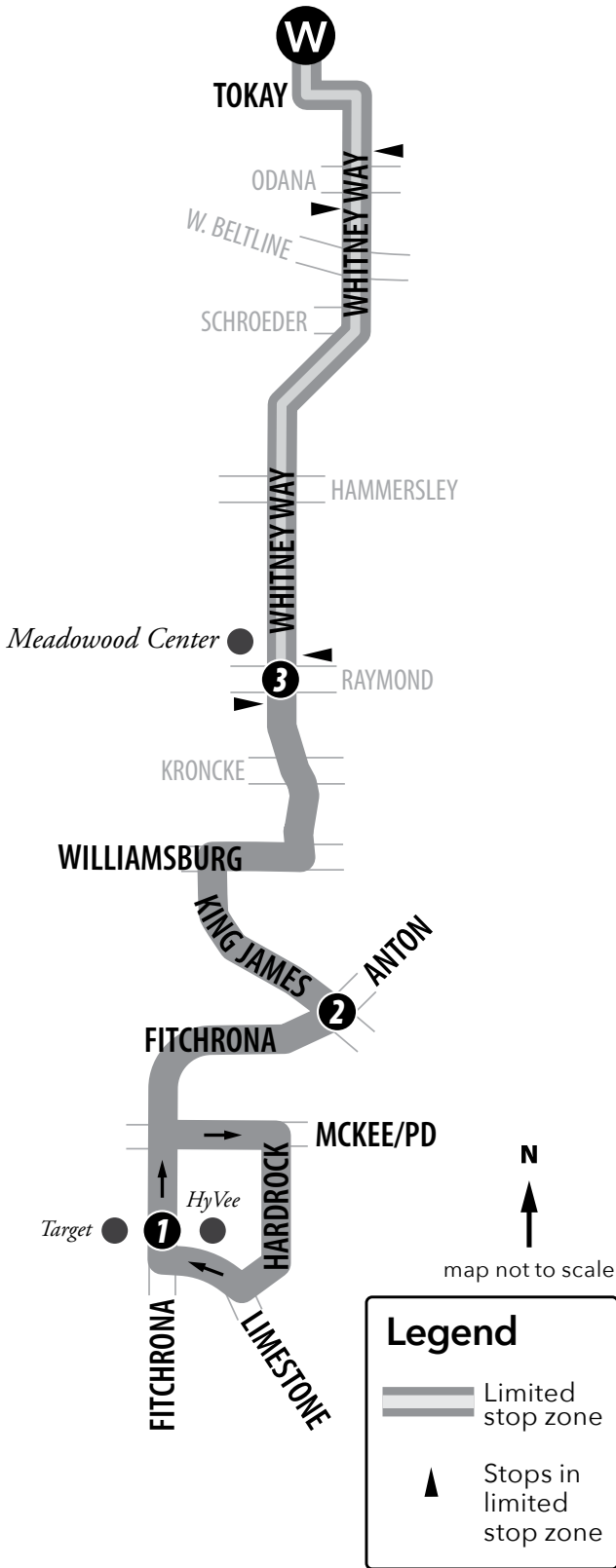
Weekend / Holiday

Muir Field Loop

From Route	West Transfer Point	Raymond & McKenna	Prairie & Pilgrim	West Transfer Point	To Route
→	<b>W</b>	②	③	<b>W</b>	→
50	6:30	6:38	6:46	6:55	02
02	7:30	7:38	7:46	7:55	02
02	8:30	8:38	8:46	8:55	02
02	9:30	9:38	9:46	9:55	02
02	10:30	10:38	10:46	10:55	02
02	11:30	11:38	11:46	11:55	02
02	<b>12:30</b>	<b>12:38</b>	<b>12:46</b>	<b>12:55</b>	02
02	1:30	1:38	1:46	1:55	02
02	2:30	2:38	2:46	2:55	02
-	3:30	3:38	3:46	3:55	02
02	4:30	4:38	4:46	4:55	02
02	5:30	5:38	5:46	5:55	02
02	6:30	6:38	6:46	6:55	02
02	7:30	7:38	7:46	7:55	02
02	8:30	8:38	8:46	8:55	02
02	9:30	9:38	9:46	9:55	02
59	10:30	10:38	10:46	10:55	02

Trip is NOT operated on holidays.

# ROUTE 52 MAP



## ROUTE 52

Weekday – Orchard Pointe // West Transfer Point

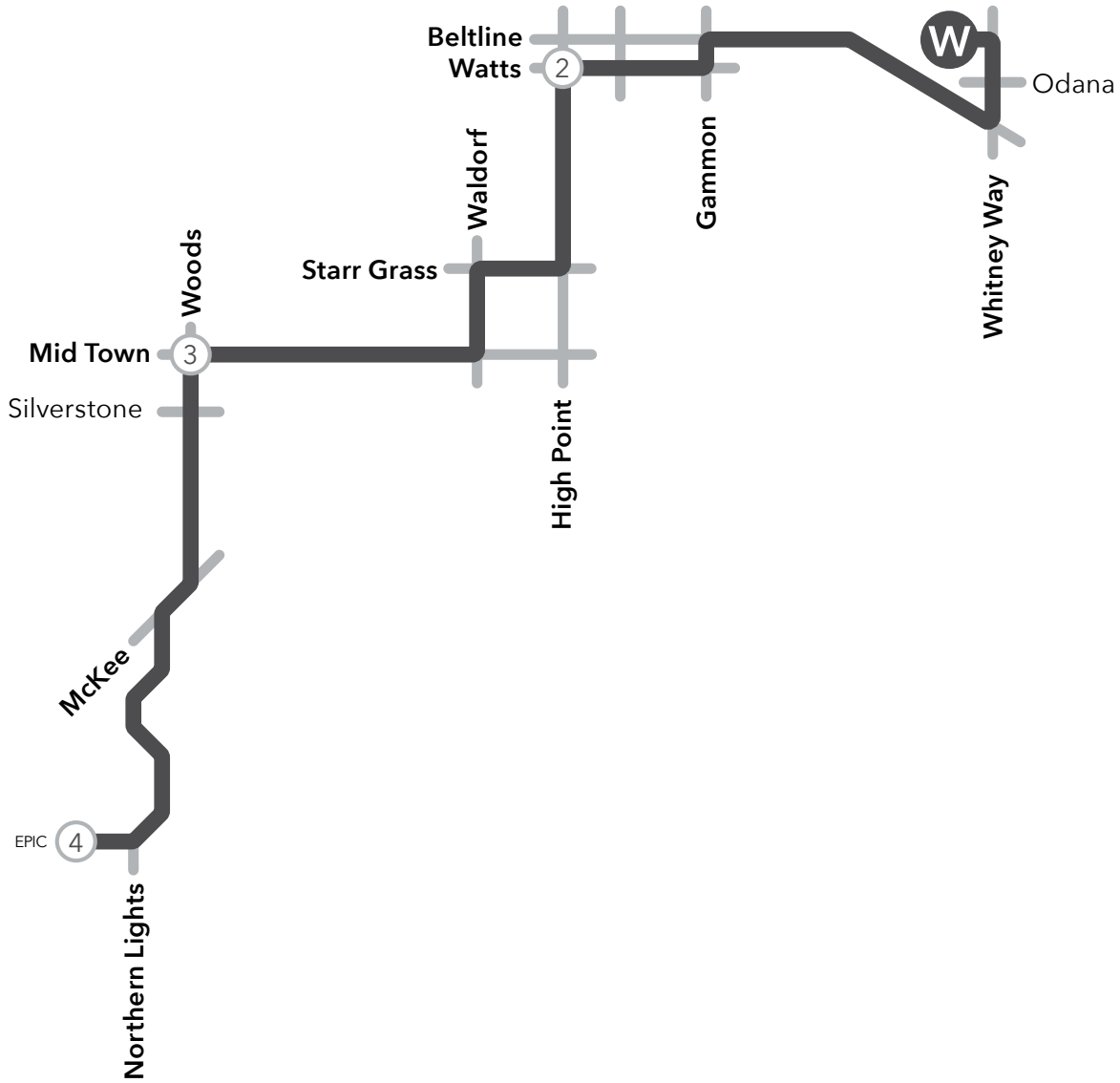
From Route	Fitchrona at Target	King James & Anton	Whitney & Raymond	West Transfer Point	To Route
	1	2	3	W	
52	6:12	6:14	6:18	6:26	02
52	7:12	7:14	7:18	7:26	02
52	8:12	8:14	8:18	8:26	50
52	9:12	9:14	9:18	9:26	02
52	10:12	10:14	10:18	10:26	02
52	11:12	11:14	11:18	11:26	02
52	12:12	12:14	12:18	12:26	02
52	1:12	1:14	1:18	1:26	02
52	2:12	2:14	2:18	2:26	02
52	3:12	3:14	3:18	3:26	02
52	4:12	4:14	4:18	4:26	02
52	5:12	5:14	5:18	5:26	02
52	6:12	6:14	6:18	6:26	02
52	7:12	7:14	7:18	7:26	02
52	8:12	8:14	8:18	8:26	02
52	9:12	9:14	9:18	9:26	02
52	10:12	10:14	10:18	10:26	02

Weekday – West Transfer Point // Orchard Pointe

From Route	West Transfer Point	Whitney & Raymond	King James & Anton	Fitchrona at Target	To Route
	W	3	2	1	
02	6:00	6:06	6:10	6:12	52
02	7:00	7:06	7:10	7:12	52
02	8:00	8:06	8:10	8:12	52
02	9:00	9:06	9:10	9:12	52
02	10:00	10:06	10:10	10:12	52
02	11:00	11:06	11:10	11:12	52
02	12:00	12:06	12:10	12:12	52
02	1:00	1:06	1:10	1:12	52
02	2:00	2:06	2:10	2:12	52
02	3:00	3:06	3:10	3:12	52
02	4:00	4:06	4:10	4:12	52
02	5:00	5:06	5:10	5:12	52
02	6:00	6:06	6:10	6:12	52
02	7:00	7:06	7:10	7:12	52
02	8:00	8:06	8:10	8:12	52
02	9:00	9:06	9:10	9:12	52
18	10:00	10:06	10:10	10:12	52

ROUTE 52

# ROUTE 55 MAP



## ROUTE 55

Weekday WTP // Verona // Epic Campus

From Route	West Transfer Point	High Point & Watts	Woods & Mid Town	Epic Campus	To Route
→	<b>W</b>	<b>2</b>	<b>3</b>	<b>4</b>	→
-	6:30	6:39	6:46	6:55	75
55	7:30	7:39	7:46	7:55	75
55	8:00	8:09	8:16	8:25	75
-	4:30	4:40	4:48	5:00	75
-	5:00	5:10	5:18	5:30	75
55	5:45	5:55	6:03	6:15	75
55	6:00	6:10	6:18	6:30	75

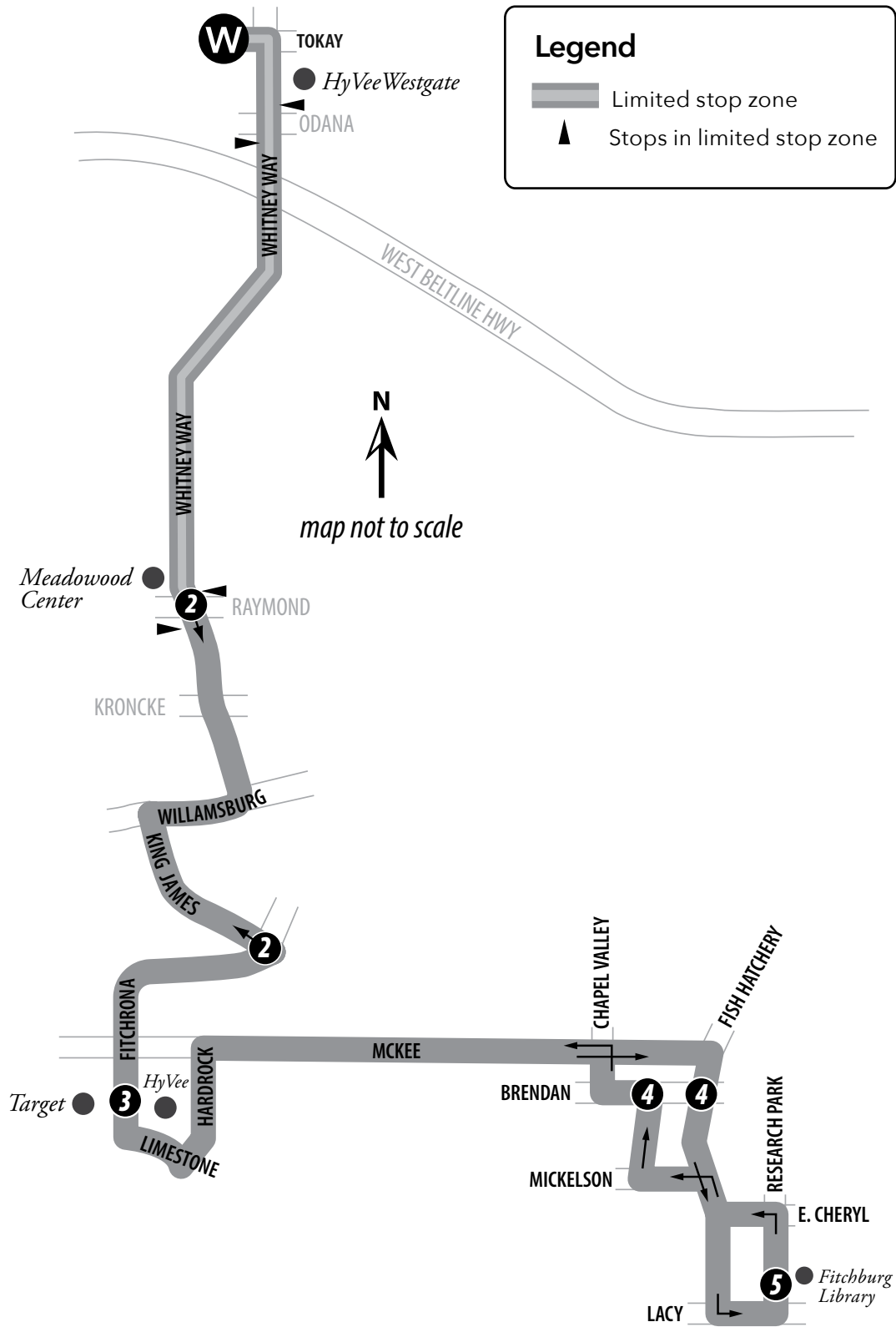
## ROUTE 55

Weekday Epic Campus // Verona // WTP

From Route	Epic Campus	Woods & Mid Town	High Point & Watts	West Transfer Point	To Route
→	<b>4</b>	<b>3</b>	<b>2</b>	<b>W</b>	→
75	6:50	6:54	7:05	7:16	55
75	7:20	7:24	7:35	7:46	55
75	8:24	8:28	8:39	8:50	-
75	8:39	8:43	8:54	9:05	-
75	5:05	5:09	5:23	5:35	55
75	5:20	5:24	5:38	5:50	55
75	6:25	6:29	6:43	6:55	-



# ROUTE 59 MAP



# ROUTE 59

## ROUTE 59

Weekend / Holiday – West Transfer Point // Orchard Pointe // Fitchburg

From Route	West Transfer Point	Raymond & Whitney	Fitchrona at Target	Fish Hatch & Brendan	Research Park & Lacy	To Route
	W	2	3	4	5	
18	7:30	7:35	7:43	7:51	7:54	59
18	8:30	8:35	8:43	8:51	8:54	59
18	9:30	9:35	9:43	9:51	9:54	59
18	10:30	10:35	10:43	10:51	10:54	59
18	11:30	11:35	11:43	11:51	11:54	59
18	12:30	12:35	12:43	12:51	12:54	59
18	1:30	1:35	1:43	1:51	1:54	59
-	2:30	2:35	2:43	2:51	2:54	59
18	3:30	3:35	3:43	3:51	3:54	59
18	4:30	4:35	4:43	4:51	4:54	59
18	5:30	5:35	5:43	5:51	5:54	59
18	6:30	6:35	6:43	6:51	6:54	59
18	7:30	7:35	7:43	7:51	7:54	59
18	8:30	8:35	8:43	8:51	8:54	59
18	9:30	9:35	9:43	9:51	9:54	59
50	10:30	10:35	10:43	-	-	-

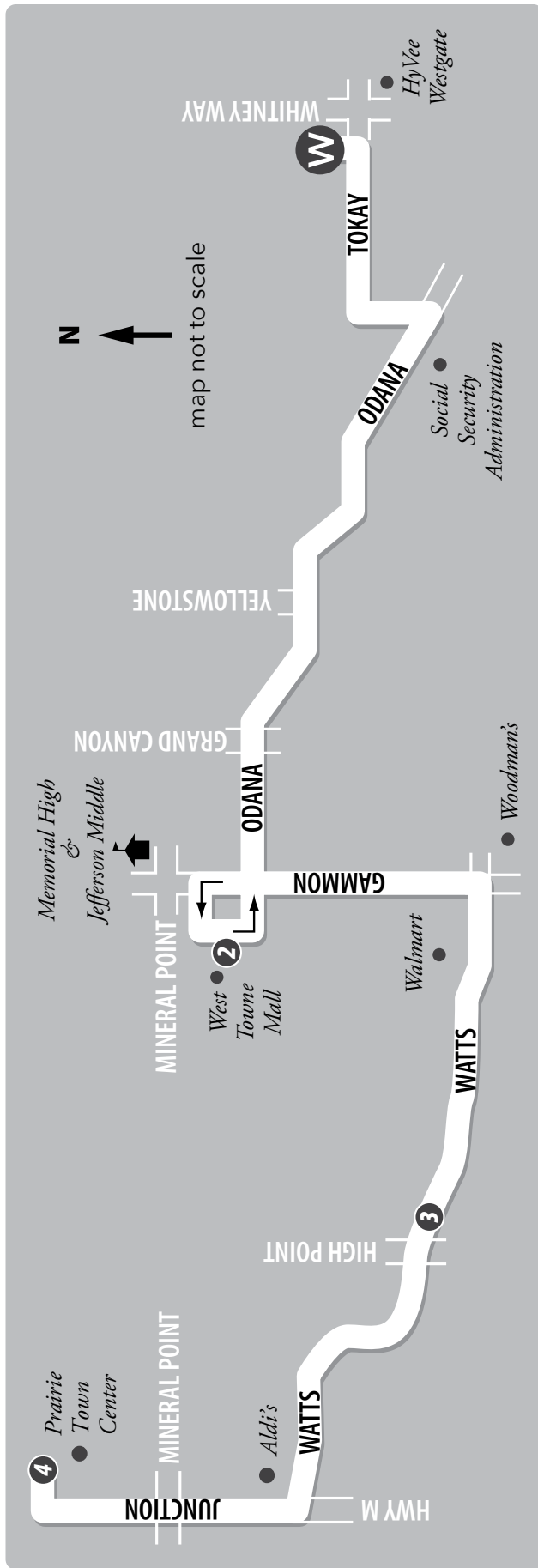
## ROUTE 59

Weekend / Holiday – Fitchburg // Orchard Pointe // West Transfer Point

From Route	Research Park & Lacy	Mickelson & Brendan	Fitchrona at Target	King James & Anton	West Transfer Point	To Route
	5	4	3	2	W	
-	-	-	-	7:14	7:25	18
59	7:57	8:01	8:12	8:14	8:25	18
59	8:57	9:01	9:12	9:14	9:25	18
59	9:57	10:01	10:12	10:14	10:25	18
59	10:57	11:01	11:12	11:14	11:25	18
59	11:57	12:01	12:12	12:14	12:25	18
59	12:57	1:01	1:12	1:14	1:25	-
59	1:57	2:01	2:12	2:14	2:25	18
59	2:57	3:01	3:12	3:14	3:25	18
59	3:57	4:01	4:12	4:14	4:25	18
59	4:57	5:01	5:12	5:14	5:25	18
59	5:57	6:01	6:12	6:14	6:25	18
59	6:57	7:01	7:12	7:14	7:25	18
59	7:57	8:01	8:12	8:14	8:25	18
59	8:57	9:01	9:12	9:14	9:25	18
59	9:57	10:01	10:12	10:14	10:25	51

Trip is NOT operated on holidays.

# ROUTE 63 MAP



# ROUTE 63

Weekend / Holiday – WTP // Prairie Town Center

From Route	West Transfer Point	West Towne Mall	Watts & High Point	Prairie Town Center	To Route
→	<b>W</b>	②	③	④	→
07	7:31	7:38	7:43	7:48	68
07	8:31	8:38	8:43	8:48	68
07	9:31	9:38	9:43	9:48	68
07	10:31	10:38	10:43	10:48	68
07	11:31	11:38	11:43	11:48	68
07	<b>12:31</b>	<b>12:38</b>	<b>12:43</b>	<b>12:48</b>	68
07	<b>1:31</b>	<b>1:38</b>	<b>1:43</b>	<b>1:48</b>	68
07	<b>2:31</b>	<b>2:38</b>	<b>2:43</b>	<b>2:48</b>	68
07	<b>3:31</b>	<b>3:38</b>	<b>3:43</b>	<b>3:48</b>	68
07	<b>4:31</b>	<b>4:38</b>	<b>4:43</b>	<b>4:48</b>	68
07	<b>5:31</b>	<b>5:38</b>	<b>5:43</b>	<b>5:48</b>	68
07	<b>6:31</b>	<b>6:38</b>	<b>6:43</b>	<b>6:48</b>	68
07	<b>7:31</b>	<b>7:38</b>	<b>7:43</b>	<b>7:48</b>	68
07	<b>8:31</b>	<b>8:38</b>	<b>8:43</b>	<b>8:48</b>	68
07	<b>9:31</b>	<b>9:38</b>	<b>9:43</b>	<b>9:48</b>	68
67	<b>10:31</b>	<b>10:38</b>	<b>10:43</b>	<b>10:48</b>	-

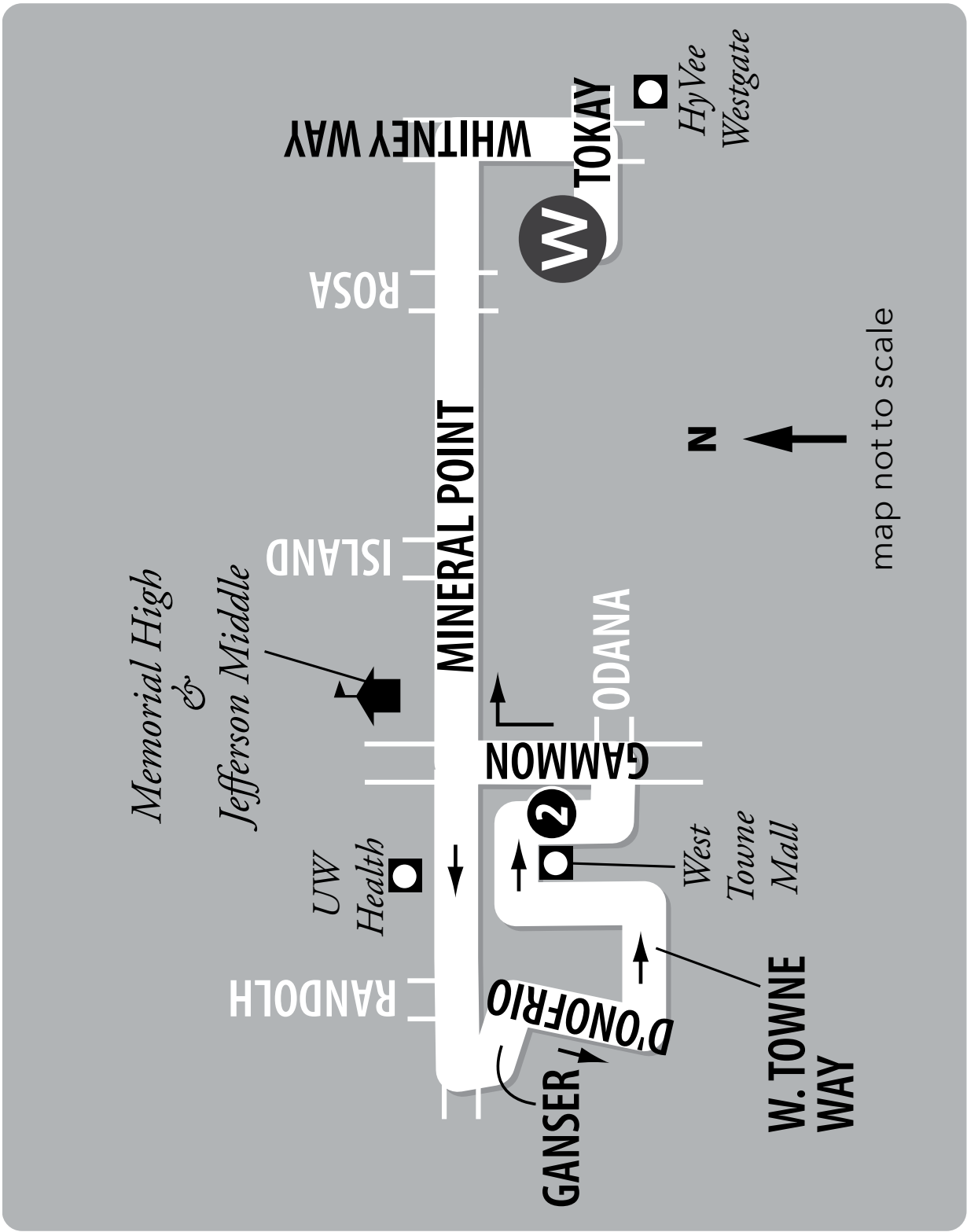
Weekend / Holiday – Prairie Town Center // WTP

From Route	Prairie Town Center	Watts & High Point	West Towne Mall	West Transfer Point	To Route
→	④	③	②	<b>W</b>	→
-	6:32	6:37	6:45	6:53	07
68	7:32	7:37	7:45	7:53	07
68	8:32	8:37	8:45	8:53	07
68	9:32	9:37	9:45	9:53	07
68	10:32	10:37	10:45	10:53	07
68	11:32	11:37	11:45	11:53	07
68	<b>12:32</b>	<b>12:37</b>	<b>12:45</b>	<b>12:53</b>	07
68	<b>1:32</b>	<b>1:37</b>	<b>1:45</b>	<b>1:53</b>	07
68	<b>2:32</b>	<b>2:37</b>	<b>2:45</b>	<b>2:53</b>	07
68	<b>3:32</b>	<b>3:37</b>	<b>3:45</b>	<b>3:53</b>	07
68	<b>4:32</b>	<b>4:37</b>	<b>4:45</b>	<b>4:53</b>	07
68	<b>5:32</b>	<b>5:37</b>	<b>5:45</b>	<b>5:53</b>	07
68	<b>6:32</b>	<b>6:37</b>	<b>6:45</b>	<b>6:53</b>	07
68	<b>7:32</b>	<b>7:37</b>	<b>7:45</b>	<b>7:53</b>	07
68	<b>8:32</b>	<b>8:37</b>	<b>8:45</b>	<b>8:53</b>	07
68	<b>9:32</b>	<b>9:37</b>	<b>9:45</b>	<b>9:53</b>	07
68	<b>10:24</b>	<b>10:29</b>	<b>10:37</b>	<b>10:45</b>	-

Trip is NOT operated on holidays.

# ROUTE 63

# ROUTE 67 MAP



# ROUTE 67

## Weekday West Towne Mall Loop

From Route	West Transfer Point	West Towne Mall	West Transfer Point	To Route
-	-	5:47#	5:56	67
67	6:00	6:15	6:25	06
06	6:30	6:45	6:55	06
06	7:00	7:15	7:25	06
06	7:30	7:45	7:55	06
06	8:00	8:15	8:25	06
06	8:30	8:45	8:55	06
06	9:00	9:15	9:25	06
06	9:30	9:45	9:55	06
06	10:00	10:15	10:25	06
06	10:30	10:45	10:55	06
06	11:00	11:15	11:25	06
06	11:30	11:45	11:55	06
06	12:00	12:15	12:25	06
06	12:30	12:45	12:55	06
06	1:00	1:15	1:25	-
06	1:30	1:45	1:55	06
06	2:00	2:15	2:25	06
06	2:30	2:45	2:55	06
-	3:00	3:15	3:25	06
06	3:30	3:45	3:55	06
06	4:00	4:15	4:25	06
06	4:30	4:45	4:55	06
06	5:00	5:15	5:25	06
06	5:30	5:45	5:55	06
06	6:00	6:15	6:25	06
06	6:30	6:45	6:55	06
06	7:00	7:15	7:25	06
06	7:30	7:45	7:55	06
06	8:00	8:15	8:25	06
06	8:30	8:45	8:55	06
06	9:00	9:15	9:25	06
06	9:30	9:45	9:55	06
51	10:00	10:15	10:25	06
06	10:30	10:45	10:55	06

# Bus travels via northbound Gammon. Trip starts at stop on Gammon, north of Odana at 5:47. Trip does not serve West Towne Mall bus stop.

# ROUTE 67

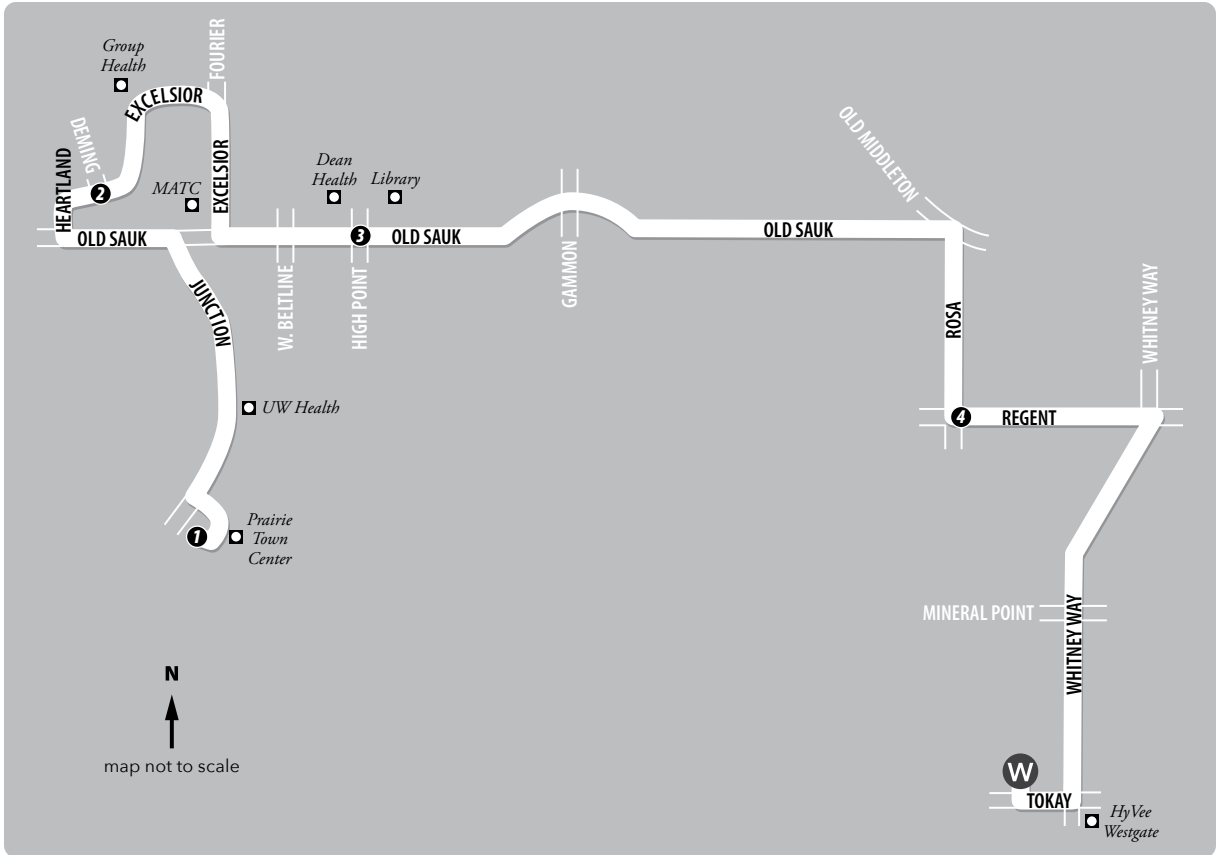
## Weekend / Holiday – West Towne Mall Loop

From Route	West Transfer Point	West Towne Mall	West Transfer Point	To Route
-	6:30	6:45	6:55	67
67	7:00	7:15	7:25	06
06	7:30	7:45	7:55	06
06	8:00	8:15	8:25	06
06	8:30	8:45	8:55	06
06	9:00	9:15	9:25	06
06	9:30	9:45	9:55	06
06	10:00	10:15	10:25	06
06	10:30	10:45	10:55	06
06	11:00	11:15	11:25	06
06	11:30	11:45	11:55	06
06	12:00	12:15	12:25	06
06	12:30	12:45	12:55	06
06	1:00	1:15	1:25	-
06	1:30	1:45	1:55	06
06	2:00	2:15	2:25	06
06	2:30	2:45	2:55	06
06	3:00	3:15	3:25	06
06	3:30	3:45	3:55	06
06	4:00	4:15	4:25	06
06	4:30	4:45	4:55	06
06	5:00	5:15	5:25	06
06	5:30	5:45	5:55	06
06	6:00	6:15	6:25	06
06	6:30	6:45	6:55	06
06	7:00	7:15	7:25	06
06	7:30	7:45	7:55	06
06	8:00	8:15	8:25	06
06	8:30	8:45	8:55	06
06	9:00	9:15	9:25	06
06	9:30	9:45	9:55	06
06	10:00	10:15	10:25	63
06	10:30	10:45	10:55	06

Trip is NOT operated on holidays.

# ROUTE 68

## ROUTE 68 MAP



### ROUTE 68

Weekend / Holiday

Prairie Town Center // WTP

From Route	Prairie Town Center	Excelsior & Deming	Old Sauk & High Point	Regent & Rosa	West Transfer Point	To Route
→	①	②	③	④	W	→
-	7:00	7:04	7:09	7:17	7:23	07
63	8:00	8:04	8:09	8:17	8:23	07
63	9:00	9:04	9:09	9:17	9:23	07
63	10:00	10:04	10:09	10:17	10:23	07
63	11:00	11:04	11:09	11:17	11:23	07
63	12:00	12:04	12:09	12:17	12:23	07
63	1:00	1:04	1:09	1:17	1:23	07
63	2:00	2:04	2:09	2:17	2:23	07
63	3:00	3:04	3:09	3:17	3:23	07
63	4:00	4:04	4:09	4:17	4:23	07
63	5:00	5:04	5:09	5:17	5:23	07
63	6:00	6:04	6:09	6:17	6:23	07
63	7:00	7:04	7:09	7:17	7:23	07
63	8:00	8:04	8:09	8:17	8:23	07
63	9:00	9:04	9:09	9:17	9:23	07
63	10:00	10:04	10:09	10:17	10:23	07

### ROUTE 68

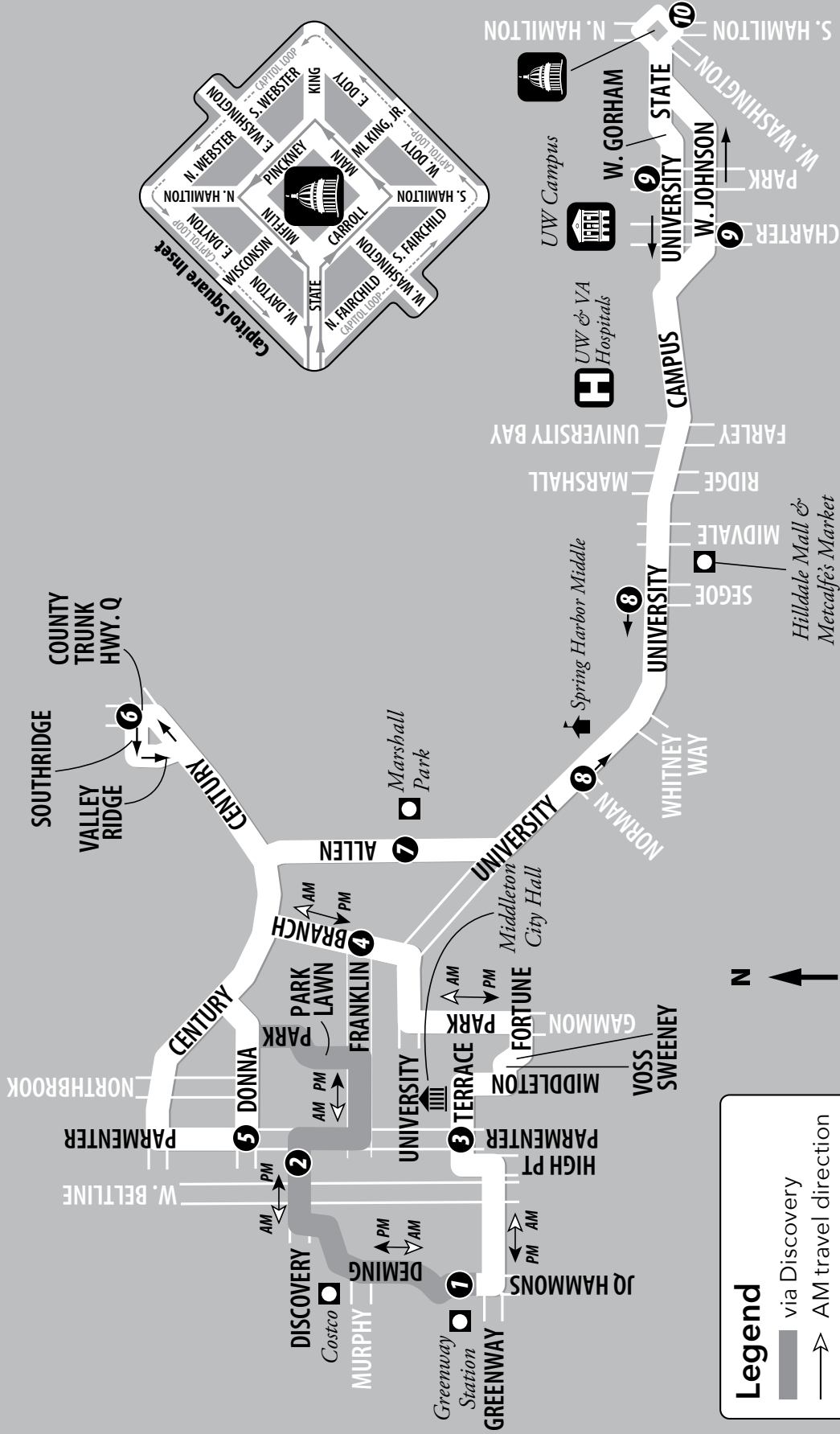
Weekend / Holiday

WTP // Prairie Town Center

From Route	West Transfer Point	Rosa & Regent	Old Sauk & High Point	Heartland & Deming	Prairie Town Center	To Route
→	W	④	③	②	①	→
07	7:01	7:06	7:15	7:19	7:23	63
07	8:01	8:06	8:15	8:19	8:23	63
07	9:01	9:06	9:15	9:19	9:23	63
07	10:01	10:06	10:15	10:19	10:23	63
07	11:01	11:06	11:15	11:19	11:23	63
07	12:01	12:06	12:15	12:19	12:23	63
07	1:01	1:06	1:15	1:19	1:23	63
07	2:01	2:06	2:15	2:19	2:23	63
-	3:01	3:06	3:15	3:19	3:23	63
07	4:01	4:06	4:15	4:19	4:23	63
07	5:01	5:06	5:15	5:19	5:23	63
07	6:01	6:06	6:15	6:19	6:23	63
07	7:01	7:06	7:15	7:19	7:23	63
07	8:01	8:06	8:15	8:19	8:23	63
07	9:01	9:06	9:15	9:19	9:23	63
07	10:01	10:06	10:15	10:19	10:23	63

Trip is NOT operated on holidays.

# ROUTE 70 MAP



# ROUTE 70

## ROUTE 70

Weekday

Middleton // Capitol Square

From Route	JQ Hammons & Greenway	Discovery & Parmenter	Terrace & Parmenter	Branch & Franklin	Parmenter & Donna	Southridge & Hwy Q	Allen & Marshall	University & Norman	Johnson & Charter	Main & Carroll	To Route
→	①	②	③	④	⑤	⑥	⑦	⑧	⑨	⑩	→
-	-	-	5:37	5:44	5:48	5:59	6:05	6:09	6:18	6:27	70
-	6:31	-	6:34	6:41	6:46	6:57	7:03	7:07	7:17	7:27	70
70	7:28	-	7:31	7:38	7:43	7:54	8:00	8:04	8:14	8:24	70
70	8:28	-	8:31	8:38	8:43	8:54	9:00	9:04	9:14	9:24	70
70	9:28	-	9:31	9:38	9:43	9:54	10:00	10:04	10:14	10:24	70
70	10:28	-	10:31	10:38	10:43	10:54	11:00	11:04	11:14	11:24	70
70	11:28	-	11:31	11:38	11:43	11:54	<b>12:00</b>	<b>12:04</b>	<b>12:14</b>	<b>12:24</b>	70
70	<b>12:31</b>	<b>12:35</b>	-	-	<b>12:41</b>	<b>12:52</b>	<b>12:58</b>	<b>1:02</b>	<b>1:12</b>	<b>1:22</b>	70
70	<b>1:31</b>	<b>1:35</b>	-	-	<b>1:41</b>	<b>1:52</b>	<b>1:58</b>	<b>2:02</b>	<b>2:12</b>	<b>2:22</b>	-
70	<b>2:31</b>	<b>2:35</b>	-	-	<b>2:41</b>	<b>2:52</b>	<b>2:58</b>	<b>3:02</b>	<b>3:12</b>	<b>3:22</b>	-
70	<b>3:31</b>	<b>3:35</b>	-	-	<b>3:41</b>	<b>3:52</b>	<b>3:58</b>	<b>4:02</b>	<b>4:12</b>	<b>4:22</b>	70
70	<b>4:31</b>	<b>4:35</b>	-	-	<b>4:41</b>	<b>4:52</b>	<b>4:58</b>	<b>5:02</b>	<b>5:12</b>	<b>5:22</b>	70
70	<b>5:31</b>	<b>5:35</b>	-	-	<b>5:41</b>	<b>5:52</b>	<b>5:58</b>	<b>6:02</b>	<b>6:12</b>	<b>6:22</b>	70
70	<b>6:31</b>	<b>6:35</b>	-	-	<b>6:41</b>	<b>6:52</b>	<b>6:58</b>	<b>7:02</b>	<b>7:12</b>	<b>7:22</b>	70
70	<b>7:31</b>	<b>7:35</b>	-	-	<b>7:41</b>	<b>7:52</b>	<b>7:58</b>	<b>8:02</b>	<b>8:12</b>	<b>8:22</b>	70
70	<b>8:31</b>	<b>8:35</b>	-	-	<b>8:41</b>	<b>8:52</b>	<b>8:58</b>	<b>9:02</b>	<b>9:12</b>	<b>9:22</b>	70
70	<b>9:31</b>	<b>9:35</b>	-	-	<b>9:41</b>	<b>9:52</b>	<b>9:58</b>	<b>10:02</b>	<b>10:12</b>	<b>10:22</b>	70
70	<b>10:25</b>	<b>10:29</b>	-	-	<b>10:34</b>	<b>10:45</b>	<b>10:50</b>	<b>10:53</b>	<b>11:02</b>	<b>11:12</b>	-

## ROUTE 70

Weekday

Capitol Square // Middleton

From Route	Main & Carroll	University & Park	University & Segoe	Allen at Marshall Park	Southridge & Hwy Q	Donna & Parmenter	Branch & Franklin	Terrace & Parmenter	Discovery & Parmenter	JQ Hammons & Greenway	To Route
→	⑩	⑨	⑧	⑦	⑥	⑤	④	③	②	①	→
70	6:33	6:44	6:53	6:58	7:03	7:11	-	-	7:15	7:20	70
70	7:33	7:44	7:53	7:58	8:03	8:11	-	-	8:15	8:20	70
70	8:33	8:44	8:53	8:58	9:03	9:11	-	-	9:15	9:20	70
70	9:33	9:44	9:53	9:58	10:03	10:11	-	-	10:15	10:20	70
70	10:33	10:44	10:53	10:58	11:03	11:11	-	-	11:15	11:20	70
70	11:30	11:41	11:50	11:56	<b>12:01</b>	<b>12:09</b>	<b>12:13</b>	<b>12:19</b>	-	<b>12:23</b>	70
70	<b>12:30</b>	<b>12:41</b>	<b>12:50</b>	<b>12:56</b>	<b>1:01</b>	<b>1:09</b>	<b>1:13</b>	<b>1:19</b>	-	<b>1:23</b>	70
70	<b>1:30</b>	<b>1:41</b>	<b>1:50</b>	<b>1:56</b>	<b>2:01</b>	<b>2:09</b>	<b>2:13</b>	<b>2:19</b>	-	<b>2:23</b>	70
-	<b>2:30</b>	<b>2:41</b>	<b>2:50</b>	<b>2:56</b>	<b>3:01</b>	<b>3:09</b>	<b>3:13</b>	<b>3:19</b>	-	<b>3:23</b>	70
-	<b>3:30</b>	<b>3:41</b>	<b>3:50</b>	<b>3:56</b>	<b>4:01</b>	<b>4:09</b>	<b>4:13</b>	<b>4:19</b>	-	<b>4:23</b>	70
70	<b>4:30</b>	<b>4:41</b>	<b>4:50</b>	<b>4:56</b>	<b>5:01</b>	<b>5:09</b>	<b>5:13</b>	<b>5:19</b>	-	<b>5:23</b>	70
70	<b>5:30</b>	<b>5:41</b>	<b>5:50</b>	<b>5:56</b>	<b>6:01</b>	<b>6:09</b>	<b>6:13</b>	<b>6:19</b>	-	<b>6:23</b>	70
70	<b>6:32</b>	<b>6:41</b>	<b>6:50</b>	<b>6:56</b>	<b>7:01</b>	<b>7:09</b>	<b>7:13</b>	<b>7:19</b>	-	<b>7:23</b>	70
70	<b>7:32</b>	<b>7:41</b>	<b>7:50</b>	<b>7:56</b>	<b>8:01</b>	<b>8:09</b>	<b>8:13</b>	<b>8:19</b>	-	<b>8:23</b>	70
70	<b>8:32</b>	<b>8:41</b>	<b>8:50</b>	<b>8:56</b>	<b>9:01</b>	<b>9:09</b>	<b>9:13</b>	<b>9:19</b>	-	<b>9:23</b>	70
70	<b>9:32</b>	<b>9:41</b>	<b>9:50</b>	<b>9:56</b>	<b>10:01</b>	<b>10:09</b>	<b>10:13</b>	<b>10:19</b>	-	<b>10:23</b>	70
70	<b>10:25</b>	<b>10:34</b>	<b>10:42</b>	<b>10:47</b>	<b>10:52</b>	<b>11:02</b>	<b>11:06</b>	<b>11:13</b>	-	<b>11:17</b>	-





# ROUTE 72

## ROUTE 72

Weekday

Middleton // Capitol Square

From Route	JQ Hammons & Greenway	Pleasant View & Fairway	Discovery & Parmenter	Northbrook & Century	Southridge & Hwy Q	Branch & Franklin	Allen at Marshall Park	University & Norman	Johnson & Charter	Main & Carroll	To Route
→	①	②	③	④	⑤	⑥	⑦	⑧	⑨	⑩	→
-	6:12	-	6:17	6:24	6:30	6:37	-	6:42	6:52	7:00	72
-	6:35	-	6:40	6:47	6:56	7:05	-	7:11	7:21	7:30	72
-	7:05	-	7:10	7:17	7:26	7:35	-	7:41	7:51	8:00	72
72	7:29	-	7:34	7:44	7:54	8:03	-	8:09	8:19	8:30	-
72	8:02	-	8:07	8:15	8:25	8:33	-	8:39	8:49	9:00	-
72	8:35	-	8:40	8:48	8:56	9:03	-	9:09	9:19	9:30	-
72	<b>3:59</b>	<b>4:05</b>	-	<b>4:13</b>	-	-	<b>4:21</b>	<b>4:25</b>	<b>4:37</b>	<b>4:47</b>	72
72	<b>4:29</b>	<b>4:35</b>	-	<b>4:43</b>	-	-	<b>4:51</b>	<b>4:55</b>	<b>5:07</b>	<b>5:17</b>	72
72	<b>4:59</b>	<b>5:05</b>	-	<b>5:13</b>	-	-	<b>5:21</b>	<b>5:25</b>	<b>5:37</b>	<b>5:47</b>	72
72	<b>5:29</b>	<b>5:35</b>	-	<b>5:43</b>	-	-	<b>5:51</b>	<b>5:55</b>	<b>6:07</b>	<b>6:17</b>	-

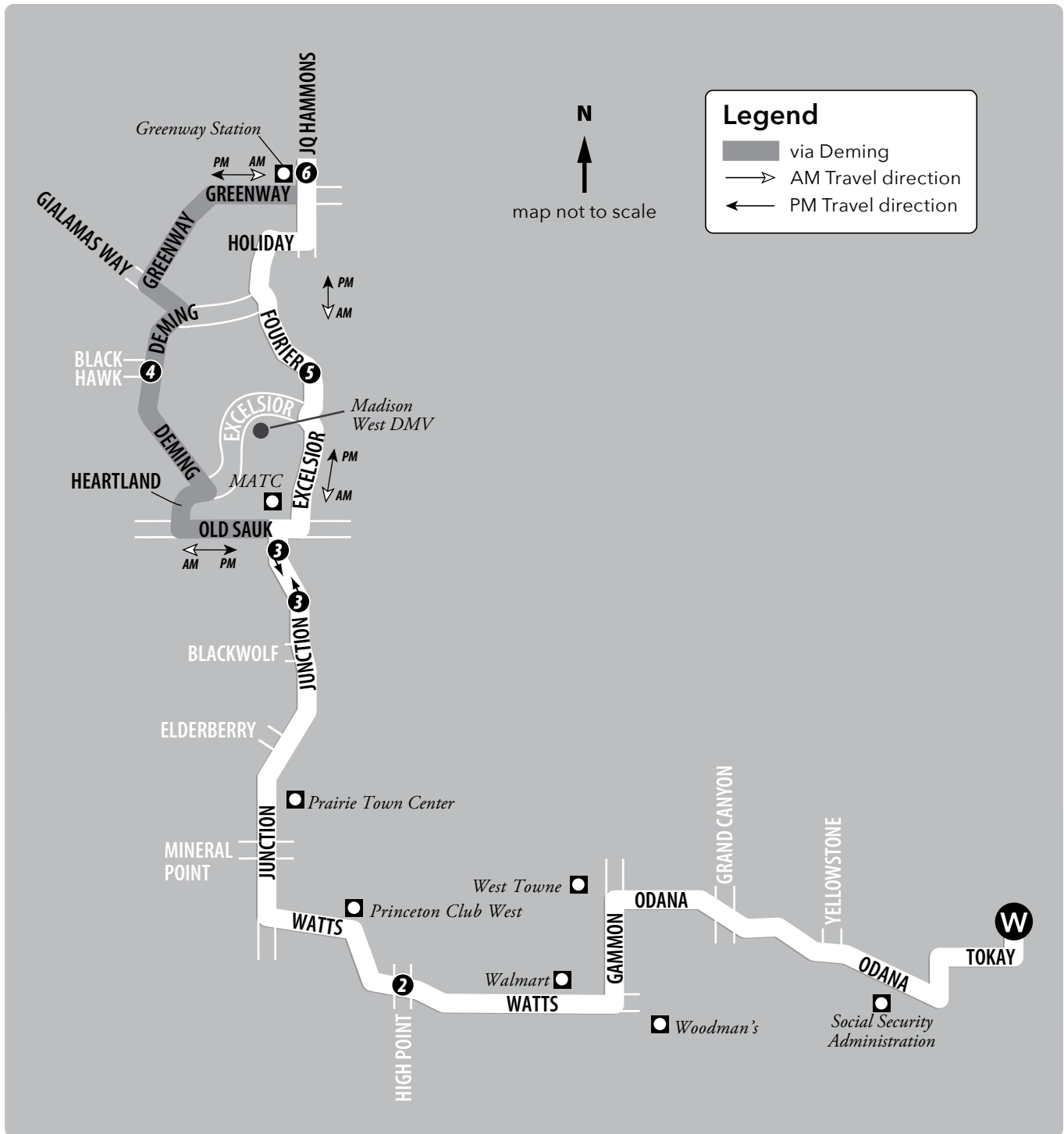
## ROUTE 72

Weekday

Capitol Square // Middleton

From Route	Main & Carroll	University & Park	University & Segoe	Allen at Marshall Park	Branch & Franklin	Southridge & Hwy Q	Northbrook & Century	Discovery & Parmenter	Pleasant View & Fairway	JQ Hammons & Greenway	To Route
→	⑩	⑨	⑧	⑦	⑥	⑤	④	③	②	①	→
-	6:40	6:46	6:55	6:59	-	-	7:05	-	7:13	7:25	72
72	7:03	7:12	7:21	7:26	-	-	7:33	-	7:42	7:54	72
72	7:33	7:42	7:51	7:56	-	-	8:03	-	8:12	8:24	72
72	8:03	8:12	8:21	8:26	-	-	8:33	-	8:42	8:54	-
-	<b>2:50</b>	<b>3:00</b>	<b>3:10</b>	-	<b>3:19</b>	<b>3:26</b>	<b>3:33</b>	<b>3:42</b>	-	<b>3:46</b>	72
-	<b>3:20</b>	<b>3:30</b>	<b>3:40</b>	-	<b>3:49</b>	<b>3:56</b>	<b>4:04</b>	<b>4:13</b>	-	<b>4:17</b>	72
-	<b>3:50</b>	<b>4:00</b>	<b>4:11</b>	-	<b>4:21</b>	<b>4:28</b>	<b>4:36</b>	<b>4:45</b>	-	<b>4:49</b>	72
-	<b>4:20</b>	<b>4:31</b>	<b>4:42</b>	-	<b>4:51</b>	<b>4:58</b>	<b>5:07</b>	<b>5:16</b>	-	<b>5:20</b>	72
72	<b>4:51</b>	<b>5:03</b>	<b>5:14</b>	-	<b>5:23</b>	<b>5:30</b>	<b>5:37</b>	<b>5:46</b>	-	<b>5:50</b>	-
72	<b>5:21</b>	<b>5:32</b>	<b>5:43</b>	-	<b>5:52</b>	<b>5:59</b>	<b>6:06</b>	<b>6:15</b>	-	<b>6:19</b>	-
72	<b>5:51</b>	<b>6:01</b>	<b>6:12</b>	-	<b>6:20</b>	<b>6:27</b>	<b>6:34</b>	<b>6:42</b>	-	<b>6:46</b>	-

# ROUTE 73 MAP



# ROUTE 73

## ROUTE 73

Weekday

West Transfer Point // Middleton

From Route	West Transfer Point	Watts & High Point	Junction & City Center West	Deming & Blackhawk	JQ Hammons & Fourier	JQ Hammons & Greenway	To Route
	<b>W</b>	<b>2</b>	<b>3</b>	<b>4</b>	<b>5</b>	<b>6</b>	
07	6:00	6:10	6:16	6:19	-	6:23	73
07	7:00	7:10	7:16	7:19	-	7:23	73
07	8:00	8:10	8:16	8:19	-	8:23	73
07	9:00	9:10	9:16	9:19	-	9:23	73
07	10:00	10:10	10:16	10:19	-	10:23	73
07	11:00	11:10	11:16	11:19	-	11:23	73
07	<b>12:00</b>	<b>12:10</b>	<b>12:16</b>	-	<b>12:19</b>	<b>12:22</b>	73
07	1:00	1:10	1:16	-	1:19	1:22	73
07	2:00	2:10	2:16	-	2:19	2:22	73
07	3:00	3:10	3:16	-	3:19	3:22	73
07	4:00	4:10	4:16	-	4:19	4:22	73
07	5:00	5:10	5:16	-	5:19	5:22	73
07	6:00	6:10	6:16	-	6:19	6:22	73
07	7:00	7:10	7:16	-	7:19	7:22	73
07	8:00	8:10	8:16	-	8:19	8:22	73
07	9:00	9:10	9:16	-	9:19	9:22	73
07	10:00	10:10	10:16	-	10:19	10:22	73
73	11:00	11:10	11:16	-	-	-	-

## ROUTE 73

Weekday

Middleton // West Transfer Point

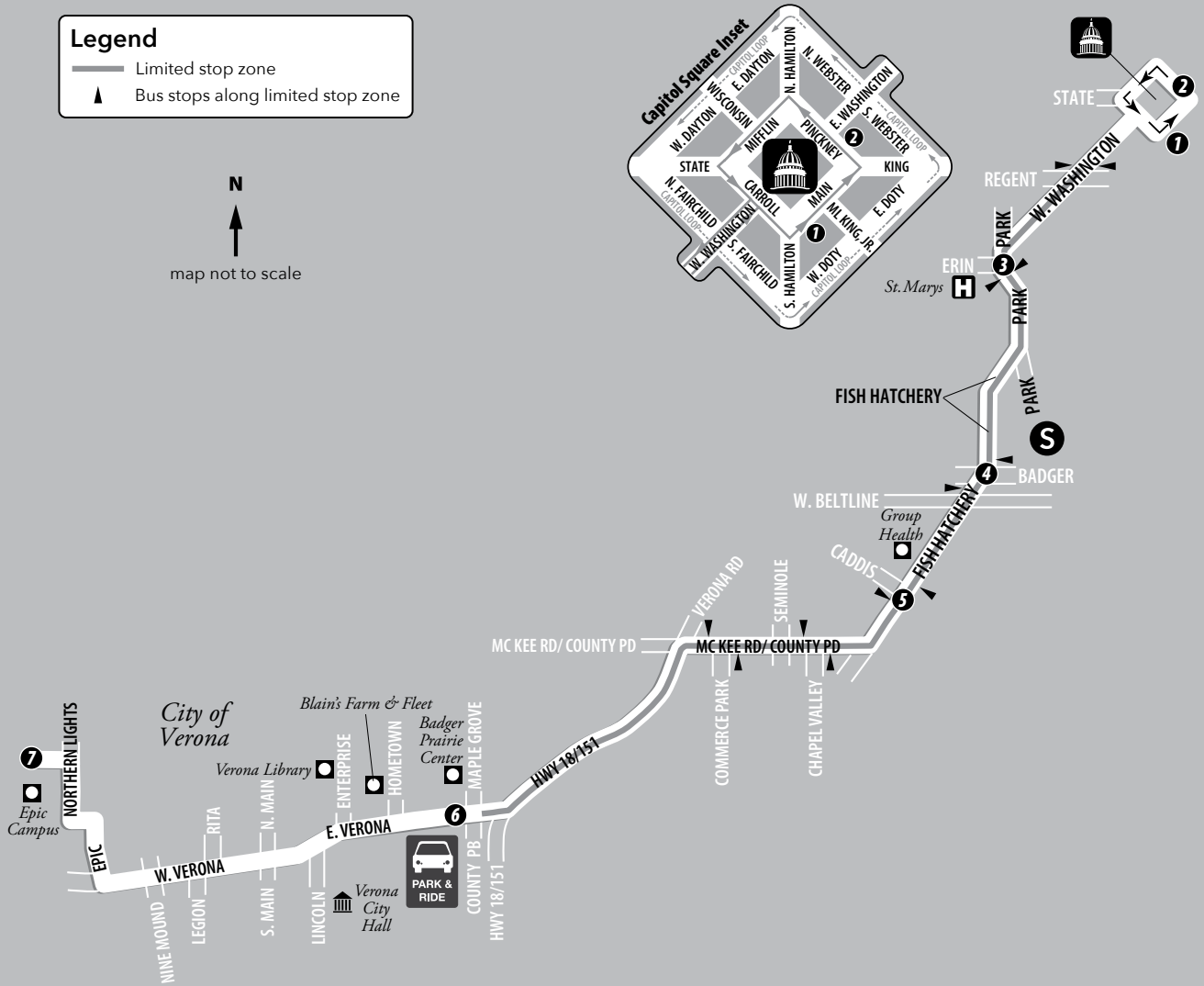
From Route	JQ Hammons & Greenway	JQ Hammons & Fourier	Deming & Blackhawk	Junction & Old Sauk	Watts & High Point	West Transfer Point	To Route
	<b>6</b>	<b>5</b>	<b>4</b>	<b>3</b>	<b>2</b>	<b>W</b>	
-	-	-	-	5:36	5:42	5:52	07
73	6:29	6:32	-	6:36	6:42	6:52	07
73	7:29	7:32	-	7:36	7:42	7:52	07
73	8:29	8:32	-	8:36	8:42	8:52	07
73	9:29	9:32	-	9:36	9:42	9:52	07
73	10:29	10:32	-	10:36	10:42	10:52	07
73	11:29	11:32	-	11:36	11:42	11:52	07
73	<b>12:28</b>	-	<b>12:32</b>	<b>12:36</b>	<b>12:42</b>	<b>12:52</b>	07
73	1:28	-	1:32	1:36	1:42	1:52	07
73	2:28	-	2:32	2:36	2:42	2:52	07
73	3:28	-	3:32	3:36	3:42	3:52	07
73	4:28	-	4:32	4:36	4:42	4:52	07
73	5:28	-	5:32	5:36	5:42	5:52	07
73	6:28	-	6:32	6:36	6:42	6:52	07
73	7:28	-	7:32	7:36	7:42	7:52	07
73	8:28	-	8:32	8:36	8:42	8:52	07
73	9:28	-	9:32	9:36	9:42	9:52	07
73	10:28	-	10:32	10:36	10:42	10:52	73

# ROUTE 75 MAP

## Legend

- Limited stop zone
- ▲ Bus stops along limited stop zone

N  
↑  
map not to scale



# ROUTE 75

## ROUTE 75

Weekday

Capitol Square // Verona // Epic Campus

From Route	Main & Carroll	Pinckney & Main	Park & Erin	Fish Hatch & Badger	Fish Hatch & Caddis Bend	Verona Rd. & Maple Grove	Epic Campus	To Route
→	①	②	③	④	⑤	⑥	⑦	→
-	-	6:10	6:19	6:23	6:27	6:37	6:46	55
-	-	6:40	6:49	6:53	6:57	7:07	7:16	55
75	7:35	7:36/7:40*	7:50	7:54	7:58	8:10	8:19	55
2	-	7:55	8:04	8:08	8:12	8:24	8:33	55
71	-	8:25	8:34	8:38	8:42	8:54	9:03	-
-	4:15	4:16	4:25	4:30	4:35	4:48	5:01	55
-	4:30	4:31	4:40	4:45	4:50	5:03	5:16	55
75	5:42	5:43	5:51	5:55	6:00	6:12	6:21	55

\*Bus arrives/departs

## ROUTE 75

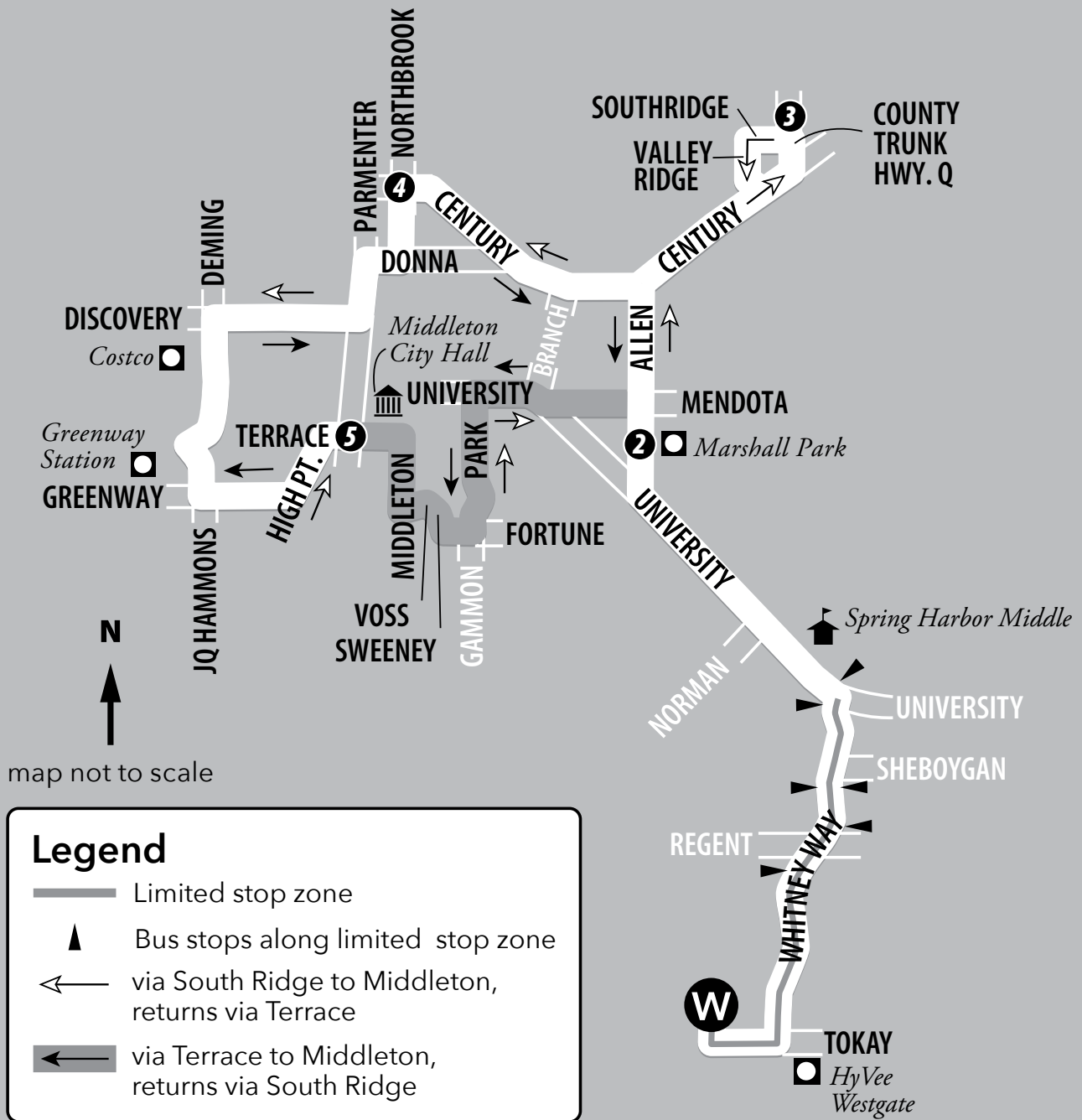
Weekday

Epic Campus // Verona // Capitol Square

From Route	Epic Campus	Verona Rd. & Old Hwy PB	Fish Hatch & Caddis Bend	Fish Hatch & Badger	Park & Erin	Main & Carroll	Pinckney & Main	To Route
→	⑦	⑥	⑤	④	③	①	②	→
55	7:00	7:08	7:18	7:22	7:27	7:35	7:36	75
55	8:00	8:08	8:18	8:23	8:28	8:37	8:38	-
55	8:30	8:38	8:48	8:53	8:58	9:07	9:08	-
-	5:00	5:08	5:18	5:22	5:27	5:36/5:42*	5:43	75
55	5:05	5:13	5:23	5:27	5:32	5:41	5:42	-
55	5:35	5:43	5:52	5:57	6:02	6:11	6:12	19
55	6:20	6:28	6:37	6:41	6:45	6:54	6:55	-
55	6:35	6:43	6:52	6:56	7:00	7:09	7:10	-

\*Bus arrives/departs

# ROUTE 78 MAP



# ROUTE 78

Saturday Only

Middleton // West Transfer Point

From Route	Terrace & Parmenter	Northbrook & Century	Southridge & Cnty Hwy Q	Allen at Marshall Park	West Transfer Point	To Route
	5	4	3	2	<b>W</b>	
-	6:16	6:27	6:34	6:40	6:50	08
78	7:31	-	-	7:40	7:50	78
78	8:16	8:27	8:34	8:40	8:50	78
78	9:31	-	-	9:40	9:50	78
78	10:16	10:27	10:34	10:40	10:50	78
78	11:31	-	-	11:40	11:50	78
78	<b>12:16</b>	<b>12:27</b>	<b>12:34</b>	<b>12:40</b>	<b>12:50</b>	78
78	1:31	-	-	1:40	1:50	-
78	2:16	2:27	2:34	2:40	2:50	78
78	3:31	-	-	3:40	3:50	78
78	4:16	4:27	4:34	4:40	4:50	78
78	5:31	-	-	5:40	5:50	78
78	6:16	6:27	6:34	6:40	6:50	78
78	7:31	-	-	7:40	7:50	78
78	8:16	8:27	8:34	8:40	8:50	78
78	9:31	-	-	9:40	9:50	78
78	10:16	10:27	10:34	10:40	10:50	-

# ROUTE 78

Saturday Only

West Transfer Point // Middleton

From Route	West Transfer Point	Allen at Marshall Park	Southridge & Cnty Hwy Q	Northbrook & Century	Terrace & Parmenter	To Route
	<b>W</b>	2	3	4	5	
-	7:00	7:09	7:14	7:20	7:31	78
78	8:00	8:09	-	-	8:16	78
78	9:00	9:09	9:14	9:20	9:31	78
78	10:00	10:09	-	-	10:16	78
78	11:00	11:09	11:14	11:20	11:31	78
78	<b>12:00</b>	<b>12:09</b>	-	-	<b>12:16</b>	78
78	1:00	1:09	1:14	1:20	1:31	78
-	2:00	2:09	-	-	2:16	78
78	3:00	3:09	3:14	3:20	3:31	78
78	4:00	4:09	-	-	4:16	78
78	5:00	5:09	5:14	5:20	5:31	78
78	6:00	6:09	-	-	6:16	78
78	7:00	7:09	7:14	7:20	7:31	78
78	8:00	8:09	-	-	8:16	78
78	9:00	9:09	9:14	9:20	9:31	78
78	10:00	10:09	-	-	10:16	78